The facilities of television and radio

Am Station Call Letters	Mexican-Caribbean Radio Stations
Am Stations by Frequencies	National Radio and Television Networks, Rates B-12
Canadian Am Call Letters	Newspaper and Magazine Ownership of Stations B-37
Canadian Am Stations by Frequencies	Radio Station Directory
Canadian Radio Station Directory	Regional Radio Networks
Canadian Television Station Call Letters	Station Representatives
Canadian Television Station Directory	Television Station Directory
Channels of U. S. Tv Stations	Television Station Call Letters
Campus-Limited Radio Stations	Television Station Sales
Experimental Television Stations	Television Network Interconnection Map F-82
Fm Station Call Letters (Commercial)B-73	Uhf Television Translator Stations
Fm Station Call Letters (Educational)B-60	World Wide Distribution of Radio ReceiversB-93
Group Ownership of Broadcast Stations	U.S. Stations Beaming Overseas

DIRECTORY OF TELEVISION STATIONS IN THE U.S.

Note: Listed in this directory are (1) all cities to which television allocations have been made by the Federal Communications Commission and (2) all tv stations granted.

(1) With each city are shown the county in which it is situated and the television channels allocated to that city by the FCC. A plus or minus sign after a channel indicates that a station occupying the channel must operate with its carrier frequencies offset 10 kilocycles above or

below, respectively, the normal carrier frequencies.
(2) Information for each station listed below has been corrected to Aug 1, 1960. Where applicable, the follow-

ing data is shown: call letters, date station began (or intends to begin) operation, channel number, transmission facilities, address, telephone, teletype number, name of licensee, composition of ownership, network affiliation, sales representative, executives and Washington attorney. Color facilities of stations having them are also shown. Special note is also made of those stations now having a video tape recorder in operation. Uhf translator stations, authorized by the FCC to repeat the programs of commercial stations, are also listed under the station whose programs they repeat. Non-commercial channels are shown with asterisks ().

ALABAMA

*Non-commercial educational

ANDALUSIA, Covington County ch. *2-, *29)

*WAIQ (Aug 8, 1956) ch *£, power—100kw visual, 60 3kw aural, antenna height—690 feet above average terrain, 571 feet above ground. Address Dozier, Ala Licensee' State of Alabama, Alabama Educational Television Commission Protective Life Bldg, Birmingham 3, Ala Ownership State of Alabama
Network Alabama Educational Television network

Executives Commission President Bay Silver

Executives Commission President, Rex Sikes

Executives Commission President, Rex Sikes (appointed by the Governor), Raymond Hurlburt, gen mgr. Lou Peneguy, director, coordination and information, Al Renfro, chief engr for network

Studios Auburn Ala Alabama Polytechnic Institute Ed Wegener studio dir George Murphy, studio chief cngr Binmingham, Ala Birmingham Area Educational TV Assn, 720 S 20th St Dr L Flazer Banks studio dir University Ala U of Alabama, Graydon Ausmus, studio dii

ANNISTON, Calhoun County (ch. 70+)

AUBURN, Lee County (ch. *50)

BESSEMER, Jefferson County (ch. 54)

BIRMINGHAM, Jefferson County (ch. 6-, *10-, 13-, 42+, *48)

WAPI-TV (May 1949) ch 13; power—316kw visual 158 kw aural; antenna height—1,130 teet above average terrain, 822 feet above ground)

Address P O Box 2553 Phone Fairfax 3-6141

3-6141
Licensec Newhouse Broadcasting Coip (acquired station 1955)
Oknership See Newhouse stations in 'Group Ownership' Also see "Newspaper Ownership' Network NBC-TV (primary), ABC-TV (sec-

Network NBC-TV (primary), ABC-TV (secondary).

Rep Harrington, Righter & Parsons.

Highest hour rate \$900
Color facilities network, local slides
Executives Charles F. Grisham, pres & gen
mgr. Albert J Gillen, vp & director of
sales; Thomas M Percer, sales mgr, Johnny
Johnson, program dir & film buyer, James
Chenoweth, promotion mgr, Clancy Lake, news
dir: J. V. Sanderson, chief engr
Washington atty. Fly, Shuebruk, Blume &
Gaguine.

Gaguine. Radio affiliate. WAPI-AM-FM

*WBIQ (Dec 24, 1954) ch. *10, power—42 5kw visual antenna height—1,050 feet above average terrain, 795 2 feet above ground Address Red Mountain, Birmingham, Ala Licensee: State of Alabama Educational Television Commission, Protective Life Bldg Birmingham 3 Ala Ownership State of Alabama.

Network Alabama Educational Television network

network Executives and studios (see WAIQ Anda-

wBMG (not on air, granted Nov. 29, 1956; target date unknown) ch 42, power—16 6kw visual, antenna height—770 ft above average terrain, 589 feet above ground Permittee Birmingham Television Corp Ownership Owned jointly by H & E Balaban Corp, and Winston-Salem Broadcasting Co For other interests see listings under these names in "Group Ownership."

wbr. Try (July 1, 1949) ch 6, power—100kw visual, 50kw aural, antenna height—1,114 5 feet above average terrain, 795 2 feet above ground Address P O Box 6007 Phone Fairfax 2-4701 TWX BH-260
Licensee Taft Broadcasting Co (acquired station May 8 1957)
Ownership See Taft stations in "Group Ownership"

ownership 'see falt stations in Group Ownership''
Network CBS-TV (primary)
Rep Katz
Highest hour rate \$1,000
Color facilities network
Executives Hulbert Taft, Jr. pres. Robert
T Schlinkert gen mgr. Oliver V Navlor, gen
sales mgr. Keith E Barze, prog dir & film
buyer, Richard S Stephen, local sales mgr
Elic N Harris Jr. prom mgr. James Atkins,
news dir Bill Randa, sales service mgr, Hardy
D Carl, chief engr
Washington Atty Koteen & Burt
Radio affiliate WBRC-AM-FM

BREWTON, Escambia County (ch. 23+)

CLANTON, Chilton County (ch. 77)

CULLMAN, Cullman County (ch. 60+)

DECATUR, Morgan County (ch. 23-)

WMSL-TV (July 4, 1954) ch 23, power—117 kw visual, antenna height—350 feet above average terrain, 383 feet above ground Address P. O Box 72. Phone Elgin 3-0361 TWX 8510
Licensee Tennessee Valley Radio & Television Corp (original owner)
Ownership Flank Whisenant, 55 89%; James E King, 4.45%. Bryan McAfee, 2.23%; and others

Network NBC-TV (primary), ABC-TV (secondary), CES-TV (secondary)
Highest hour rate \$150
Executives Frank Whisenant, pres & gen
mgr. Alice Whisenant, prog dir & sec-treas;
Mait Hargrove, film buyer, Jerry Griggs news
dir, Kenneth Casey, chief engr.
Washington atty Harry Daly
Radio affinate WMSL

DEMOPOLIS, Marengo County (ch. *18)

DOTHAN, Houston County (ch. 4, *19-)

WTVY (Feb 12, 1955) ch 4, power—100kw visual antenna height—740 feet above average teriain, 701 feet above ground Address Cottonwood Road Phone: 5-2810. TWX 6018.

Licensee WTVY Inc. (original owner).
Ownership Charles Woods, 517%; F E. Busby 619%; J T. Thrower and wife, 10.78%; Dr Paul Flowers, 1476%.
Network: CBS-TV (primary), ABC-TV (secondary).

Ondary).

Highest hour rate \$200

Color facilities network

Executives F. E Busby, vp & gen mgr, Art

ENTERPRISE, Coffee County (ch. 40+)

EUFAULA, Barbour County (ch. 44)

FLORENCE, Lauderdale County (ch. 15, *21+)

FLORENCE, Lauderdale County (ch. 15, *21+)

WOWL-TY (Oct 27, 1957) ch 15, power—
20 9 kw visual, 11 7 kw aural, antenna height—
400 feet above average terrain, 358 feet above ground
Address Box 600 Phone Atwater 2-7711

TWX 8523
Licensee Television Muscle Shoals Inc (original owner)
Ownership' Richard B Biddle, 25%; Radio Muscle Shoals Inc. (WOWL Florence, Ala.), 25% O B Miley, 12 5%, James B Gambrill, 12 5%, C ' Green, 25% Mr Biddle owns 53% of WOWL Radio Muscle Shoals also owns 88% of KBLO Hot Springs, Ark
Network NBC-TV (primary), ABC-TV (secondary, CBS-TV (secondary), Rep Gill-Perna
Highest hour rate \$200
Executives Richard B Biddle, pres, Jack Worley, station mgr, Oscar Peden comi mgr, Jim Evans, prog dir, Ann Davis, film dir, Gwyn Richardson, traffic & prom mgr, Nelle Bigbee, news dir, Larry Rohlings, chief engr
Radio arhilate WOWL

FORT PAYNE, De Kalb County (ch. 19)

1960 BROADCASTING YEARBOOK . PAGE A-21

TV Stations CONTINUED

ALABAMA CONTINUED

GADSDEN, Etowah County (ch. 37-)

GREENVILLE, Butler County (ch. 49-)

GUNTERSVILLE, Marshall County (ch. 40-)

HUNTSVILLE, Madison County (ch. 31+)

WAFG-TV (Aug 1, 1959) ch 31, power---17.4 kw visual, 94 kw aural, antenna height----1,020 feet above average terrain, 166 feet above

kw visual, 94 kw aural, antenna height.—1,020 feet above average terrain, 166 feet above ground
Address 1000 Monte Sano Mountain Phone
Jefferson 9-1783 TWX 8570
Permittee. Rocket City Television Inc
Ownership: John S. Gregory, James R
Cleary, Wharton K Burgreen, each 1828%;
James A Beasley Jr, 1562%, Robert M Derby,
1039%, P T Gunn, 781%, John A. Higdon,
Lloyd W. Root Ji, Robeit N Yarbrough, each
1.95%; James T Sleeman, 156%
Network ABC-TV (primary)
Rep Weed Tv
Highest hour rate 175
Executives: James Clearv, pres, John A
Higdon, gen mgr, Sara Compton, prog dir, Robert Smith, film buyer, Bill Cornelius, news dir,
Vic Van Banski chief engr

JASPER, Walker County (ch. 17)

MOBILE, Mobile County (ch. 5+, 10+, *42, 48+)

WALA-TV (Jan. 14, 1953) ch. 10, power—316 kw visual, 190 kw aural; antenna height—620 feet above average terrain, 573 feet above

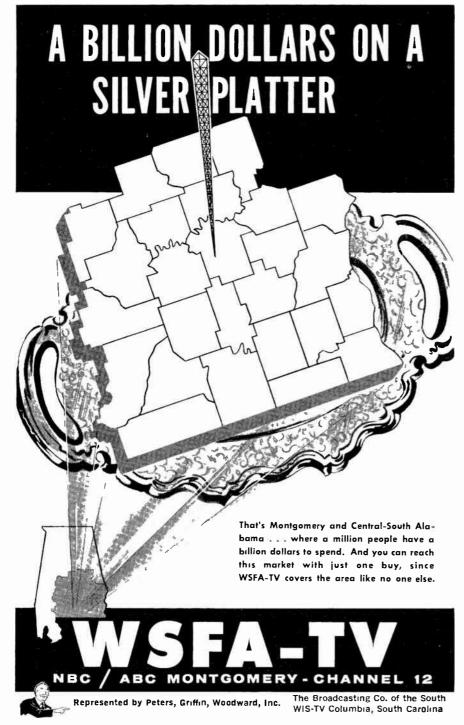
Address. 210 Government St. Phone. Hemlock 3-3754. TWX MO-185
Licensee: Pape Television Co. (original own-

Congresse: Pape Television Co. (original owners)
Ownership' William O. Pape, 99.56%.
Network NBC-TV (primary).
Rep Bolling, Clarke Brown Co
Color facilities network
Highest hour rate \$500
Executives W O Pape, pres, W. B. Pape,
exec v-p & gcn mgr; W. F Joseph, treas; John
E Dixon, natl sales mgr, Dick McMullen, prog
dir, Dick McCullogh, news dir, Chuck Thompson, publicity & mdse mgr, Raymond Hurley,
chief engr
Washington atty Dow, Lohnes & Albertson.
Radio affiliate. WALA

WEAR-TV (See Pensacola, Fla.).

WKRG-TV (Sept. 5, 1955): ch. 5; power—100kw visual, 50kw aural; antenna height----1050 feet above average terrain; 998 feet above

1050 feet above average ground.
Addless. P. O. Box 1184. Phone: Hemlock 2-5505. TWX MO 97
Licensee: WKRG-TV Inc. (acquired station April 4, 1958.)
Ownership Kenneth R Giddens, 50%; Mobile



Press Register Inc, 50%. Stockholders J. F. McGowin and N. F. McGowin of Mobile Press have 15% and 7.5% interest respectively in WGYV Greenville, Ala. Also see "Newspaper Ownershin"

Ownership."
Network: CBS-TV (primary), ABC-TV (sec-

buyer Radio affiliate. WKRG.

MONTGOMERY, Montgomery County (ch. 12, 20, *26+, 32)

WCOV-TV (April 23, 1953) ch 20 powci—200 kw visual, 100 kw aural, antenna height—440 feet above average terrain, 460 feet above groung

Address P 5-3561 TWX Address P O Box 2505. Phone Amherst 3561 TWX MG 6039
Licensee Capitol Broadcasting Co (original

owner)
Ownership Oscar P Covington and family,
85%, Hugh M. Smith, 15%
Network CBS-TV (primary), ABC-TV (sec-

ondary) Rep Venard, Rintoul & McConnell James S

ondary)
Rep Venard, Rintoul & McConnell James S
Ayers Co, (southeastern).
Color facilities network
Highest hour rate \$250
Executives Oscar P. Covington, pies Hugh
M Smith, exec v-p & gen mgr, Morris South,
local sales mgr Martha Hall, prog dir, John
Utley, operations mgr; Lee Allen Ford, news
dir: W D Weatheily, chief engr
Washington atty Smith & Pepper
Radio affiliate WCOV.
WSFA-TV (Dec. 25, 1954) ch 12, power—
316 kw visual, 158 kw aural; antenna height—
1,040 feet above average terrain, 823 feet above
ground
Mailing address P O Box 2566 Phone:
Amherst 5-1251 TWX MG 6033
Licensee Broadcasting Company of the
South (acquired station Oct 5, 1959)
Ownership: See Broadcasting Co of the
South Stations in "Group Ownership"
Network: NBC-TV (primary), ABC-TV (secondary
Rep Peters, Griffin, Woodward

Network: NBC-TV (primary), ABC-TV (secondary
Rep Peters, Griffin, Woodward
Color facilities network
Highest hour rate \$500
Executives Cartei C Hardwick Jr gen mgr
Bob Villar, coml mgr; Gene Jacobsen, prog dir
& film buyer; Charlotte Chilton, prom supy
Bill Henry, news dir; Frank Ridolphi, admin
asst Bob Hayward, chief engr
Washington atty Dow, Lohnes & Albertson

MUNFORD, Talladega County (ch. *7-, *24-)

*WCIQ (Jan 8, 1955) ch 7, power—316 kw visual, 191 kw aural antenna height—2 000 feet above average terrain, 578 feet above

ground
Address 807 Protective Life Bldg Zone 3
Phone Fairfax 2-4625
Litensee Alabama Educational Television
Commission (original owner)
Ownership State of Alabama
Evecutives and studios (See WAIQ Anda-

OPELIKA, Lee County (ch. *22-)

SELMA, Dallas County (ch. 8-, 58+)

wsia-TV (not on air; granted Feb 5, 1954)

th 8 power—251kw visual; antenna height—
360 ft above average terrain, 387 ft above ground

ground
Address P O Box 1447, Montgomery 2, Ala.
Permittee Selma Tv Inc
Ownership William J. Brennan and wife,
50%, and William E Benns Jr. and wife, 50%.
Mr Brennan also owns 90% of WAPE Jacksonville, Fla. William Benns owns 25% of
WVOK Birmingham, Ala. Licensee also owns
WBAM Montgomery Ala
Washington Atty Rhync & Rhyne

SHEFFIELD, Colbert County (ch. 47-)

SYLACAUGA, Talladega County (ch. 75)

TALLADEGA, Talladega County (ch. 64)

THOMASVILLE, Clarke County (ch. 27-)

TROY, Pike County (ch. 38-)

TUSCALOOSA, Tuscaloosa County (ch. *14, 45, 51-)

TUSKEGEE, Macon County (ch. 16-)

UNIVERSITY, Tuscaloosa County (ch. *74+)

HAMILTON-LANDIS & ASSOCIATES, Inc. NATIONWIDE MEDIA BROKERS WASHINGTON, D. C., CHICAGO, DALLAS, SAN FRANCISCO

RADIO & TELEVISION STATIONS IN THE EAST—NEAREST OFFICE IS— 1737 DESALES ST., N.W., WASHINGTON EXECUTIVE 3-3456

*Non-commercial educational

ANCHORAGE (ch. 2-, *7-, II, I3-)

RENI-TV (Oct 15, 1953) ch 2; power—
5 37kw visual, 2 69kw auial, antenna height—
70 feet above average terrain, 173 feet above ground

ground
Address P. O Box 1160 Phone: 5-2201
Licensee All-Alaska Broadcasters (acquired
station, April 1960)
Ownership See All-Alaska Broadcasters stations in Group Ownership'
Network ABC-TV NBC-TV
Executives Alvin O Bramstedt, gen mgr
Radio affiliate. KEN1

RTVA (Dec. 11, 1953) ch 11, power—3 02kw visual, 1 51kw aural, antenna height—130 feet above average terrain, 230 feet above ground Address P. O Box 2200 Phone Broadway 5-4321

Licensed Northern Television Inc (original

Owner owner Ship Sec Northein Television Stations in Group Ownership'
Network CBS-TV.
Rep Weed; Alaska Radio-Tv Sales (Seattle)
Highest hour rate \$150
Executives A G Hiebert pies & gen mgr.
Paul G West prog dir, Jean Ward, piom mgr.
Peter Herford, news dir, John Honea chief engr.

cngr. Washington attiv Miller & Schroeder Radio affiliate KTVA-FM

FAIRBANKS, (ch. 2+, 4+ 7+, *9+, 11+, 13+)

KFAR-TV (March 1, 1955) ch 2, power—5 37kw isual, 269kw aural, antenna height—even with average terrain, 200 fect above ground

Addiess 516 Second Ave Phone 2125
Licensee All-Alaska Broadcasters
Ownership See All-Alaska Broadcasters
Ownership See All-Alaska Broadcasters Stations in "Group Ownership"
Network ABC-TV, NBC-TV
Executives Alvin O. Biamstedt, gen mgr
Radio affiliate KFAR

KTVF 'Feb 17, 1955) ch 11, power—11kw, antenna height—51 feet below average teirain, 168 feet above ground
Addiess Box 590 Phone 3636
Licensee Northern Television Inc (original owner)

owner)
Ownership See Northern Television stations
in "Group Ownership."
Network CBS-TV.
Executives: A. G. Hiebert, pres, John Griffin,
gen mgr & coml mgr, Jim Bischoff, news dir,
Garth Anderson, chief engr
Rep Weed; Alaska Radio-Tv Sales
Washington atty: Miller & Schroeder.

HAMILTON-LANDIS & ASSOCIATES, Inc.
NATIONWIDE MEDIA BROKERS
WASHINGTON, D. C., CHICAGO, DALLAS,
SAN FRANCISCO SELL MORE RADIO & TELEVISION STATIONS IN THE WEST—NEAREST OFFICE IS— 111 SUTTER ST., SAN FRANCISCO 4 EXBROOK 2-5671

JUNEAU (ch. *3, 8, 10)

KINY-TV (Feb 19, 1956) ch 8; power—0 281 kw visual, 0 140 aural; antenna height—960 feet below average terrain, 263 feet above

960 feet helow average terrain, 263 feet above ground.
Address 231 S Franklin St. Phone Juniper 6-1802.
Licensee. Juneau Broadcasters Inc. (acquired station June 1, 1959).
Ownership: Jerry W. McKinley, 35.4%; Elton E Engstrom, 13 4%; Richard L. Peter, 9 6%; Percy E. Reynolds, 7.6%, and Thomas C. Whiteside, 76%
Network CBS-TV (primary), ABC-TV and NBC-TV (secondary).
Rep. Weed.
Highest hour rate: \$60
Executives: Jerry W. McKinley, pres & gen mgr; Richard L. Peter, prog & news dir.
Radio affiliate. KINY.

KETCHIKAN (ch. 2, 4, *9) SEWARD (ch. 4-, 9-) **SITKA** (ch. 13)

ARIZONA

*Non-commercial educational

AJO, Pima County (ch. 19-1)

BISBEE, Cochise County (ch. 54)

CASA GRANDE, Pinal County (ch. 18-)

CLIFTON, Greenlee County (ch. 25-)

COOLIDGE, Pinal County (ch. 36+)

DOUGLAS, Cochise County (ch. 3-, 35)

KCDA (not on air, granted Feb. 3, 1960, tar-

get date not announced) ch 3, power—147 w visual, antenna height—20 ft below average terrain, 185 feet above ground.

Permittee Electron Colp
Ownership See Electron Colp Stations in "Group Ownership"

"Group Ownership

ELOY, Pinal County (ch. 24)

FLAGSTAFF, Coconino County (ch. 9, 13)

GLOBE, Gila County (ch. 84+)

HOLBROOK, Navajo County (ch. 14)

KINGMAN, Mohave County (ch. 6-)

MESA, Maricopa County (ch. 12-)

KVAR (see Phoenix, Ariz)

MIAMI, Gila County (ch. 28+)

MORENCI, Greenlee County (ch. 31)

NOGALES, Santa Cruz County (ch 16, 32, 44+)

PHOENIX, Maricopa County (ch. 3+, 5-, *8+,

KOOL-TV (Oct 24, 1953) ch 10 power—316 kw visual, 158 kw auial, antenna height—1,700 feet above average terrain, 264 feet above ground

ground Address 511 W Adams Phone Alpine 3-3121 TWX PX 171 Licensee KOOL Radio-Television Inc (orig-inal owner)

nal owner)
Ownership See Gene Autry Stations in
"Group Ownership" Also see
Ownership"
Network CBS-TV (primary)
Rep Hollingbery
Color facilities network, local film, local

Color facilities network, local min, local shides.
Highest hour rate \$625
Video tape Ampex
Executives Gene Autry chmn of boald, Tom Chauncey, pres & gen mg1, Homer Lanc, vp & asst gen mg1, Kenneth Morton, vp & sta mg1, Jack Murphy, asst sta mg1 Robert Davies, prog dir Norman Harrington, news dil, Albin R Hillstrom, chief engl
Washington attv Dow, Lohnes & Albertson Radio affiliate KOOL-AM-FM

Radio affiliate KOOL-AM-FM

KOOL-TV Translators: K75AD Blvthe, Calif, Palo Verde Vallev Tv Club c/o Dana Fisher, Box 874 Blvthe Calif, K76AQ Bullhead Citt Davis Dam, Lake Mohave resort, Mohave County Bd. of Supervisors, K74AI Flagstaff, Ariz, Coconino Tv Inc. Box 1677, Flagstaff, Ariz, K77AD Globe-Miami, Ariz, Community Tv Project, Box 100, Miami, Ariz, K82AA Kingman, Ariz, Mohave County Board of Supervisors, Mohave County, Ariz, K80AP Peach Springs, Ariz, Mohave County Board of Supervisors, Mohave County, Ariz, K70BK Springerville-Eager Ariz, Town of Springerville, c/o Guy M West Box 127, Springerville Ariz K70BO Williams, Ariz, Williams-Ashfork Assoc Tv Committee

KPHO-TV (Dec 4 1949) ch 5, power—100

K70BO Williams, Ariz. Williams-Ashfork Assoc Tv Committee

KPHO-TV (Dec 4 1949) ch 5, power—100 kw visual, antenna height—1,770 feet above average teriain 387 feet above ground. Address 631 N First Ave Phone Alpine 8-4511 TWX FX 70 Licensee Meredith Broadcasting Co. (acquired station Aug 1952)
Ownership See Meredith Pub Co stations in "Group Ownership" Also see "Newspaper Ownership."
Rep Katz
Highest hour rate \$450
Video tape RCA
Executives Richard B Rawls vp & gen mgr, Howard L Stalnaker, station mgr & film buyer; Les Lindvig, sales mgr, Robert Martin, prog dir; Stephen Q Shannon, dir of prom, Tom Sherlock, news dir, George McClanathan, dir of engrg, Albert Rau, operations mgr Washington atty Halev, Wollenberg & Bader Radio affiliate KPHO-AM-FM

KPHU-TV Translator: K70BQ Prescott, Ariz, Tele-Video UHF Broadcasters Inc, 514 E Sheldon St

KTVK (March 1, 1955) ch 3, power—100 kw visual, 50 kw aural, antenna height—1,670 fcet above average terrain, 228 feet above ground Address 3435 N 16th St Phone Amhurst 6-5691 TWX PX 353

Licensee Arizona Television Co (original

Licensee Alizona Television Co (original owner)
Ownership Ernest W McFarland, 40%, Leon W. Nowell, 20%, Ralph A. Watkins, 20%, Delbert R. Lewis, 125%, Henry R. Larson, 5%, and others
Network ABC-TV (primary)
Rep Blair Television Assoc
Color facilities local film, local live
Highest hour rate \$600.
Video tape Ampex
Executives Ernest W McFailand, pres, Leon
M. Nowell gen mgr, Burton B LaDow, film buyer, station mgr & coml mgr, Don Tuckwood, prom mgr & prog dir, Gene Burrus, news dir;
George McLouth, chief engr

KVAR Translators: K75 \ I Big Sandy Val-

George McLouth, chief engr

KVAR Translators: K75 \ I Big Sandv Valley, A112, Mohave County Board of Supervisors, Mohave County, Ariz, K71AB Blythe, Calif, Palo Verde Valley Tv Club, c/o Dana Fisher, Box 874, Blythe, Calif; K71AD Flagstaff, Ariz, Coconino Tv Inc. Box 1677, Flagstaff, Ariz, K80AE Globe-Miami, Ariz, Community Tv Project, Box 100, Miami, Ariz; K78AC Kingman, A112 Mohave County Board of Supervisors, Mohave County, Ariz; K80AQ Needles,

Calif., Needles Community Television Club Inc., c/o Eudora Markham, Box 617, Needles, Calif.; K70AH Parker, Ariz, Parker Chamber of Commerce, Box 1898, Parker, Ariz.

WAR (Mes.**) (April 23, 1953) ch 12; power —316 kw visual, antenna height—1,550 feet above average terrain, 97 feet above ground. (CP for Phoenix, power—316 kw visual, antenna height—1,780 feet above average terrain, 350 feet above ground).

Address P O Box 711, Phoenix Phone Alpine 4-1161 TWX PX 592 kTAR Broadcasting Co (acquired station July 1954)

Ownership See Louis Stations in "Group Ownership"

Ownership See Louis Stations in Group Ownership "
Network NBC-TV (primary)
Rep Averv-Knodel
Color facilities network.
Highest hour rate \$600
Video tape Ampex
Executives Richard O Lewis, pres, gen mgr
& film buyer, John J Louis Jr, chinn of board;
Rav C Smucker, vp in chg of sales, Bob Vache, prog dir, Ray Thompson, prom mgr, Paul
Hughes, vp in charge of prog, John Beck, chief engr

engr Washington atty Smith, Hennessey & Mc-Donald Radio affiliate KTAR-AM-FM

KVAR Translators: K79AA Blythe, Calif, Palo Verde Valley Tv Club, c/o Dana Fisher, Box 874, Blythe, Calif., K70BY Globe-Miami, Ariz, Community Tv Project, Box 100, Miami, Aliz.

PRESCOTT, Yavapai County (ch. 15)

SAFFORD, Graham County (ch. 21)

TUCSON, Pima County (ch. 4-, *6+, 9-, 13-)

KGUN-TV (June 3, 1956) ch. 9, power—63 1kw visual, 31.6kw aural, antenna height—3,660 feet above average terrain, 237 feet above ground

ground
Address. P. O. Box 5147 Phone Main
3-3633 TWX TSN 5971
Licensee: Tucson Television Co. (acquired station Jan. 14, 1957)
Ownership H U Garrett, 53%; W E Dyche
Jr, 11%, D E Whittenberg, 6%, Tom E.
Foster, 15%, Tolbert Foster, 15%
Network. ABC-TV (primary).
Rep Headley-Reed
Highest hour rate \$700
Color facilities network, local film, local slides

Color lacilities network, local hims, sildes
Executives Tolbert Foster, gen mgr & film buyer, Ben L Slack Jr, coml mgr, James W. Hays program dir, Tom Riste promotion mgr; Mac Maishall, news dir, Jack L Tudor, chief engr Washington atty Welch, Mott & Moigan

**RGUN-TV Translator: K80AG Show Low, Ariz, Show Low Tv Inc., c/o Lamar Welker, Box 325, Show Low, Ariz

***ROLD-TV** (Feb. 13, 1953) ch. 13; power—30 kw visual, 15 kw aural, antenna height—zero feet above average terrain, 205 feet above Address 115 W

feet above average terrain, 205 feet above ground
Address 115 W Drachman St Phone Main
4-2511 TWX TS 3401
Licensee Jld Pueblo Broadcasting Co (original owner)
Ownership: See Gene Autry Stations in
"Group Owneiship" Also see "Newspaper
Ownership."
Network CBS-TV (primary)
Rep Holl ngbery
Color facilities: network
Highest hour rate \$300.
Executives Tom Chauncey, pres & managing
din, E S Mittendorf, gen mgr, Bernard Perlin,
coml mgr, Arthur Weiner, prog dir, film buyer
& prom mgr, Chris Cole, news dir; Howard
Smith, chief engr, Paul Plunkett, asst gen mgr.
Washington atty Dow, Lohnes & Albertson
Radio Affiliate KOLD.

*KUAT (Maich 8, 1959) ch 6, power—0 944 kw, visual 0 468 kw aural antenna height—110 feet above average terrain, 281 feet above ground.

ground
Address U of Arizona Phone Main 4-8181.
Licensee U. of Arizona & Arizona State College (original owner)
Video tape Ampex
Executives Dr. Ben C Markland mgr & prog dir, Frank Baireca, prod mgr, Wesley T. Johnson, chief engr

Johnson, chief engr

KVOA-TW (Sept 27, 1953) ch 4, power—5.37 kw visual, 2 69 kw aural, antenna height—30 feet above average terrain, 263 feet above ground
Address P O Box 5188 Phone Main 3-2555.

TWX TS 1961

Licensee, Alvarado Television Inc (acquired station Oct 1, 1959)

Ownership Clinton D McKinnon, Barnard Weinberg, Arthur A. Desser, Harold A. Garfield, each 25% Mr McKinnon owns KOATTV Albuquerque, NM Also see "Newspaper Ownership"

Network NBC-TV (primary)
Rep Branham.
Color facilities network.
Highest hour rate \$300

Video tape Ampex.
Executives Clinton D McKinnon, pres; Fred L Vance, station mgr, G E "Doc" Hamilton, operations dir & film buyer; James Owen, prom. mgr, Joe Jaeger, news dir, Ray Holsclaw, chief eng:
Washington atty Cohn & Marks

engi Washington atty Cohn & Marks 1960 BROADCASTING YEARBOOK . PAGE A-23

TV Stations CONTINUED ARIZONA CONTINUED

EVOA-TV Translator: K70BF Douglas, A11z, City of Douglas Translator Committee, c/o Paul Huber Jr, 845 F Ave, Douglas, Ariz.

WILLIAMS, Coconino County (ch. 25) WINSLOW, Navajo County (ch. 16-)

INTERESTED IN BUYING OR SELLING ONE OF THE 9 FM -53 AM

STATIONS? OPERATING IN

AKIZUNA

CONTACT THE NEAREST OFFICE OF-HAMILTON - LANDIS

& Associates, Inc.—Nationwide Brokers

THE NEAREST OFFICE TO ARIZONA IS-

111 Sutter St., San Francisco—EXbrook 2-5671 *As of August 1, 1960

YUMA, Yuma County (ch. 11—, 13+, 22+, 60)

EVA (Oct 8, 1953) ch. 11; power—219kw visual; antenna height—440 feet above average terrain, 527 feet above ground
Address P O Box 1671. Phone State 6-8311

TWX 9533 Winterhaven, Calif.
Licensee Valley Telecasting Co (acquired station June 10, 1959).

Ownership: Floyd B. Odlum, 67%; Harry Butcher, 25%, and others
Natwork ABC-TV (secondary), CBS-TV (secondary), NBC-TV (primary).

Rep. Hollingbery; Hugh Feltis & Assoc. (Seattle).

Highest hour rate. \$250.

Color facilities network
Executives Harry C Butcher, pres, Roger O

Van Duzer, exec vp, gen mgr & film buyer, Patrick Carrick, sales mgr, Leavenworth Wheeler, chief engr & prom dir.

Washington atty. Arnold, Fortas & Poiter
**Wa Translator: K83AK Blythe, Calif., Palo

KIVA Translator: K83AK Blythe, Calif., Palo Verde Valley Tv Club, c/o Dana Fisher, Box 874, Blythe, Calif

ARKANSAS

*Non-commercial educational.

ARKADELPHIA, Clark County (ch. 34+)

BATESVILLE, Independence County (ch. 30-)

BENTON, Saline County (ch. 40)

BLYTHEVILLE, Mississippi County (ch. 64+, 74)

CAMDEN, Quachita County (ch. 50)

CONWAY, Faulkner County (ch. 62)

EL DORADO, Union County (ch. 10-, 26-) KTVE (see Monroe, La.) ch. 10.

FAYETTEVILLE, Washington County (ch. *13-,

FORREST CITY, Saint Francis County (ch. 22+) FORT SMITH, Sebastian County (ch. 5-, *16, 22,

KFSA-TV (Dec. 3, 1956) ch. 5, power-0kw visual 60.3kw aural, antenna height-640 feet above average terrain, 451 feet above ground

640 feet above average terrain, 451 feet above ground
Address: P. O. Drawer 330. Phone: Sunset
3-3131 TWX FS 68
Licensee. American Television Co. (acquired station Jan. 8, 1959)
Ownership: See Donald W Reynolds Stations in "Group Ownership." Also see "Newspaper Ownership."
Network: ABC-TV (secondary), CBS-TV (primary), NBC-TV (secondary).
Rep Headley-Reed Co
Highest hour rate. \$300
Executives. Donald W. Reynolds, pres;
J. W. Slates, vp & gen mgr, John Whitt, sls mgr & film buyer, Pat Posta, prog dir & news dir; Charles Putnam, prom mgr, Will Matten, chief engr.
Washington atty. Haley, Wollenberg & Bader.
Radio affiliate: KFSA.

HAPPISON Roope County (ch. 24)

HARRISON, Boone County (ch. 24)

HELENA, Phillips County (ch. 54-)

HOPE, Hempstead County (ch. 15-)

HOT SPRINGS, Garland County (ch. 9+, 52+)

KFOY-TV (not on the air, granted Jan 29, 1959, target date late summer, 1960) ch 9, power—2 6 kw visual, antenna height—400 feet above average terrain, 310 feet above ground. Address. P O. Drawer 1330, Fort Smith Permittee Southwestern Operating Co. (original contents)

PAGE A-24 • 1960 BROADCASTING YEARBOOK

Ownership See Donald W. Reynolds Stations in "Group Ownership." Also see "Newspaper Ownership."
Executives Donald W. Reynolds, pres; John Whitt, gen mgr
Washington atty Haley, Wollenberg & Bader

JONESBORO, Craighead County (ch. 8-, 39+) **KAIT-TV** (not on air, granted April 1960, target date not announced) ch 8, power & antenna not specified

Permittee George T Hernreich

LITTLE ROCK, Pulaski County (ch. *2-, 4, 7-, 11+, 17-, 23+)

KARK-TV (April 15, 1954) ch 4, power— 10kw visual, 50kw aural, antenna height— 690 feet above average terrain, 1,175 feet

1,690 feet above average terrain, 1,175 feet above ground
Address 10th & Spring Sts Phone: Franklin 6-2481. TWX LR 141
Licensee Arkansas Radio & Equipment Co (original owner)
Ownership T H Barton, 79 86%, and sons
T. K. Barton, 20%, and C N. Barton, .14%.
Network NBC-TV (primary).
Rep Petry.
Highest hour rate \$500
Color facilities network

Highest hour rate \$500
Color facilities network
Executives T H Barton pres, T K Barton, exec vp; Douglas J Romine, vp & station mgr, Lee Bryant, coml mgr; Fred
Schmutz, program dir, Shirley R. Kennedy, promotion dir, Champ Smith, chief engr
Washington atty Weaver & Glassie
Radio affiliate KARK.

KATV (Dec 18, 1953) ch 7, power—170kw
visual, 91 2kw aural, antenna height—1010 feet
above average terrain, 922 feet above ground
Address 310 W 3rd St. Phone Franklin
4-1691. TWX LR 572.
Licensee. Central South Sales Co. (original
owner).

owner).
Ownership: John T Gliffin, 45%, James C.
Leake, 45%; and Bryan Mathes, 10%. See
John T Griffin Stations in "Group Ownership."
Network: ABC-TV (primary).
Rep Avery-Knodel
Highest hour rate: \$450.
Videotape RCA.
Color facilities network
Executives John T Griffin, chairman of
board, James C. Leake, pres, Robert Doubleday, gen mgr
KTHV (Nov. 28, 1955) cb. 11, p. 1967.

KTHV (Nov. 28, 1955) ch 11, p. wer.—316 kw visual, 158 kw aural, antenna height—1760 feet above average terrain, 1,175 feet above ground Address 1' O Box 269 Phone Franklin 4-3764 TWX LR 85
Licensee Arkansas Television Co (original

4-3764 TWX LR 85
Licensee Arkansas Television Co (original owner)
Ownership: Radio Broadcasting Inc. (KTHS), 42%, Arkansas Democrat Co (Arkansas Democrat), 32% C E Lowry, 16%, K A Engel (publisher of Arkansas Democrat), 10% KTHV has same ownership as KWKH-AM-FM Shreveport La (Shrevepoit Times) Henry B Clay, executive vice president and director, owns 15 5% of KTRE-AM-TV Lutkin, Tex See "Newspaper Ownership"
Network CBS-TV (primary)
Rep Branham
Coloi facilities network
Highest hour rate \$500
Evecutives K A Engel pies, B G Robertson, gen mgr & sec, W V Hutt, coml mgr; Doug Wells, prog dir, Curtis Threlkeld, film buver John Pounders, prom mgr, Bob Fuller, news & public affairs dir, Cecil Suitt, chiefing:

(ng) Washington atty Dempsey & Koplovitz Rado affiliate KTHS

MAGNOLIA, Columbia County (ch. 28+)

MALVERN, Hot Spring County (ch. 46)

MORRILTON, Conway County (ch. 43-)

NEWPORT, Jackson County (ch. 28)

PARAGOULD, Greene County (ch. 58-)

PINE BLUFF, Jefferson County (ch. 36) KATV (See Little Rock)

RUSSELLVILLE, Pope County (ch. 19)

SEARCY, White County (ch. 33)

SPRINGDALE, Washington County (ch. 35-)

STUTTGART, Arkansas County (ch. 14+)



CALIFORNIA

*Non-commercial educational.

ALTURAS, Modoc County (ch. 9)

BAKERSFIELD, Kern County (ch. 10-, 17, 29, 39)

BAKERSFIELD, Kern County (ch. 10—, 17, 29, 39)

RBAK-TV (Aug 23, 1953) ch 29, power—19.5

kw visual, 10.5 kw aural, antenna height—630

feet above average terrain, 39.6 feet above
ground (CP for power—120 kw visual; antenna
height—3,690 feet above average terrain, 170

feet above ground).

Address P O Box 1448. Phone Expoit
9-1761 TWX BK-14

Licensee Bakersfield Broadcasting Co (acquired station Nov 1959)

Ownership: See Chronicle Publishing Co Stations in "Group Ownership" and in "Newspaper Ownership" See to Reeves Broadcasting & Development Corp. pending FCC approval

Network CBS-TV (primary)

Rep Feters Griffin, Woodward

Highest hour rate \$400

Executives Harold P See, pres, A H Constant, vp, Edward R Tabor, gen mgr & film buyer; Chailes Mallory, local sales mgr Matt
Burak, prog dir, Ken Brown, news dir, James
Garner, Chief engr

Washington atty Lester W Spillane

EFI (not on air, target date unknown)

KBFL (not on air, target date unknown) ch 39, power—214kw visual, antenna height—600 feet above average terrain, 405 feet above

Permittee Pacific Broadcasters Corp
Ownership H L. Hoffman, 60%, Terry H.
Lee, 40%. Mr. Hoffman heads Hoffman Electronics Corp.

KERO-TV (Sept 26, 1953) ch. 10, power—39 8 kw visual, 21 9 kw aural, antenna height—3,710 feet above average terrain, 100 feet above ground

3,710 feet above average terrain, 100 feet above ground
Address 321 21st St Phone Fairview 71141. TWX BK 47
Licensee Marietta Bioadcasting Inc (acquired station Aug 24, 1957)
Ownership See Transcontinent Stations in "Group Ownership"
Network NBC-TV (primary)
Rep Petry
Highest hour rate \$550.
Color facilities network
Executives David C Moore pies (Transcontinent, N Y), Arthur M Moitensen gen mgr, Roland T. Kay, sales mgr, Kenneth R Croes, news dir, film buyer & prog dir Margaret Ireton, prom mgr, Raymond G Mattinson, mgr of engineering
Washington atty Covington & Burling
KIYD-TV (Nov 8, 1959) ch 17, powe1—234

KLYD-TV (Nov 8, 1959) ch 17, power—234 kw visual, 124 kw aural antenna height—655 feet above average terrain, 420 feet above ground

feet above average terrain, 420 feet above ground
Address 2831 Eye St Phone Failview 77511 TWX BK 15
Licensee Kein County Broadcasting Co (oliginal owner)
Ownership Edward E. Urner, 20%, Lincoln Dellar, 35%, Bryan J Coleman and Maurice St. Clair, each 15%; Juhn M Brock and Monroe Homer Jr., each 7.5% Mr. Urner also owns KLYD Bakersfield Mr Dellar also owns KACY Port Hueneme, Calif.
Network ABC-TV (primary).
Rep Hollingbery,
Highest hour rate \$300
Executives Edward E. Urner, pres, gen mgr & film buyer, John Bariett, gen sales ingi, Ken Craig, prog dir, Burleigh Smith, news dir, Vern Tucker chief engi
Washington atty Haley, Wollenberg & Bader.
Radio affiliate KLYD-AM-FM

BISHOP, Inyo County (ch. 19)

BRAWLEY, Imperial County (ch. 16)

CHICO, Butte County (ch. 12-)

KHSL-TV (Aug 29, 1953) ch 12, power—231 kw visual, antenna height—1,290 feet above average terrain, 284 feet above ground Addiess 180 E, 4th St.. Phone Fileside 2-0141 TWX CZ 71
Licensee Golden Empire Broadcasting Co. (original owner)
Ownership Mrs. Hugh McClung, 91%, Hugh McClung Jr, 6%: Martha McClung Roberts, 3% Licensee also owns KVCV Redding. Calif Network CBS-TV (primary), ABC-TV (secondary)

Network CBS-TV (primary), \(\) \(\

KHSL-TV Translator: K78AN, Nor-Six Tv Corp, Box 215, Montaque, Calif

CORONA, Riverside County (ch. 52)

DELANO, Kern County (ch. 37+)

EL CENTRO, Imperial County (ch. 26-, 48)

KIEM-TV (Oct 25, 1953) ch. 3, power—100 kw visual, 50 kw aural, antenna height—1,650 feet above average terrain, 249 feet above and Address B. C.

ground
Addiess P O Box 1021. Phone Hillside
3-3123 TWX EK 16.
Licensee California-Oregon Television, Inc.
(original owner)
Ownership See California-Oregon stations in
"Group Ownership."

Network CBS-TV (primary), ABC-TV (secondary)
Rep Hollingbeiv; Art Moore & Assoc Highest hour rate \$250 Color facilities Network Executives Wm B Smullin, pres & film buyer, Donald H Telford, vp, W. Edwin Smith, mgr, Jerold R Poulos, natl sals mgr, Newton Steward, news dir, Donald King, chief engr Washington atty Dempsey & Koplovitz Radio affiliate KIEM, KRED (FM)

KIEM-TV Translator: K74AL Gold Beach, Ore, Community Tv Assn Inc, c/o C E Seger, Box 307, Gold Beach, Ore.

Ore, Community TV Assn Inc. c/o C E Seger, Box 307, Gold Beach, Ore.

EVIQ-TV (April 1, 1958) ch 6, power—14 8 kw visual, 7 4 kw aural, antenna height—460 feet above average terrain, 243 feet above Address P. O Box 1019 Phone Hillside 3-3061 TWX EK 19

Licensee California Northwest Broadcasting Co (acquired station May 1960)

Ownership Carl R and Leah McConnell Network ABC-TV (primary) ABC-TV (primary) ABC-TV (primary) AFC-TV (primary) AFC-TV (primary) AFC-TV (primary) after Jan 1, 1961 Rep McGavren
Highest hour rate \$200

Executives Geo C Fleharty (KVIP-TV Redding), vp & film buver Ted Dooley, station mgr, Sam Horel coml mgr, Edmund Bennett, prom mgr, Russell K. Olsen (KVIP-TV), dir of engineering

Washington atty Lyon, Wilner & Bergson.

FRESNO, Fresno County (ch. 12+, *18-, 24, 47,

MFRE-TV (May 10 1956) ch. 12, power—219 kw visual, antenna height—2,000 feet above average terrain, 141 feet above ground Due to change to ch 30
Address 733 L St Phone Amherst 8-6444.

**TWX FR 58
Licensee Triangle Publications Inc (acquired station Fcb 28, 1959)
Ownership See Triangle Stations in "Group Ownership" See also "Newspaper Ownership" Network CBS-TV (primaly)
Rep Blair-Tv
Color facilities network, local film, local live, local slides
Highest hour late \$750
Executives Leslie H Peard Ji gen mgr, Leslie H Norins gen sales mgr, Robert Fulton, prog dir, Harry White, merch & prom dir, Keith L Mealey, chief engr, H George Carroll, oper mgr
Washington atty Lyon, Wilner & Bergson Radio affiliate KFRE, KRFM (FM)

KEEO (Sept 20, 1953) ch. 47, power—98

Mauio amiiate KFRE, KRFM (FM)

KJEO (Sept 20, 1953) ch. 47, power—98
kw visual, antenna height—1,789 fect above
average teriain 138 fect above ground (CP
for power—380 kw visual, antenna height—
1,800 feet above average terrain, 156 fect above
ground)

Address P. C. T.

Address P O Box 1708 Phone Baldwin 2-2411. TWX FR 271
Licensee O'Neill Broadcasting Co. (original owner)
Ownership: See J. E. O'Neill Stations in "Group Ownership."
Network ABC-TV (primary)
Rep H-R Representatives
Color facilities network, local live
Highest hour late \$700.
Executives J. E. O'Neill, pres; Joe C Drilling exec vp, gen mgr, film buyer, W O. Edholm, comi mgr, Don Webster, prom & news dir, Phil McPherson, news dir, Jack McElwain, chief engr
Washington attv James E Greeley
KMJ-TV (June 1, 1953) ch. 24: power—

Washington attv James E Greeley

RMJ-TY (June 1, 1953) ch. 24; power—
170kw visual; antenna height—2,290 feet above
average terrain, 241 feet above ground
Address: 1530 Van Ness Phone: Amherst
8-6666. TWX 221.
Licensee: McClatchy Newspapers (original
owner).
Ownership: See McClatchy Broadcasting
Co. stations in "Group Ownership." See also
"Newspaper Ownership"
Network: NBC-TV (primary).
Rep: Katz Agency.
Highest hour rate: \$700
Color facilities. network, local film, local
slides

Sirides
Executives Eleanor McClatchy, pres; John
I. Edwards, station mgr & film buyer; Wilson
Leffer, sales mgr
Washington atty Dow, Lohnes & Albertson
Radio affiliate. KMJ-AM-FM.

HANFORD, Kings County (ch. 21)

LOS ANGELES, Los Angeles County (ch. 2, 4, 5, 7, 9, 11, 13, 22, *28, 34)

9, II, 13, 22, *28, 34)

KABC-TV (Sept. 16, 1949) ch 7, power—129 kw visual; antenna height—2,970 feet above average terrain, 234 feet above ground Address ABC Television Center, Prospect & Talmadge Aves, Zone 27 Phone Normandy 3-3311. TWX LA 353

Licensee American Broadcasting-Paramount Theatres Inc. (acquired station Feb. 1953)

Ownership. See ABC Owned Stations in "Group Ownership."

Network ABC-TV** (primary)

Rep Katz

Highest hour rate \$3,500

Video tape Ampex (8)

Executives. James A. Riddell, vp in charge, western division, ABC, Selig J Seligman, vp & gen mgr, Elton H. Rule, gen sales mgr, Peter Robinson, prog dir; Howard Lipstone, film dir; Jack Brembeck, dir prom & publicity; Milt Fishman news dir; Ted Grenier, chief engr.

Washington attv McKenna & Wilkinson Radio affiliate KABC-AM-FM

Radio affiliate KABC-AM-FM

KBIC-TY (not on air; granted Feb. 10, 1952, target date unknown) ch 22; power—540kw visual; antenna height—2,930 feet above average terrain, 146 feet above ground.

Permittee: John Poole Broadcasting Co (original owner).

Ownership John Poole.
Radio affiliate KBIQ (FM) KBIG Avalon

KCOP (Sept 17, 1948) ch 13, power—162 kw visual 83 2 kw auial, antenna height—2 920 feet above average teirain, 203 feet above ground

reet above average teirain, 203 feet above ground
Address 1000 N Cahuenga Blvd, Zone 38
Phone Hollvwood 2-7311 TWX LA 1479
Licensee KCOP Television Inc (acquired station Dec 16, 1957)
Ownership See Nafi Corp Stations in "Group Ownership"
Rep Petry.
Highest hour rate \$1,500
Video tape Ampex (4)
Executives Kenyon Brown, pres, Alvin G
Flanagan, vp & gen mgr, Amos T Baron, gen sales mgr, Mary Warren, prog mgr & film buver, Hal K Blard Jr, prom mgr, Baxter
Waid, news dir, Al Browdy, chief engr
Washington atty Dow, Lohnes & Albertson
KHJ-TV (1948) ch 9, power—162 kw visual.

wasningion atty Dow, Lohnes & Albertson **KHJ-TV** (1948) ch 9, power—162 kw visual, 81 kw aural; antenna height—2,960 feet above average terrain, 199 feet above ground Address 1313 North Vine St Phone Hollywood 2-2133.

Licensee RKO General Inc (acquired station 1951)

tion 1951)

Licensee RKO General Inc (acquired station 1951)

Ownership See RKO General Stations in "Group Ownership"
Rep H-R Television
Video tape Ampex
Executives Thomas F O'Neil, pres, Malcolm Klein, gen mgr, Howard Wheeler, comi mgr, Hal Phillips, prog dir, Bill White, film buyer Richard L Sinclair, prom mgr
Washington atty Pierson, Ball & Dowd Radio affiliate KHJ-AM-FM

KMYR (granted April 9, 1959) (not on air, taiget date unknown) ch 34, power—251kw visual 137kw aural; antenna height—2,820 feet above average terrain, 142 feet above ground.

Address: 122 S Robertson Blvd, zone 48 Phone Bradshaw 2-8282
Licensee, Sherrill C, Corwin (original owner)

Licensee. Sherrill C. Corwin (original owner)
Ownership Sheirill C Corwin, 100% Sale pending FCC appioval
Executives: Sherrill C Corwin, pres
Atty: Joseph Brenner, Beveily Hills, Calif
**ENXT: (Jan 1, 1951) ch 2, power—46 8 kw
visual 23 1 kw aural, antenna height—3,110
feet above average terrain, 466 feet above
ground
Address 1313 N. Vine St. zone 28 Phone

feet above average terrain, 466 feet above ground
Address 1313 N. Vine St., zone 28 Phone Hollywood 9-1212 TWX LA 842
Licensee Columbia Broadcasting System, Inc (acquired station Jan 1, 1951)
Ownership 'See CBS Owned Stations in 'Group Ownership''
Network CBS-TV (primary)
Rep CBS Television Spot Sales
Highest hour rate \$4,250
Color facilities Network, local film, local live, local slides
Vidco tape Ampex
Executives Robert D Wood, vp & gen mgi, Ray Beindorf, gen sales mgr, Leon Drew, prog dir Bill L Alcine, film dir, Austin Heywood, director of promotion & information services William T Corrigan, dir of news, Ed W Miller, dir of tech ops
Radio affiliate KNX-AM-FM.
KNXT Translators: K70AA Bishop, Calif.

dir of tech ops
Radio affiliate KNX-AM-FM.

KNXT Translators: K70AA Bishop, Calif,
James R Oliver, Box 757, Bishop, Calif,
K70AL Palm Springs, Calif, Palm Springs
Translator Station Inc, c/o Merrill Brown, 555
S. Palm Canyon Dr., Palm Springs, Calif &
K76AJ Twentynine Palms, Calif, Morongo
Basin Tv Club, Box 864, Twentynine Palms
KRCA (Jan 16, 1949) ch | power—427 kw
visual, antenna height—3,200 feet above average terrain, 492 feet above ground
Address Sunset & Vine zone 28 Phone
Thornwall 5-7000 TWX BRB 9854
Licensee National Broadcasting Co, Inc
(original owner)
Ownership See NBC Owned Stations in
"Group Ownership"
Network NBC-TV (primary)
Rep NBC Spot Sales
Highest hour rate \$4,300
Color facilities network, local film, local
live, local slides
Video tape Ampex & RCA
Executives Thomas C McCray vp & gen
mgr, James Parks, sales mgr, Jack Kenaston,
prog mgr, George Burke, film mgr, Frank
Hovore, mgr, advertising & prom, Edward
Conklin, news dir, John Knight, chief engr
Washington atty Cahill, Gordon, Reindell &
Ohl
KRCA Translators: K73AA Bishop, Calif,

Ohl

**RCA Translators: K73AA Bishop, Calif, James R. Oliver, Box 757, Bishop, Calif, K75AH Indio, Calif, Coachella Valley Tv Club, c/o Dick Whitmore, 82-524 Miles Ave., Indio, Calif; K80AD Lone Pine, Calif., Lone Pine Tv Inc, c/o Ernest F Lasky, Box 134, Lone Pine, Tv Inc, c/o Ernest F Lasky, Box 134, Lone Pine, Calif., K73AD Palm Springs, Calif., Palm Springs Translator Station Inc., c/o Merrill Brown, 555 S. Palm Canyon Dr., Palm Springs, Calif., K70BC Twentynine Palms, Calif., Morongo Basin Tv Club, Box 864, Twentynine Palms, Calif.

RTLA (Jan 22, 1947) ch 5, power—50 kw

KTLA (Jan 22, 1947) ch 5, power—50 kw isual, 25 kw aural, antenna height—2,960 feet bove average terrain 240 feet above ground. Address 5800 Sunset Blvd, zone 28





FIRST IN **PUBLIC** SERVICE



"Official Voice" for Federal, State and Local government agencies

- Local news
- FAA Weather
- Highway Department announcements
- Employment office listings
- Sheriff & State Police Bulletins
- School notices (and many others)

FIRST IN SALES IMPACT

- Primary CBS-TV
- Top ABC shows
- Best syndicated films & features
- Finest local programming
- Lowest cost-per-thousand

Ask George P. Hollingbery or Art Moore in N.W.

THE CAL-ORE TV TRIO AND RADIO DUO

William B. Smullin, President

KIEM-TV 3

Eureka, Calif.

KOTI-TV 2

Klamath Falls, Ore.

KBES-TV 5

Medford, Oregon

KIEM-KRED (FM) Eureka, Calif. KAGI-KGPO (FM) Grants Pass, Ore.

> Don H. Telford, Manager P. O. Box 1021 Eureka, Calif. Hillside 3-3123 **TWX EK 16**

Hollywood 9-3181 TWX LA 1361 nsee Paramount Television Productions Licensee

Licensee Paramount Television Productions
Inc (original owner)
Ownership. Paramount Pictures Corp, 100%
Rep Peters, Griffin, Woodward
Highest hour rate \$2,000
Color facilities local film, local live, local

Slides.
Video tape. 4 Ampex
Executives' Paul Raibourn (New York), pres,
James A Schulke, vp in charge, Richard A. Jolliffe, gen sls mgr. Robert Quinlan, prog dir,
Charles Walker film buyer; Robert Nashick,
prom mgr; George Lewin, news dir, John Silva,
chief engr.
Washington atty Arnold, Portas, & Porter

INTERESTED IN BUYING OR SELLING ONE OF THE 119 FM 207 AM STATIONS' OPERATING IN

CALIFORNIA CONTACT THE NEAREST OFFICE OF-

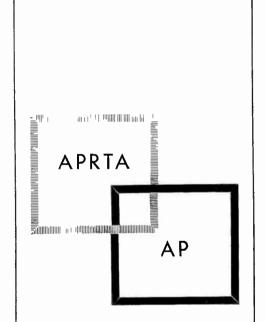
HAMILTON-LANDIS & Associates. Inc.-Nationwide Brokers

THE NEAREST OFFICE TO CALIFORNIA IS--III Sutter St., San Francisco-EXbrook 2-567! As of August 1, 1960

KTTV (Jan 1 1949) ch 11. power 135 kw visual 692 kw aural antenna height—2 940 fcet above average terrain 237 feet above

Address 5746 Sunset Blvd, Zone 28 Phone Hollywood 2-7111 TWX L \ 228
Licensee Times-Mirror Broadcasting Co

Hollywood 2-7111 TWX LA 228
Licensee Times-Mirror Broadcasting Co
(original owner)
Ownership Times-Mirror Co (publisher of
the Los Angeles Times and Mirror), 100%
(See 'Newspaper Ownership')
Rep Blair-Ty
Highest hour rate \$2,000
Video tape Ampex (4)
Executives Richard A Moore, pres Robert
W Breckner, vp, gen mgr, John R Vrba, vp,
sales Richard Woollen, vp, programming, Jack
O'Maia vp merch & prom, Will Fowler, nows
& public affairs dir Reavis Winckler, publicity
dir, George Ruby, controller, H Bruce Baumeister resident counsel Nord Whited, assist-



Linked . . .

... by the mutual desire to produce the best possible news report for radio and television stations.

ant program dir, Val Conte, coml operations mgr, Edward Benham, chief engr Washington atty. Eliot C. Lovett

MADERA, Madera County (ch. 30+)

MERCED, Merced County (ch. 34-, 66)

MODESTO, Stanislaus County, (ch. 14+, 58)

MUDENIU, Stanislaus County, (ch. 14+, 58)

KTRB-TV (granted Feb 17, 1954) (not on air; target date not set) ch 14, power—22 4kw visual, antenna height—1,960 feet above average terrain, 80 feet above ground.

Address: P. O Box 1708, Fresno, Calif.
Licensee: O'Neill Broadcasting Co. (acquired station May 31, 1957)

Ownership See J E O'Neill Stations in "Group Ownership"
Evecutives: J E O'Neill, pres
Radio affiliate KTRB-AM-FM

MONTEREY (see SALINAS)

NAPA, Napa County (ch. 62)

OAKLAND (see SAN FRANCISCO) KTVU (see San Francisco) ch. 2.

OXNARD, Ventura County (ch. 32)

PALM SPRINGS, Riverside County (ch. 19+)

PETALUMA, Sonoma County (ch. 68)

PITTSBURG, Contra Costa County (ch. 16)

PORT CHICAGO, Contra Costa County (ch. 70)

PORTERVILLE, Tulare County (ch. 55)

RED BLUFF, Tehama County (ch. 15)

REDDING, Shasta County (ch. 7)

kvip-Tv (Aug 1, 1956) ch 7; power—113 kw visual, 575 kw aural, antenna height—3,620 feet above terrain, 126 feet above ground Addiess P O Box 919. Phone Chestnut 1-1414 TWX RG 075.

Licensee Shasta Telecasting Corp (original

Ownership. George C. Fleharty, 27½%, Laurence W Carr, 19¾%; Morris K Cohen, 9¾%, C T Ross, 9¾%, Carl R McConnell, 15¾%, Russell K Olsen, 5%; Robert L Hammett, 13¾% Licensee has 50% interest in KVIQ-TV Eureka, Calif Network NBC-TV (primary) ABC-TV (secondary) ABC-TV (primary) after Jan 1, 1961 Rep Hollingbery Color facilities network Executives George C Fleharty, pres, gen mgr & film buyer, Ray Grant, coml mgr, Lenora Arnold, prog dir, Barbara Waechter, prom mgr, Jim Dunne, news dir, Russell K Olsen, chief engr

chief engr Washington stty Lyon, Wilner & Bergson Radio affiliate KVIP

KYIP-TY Translators: K72AD Alturas, Calif, Alturas Tv Club Inc, c/o O L. Spath, Box 478 Alturas, Calif, K76AL Canby, Calif, Canby Tv Club, c/o Mrs Jack Rand, Canby, Calif.

RIVERSIDE, Riverside County (ch. 40, 46)

SACRAMENTO, Sacramento County (ch. 3, *6, 10,

KCRA-TV (Sept 2, 1955) ch 3, power—100 kw visual, 50 kw aural, antenna height—490 fect above average terrain, 553 feet above

ground
Address 310 10th St zone 14 Phone Hickory 4-7300 TWX SC-111
Licensee KCRA Inc (original owner)
Ownership Ewing C. Kelly, 50%; C Vernon
Hansen, 16 68%, Gerald and Kenneth W. Hansen, 16 66% each
Network: NBC-TV (primary)
Rep Petry
Highest hour rate \$1,200
Color facilities network, local film, local
slides

Radio affiliate KCRA-AM-FM

KCRA-TV Translators: K73AM BoonvillePhilo, Calif., Anderson Valley Television Inc.,
Box 525, Boonville, Calif.; K70AP Greenville,
Calif., Indian Valley Tv Co., c/o Kenneth D

McIntyre, Greenville, Calif.; K72AJ Susanville-Herlong, Calif., Honey Lake Community
Tv Corp., 2210 Main St., Susanville, Calif.;
K78AD Ukiah, Calif., Tv Improvement Assn.,
c/o Al Barbero, 707 W. Standley St., Ukiah,
Calif.

*KVVE (see Stockton, Calif) ch 13
*KVVE (Feb 23, 1959) ch. 6, power—891 kw asual 447 kw asual, antenna height—1010 set above average terrain, 502 feet above

Address: P. O Box 6 Phone Wabash 2-6563 Licensee: Central California Educational Television (original ownei)

Color facilities network, local film, local live, local slides
Video tape Ampex
Executives. Robert D Livingston, pres, John C. Crabbe, gen mgr; Bill Hopkins, prog dir, Brad Warner, prod mgr; Ralph Herbert prom mgr, Gorman K Brown chief engr

KVUE (original was on air September 1953 to May 1957; returned to air Nov. 1, 1959) ch 40, power—158 kw visual; antenna height—320 feet above average terrain, 344 feet above ground.

ground.

Address Stockton Blvd at Broadway.
Licensee: Capitol Television Co. (acquired station Nov. 5, 1958)
Ownership Allen Lynn, 10.4%; Philip F.
Driver, 10.4%; Melvin Lord, 16.8%; Henry Teichert, 10.4%; Melvin E Lucas, 11.1%; Henry Deane, 11.1%, Clarence A Holien, 11.1%; Bruce King, 8.3%, Frederick K Obayashi, 4.2%; Robert N Zarick, 3.1%; Harry Bartolomei, 3.1%

Robert N Zarick, 31%; Harry Bartolomei, 3.1%
Reps. Cill-Perna (East Coast); Pearson (West Coast)
Highest hour rate: \$300
Executives Mel Lucas, pres & gen mgr;
Henry Deane, vp & sales mgr.

Executives Mel Lucas, pres & gen mgr; Henry Deane, vp & sales mgr.

XX***Y** (March 20, 1955) ch 10, 316 kw visual, 158 kw aural, antenna height—1,120 fcet above average terrain; 500 feet above ground Address 601 Seventh Ave, zone 18 Phone Gilbert 1-4041 TWX SC 27

Licensee Great Western Broadcasting Corp (acquired station April 9, 1959)

Ownership See Corinthian Stations in Group Ownership "Also see "Newspaper Ownership" Network CBS-TV (primary).

Rep H-R Television.

Highest hour rate: \$1,000.

Color facilities network, local film local slides

Video tape Ampex.

Executives C Wrede Petersmejer, pres, Richard P Hogue, vp & gen mgr, James Osborn, coml mgr, Dean Borba prog dir & film buver, M S Bachman, prom mgr, Hank Thornley, news dir, Donald Feiguson chief engr Washington atty. Covington & Burling.

***XTV**Translator: K74AK Ukiah, Calif** TV** Improvement Assn., c/o Al Barbero, 707 W. Standley St., Ukiah Calif**

SALINAS-MONTEREY, Monterey County (ch. 8+, 35)

KSBW-TV (Sept 11 1953) ch 8 power—234 kw visual, 120 kw aural; antenna height—2,330 feet above average terrain 248 feet above ground

ground
Address 238 John St Phone Harrison 26422 TWX ZL 89
Licensee: Salinas Valley Broadcasting Corp
(original owner)
Ownership: See John C Cohan Stations in
"Group Ownership" Sale pending FCC ap-

"Group Ownership" Sale pending FCC approval
Network ABC-TV (primary), CBS-TV (primary), NBC-TV (primary)
Rep H-R Television
Color facilities network
Highest hour rate \$500
Executives John C Cohan, pres & gen mgr
Graham Moore coml mgr, Gaiv Ferlisi, prog
dir & film buyer, Clarke Bradley, prom mgr,
Mike Morisoli, news dir; Wes Chaney, chief
engi

Richard Congress of the Congre

SAN BERNARDINO, San Bernardino County (ch. 18, *24--, 30)

SAN BUENAVENTURA, (ch. 38—)

SAN DIEGO, San Diego County (ch. 8, 10, *15+,

KFMB-TV (May 16, 1949) ch. 8, power—245 kw visual, 123 kw aural; antenna height—760 feet above average terrain, 284 fect above ground Address: 1405 F.C.

feet above average terrain, 284 fect above ground
Address: 1405 Fifth Ave, Zone 1 Phone: Belmont 2-2114 TWX SD 6277
Licensee Marietta Broadcasting Inc (acquired station Aug 19, 1958)
Ownership See Transcontinent stations in "Group Ownership"
Network CBS-TV (primary)
Rep Petry
Color facilities network
Highest hour rate \$900
Video tape Ampex
Executives David C Moore pres, George Whitney, vp & gen mgr, Bill Fox, station mgr & film buyer, Jack Stodelle, local sales mgr; George Stantis, prog dir; Parker H. Jackson, prom mgr; Ray Wilson, news dir, Charles Abel, chief engr
Washington atty: Covington & Burling.
Radio affiliate KFMR-AM-FM
KFMK-TV (granted April 23, 1958; not on

KFMX-TV (granted April 23, 1958; not on air, target date unknown) ch 27, power—129 kw visual, antenna height—640 feet above average terrain, 196 feet above ground, Address: 122 S Robertson Blvd., Los Angeles 48, Calif. Phone. Bradshaw 2-8282 Licensee Sherrill C. Corwin (original owner)

er). Ownership: See Sherrill C. Corwin Stations in "Group Ownership" Sale pending FCC ap-

proval.

Executives Sherrill C Corwin, pres.

Atty Joseph Brenner, Beverly Hills, Calif.

Radio affiliate: KFMX-FM.



THE 17TH ANNUAL NEWS PICTURES OF THE YEAR COMPETITION

IN RECOGNITION OF OUTSTANDING CONTRIBUTION TO THE FIELD OF PHOTOJOURNALISM ACCLAIMS

KFMB-TV. SAN DIEGO NEWSFILM STATION OF THE YEAR 1959

THE NATIONAL PRESS PHOTOGRAPHERS ASSOCIATION SCHOOL OF JOURNALISM, UNIVERSITY OF MISSOURI ENCYCLOPAEDIA BRITANNICA

FROM
1949
RIGHT TO
THIS MOMENT,
KFMB-TV
NEWS IS
STILL FIRST
IN RATINGS
AND
IMPORTANCE

KFMB ®TV SAN DIEGO





A TRANSCONTINENT STATION

CHANNEL 8





TY Stations CONTINUED CALIFORNIA CONTINUED

kFSD-TV (Sept 9, 1953) ch 10, power—214 kw visual, antenna height—750 feet above average terrain, 252 feet above ground
Address P. O Box 628 Phone Congress
2-2421 TWX 6309
Licensee KFSD Inc (acquired station Aug
7, 1957)

7, 1957)
Ownership Weekly Publications Inc (Newsweek Magazine), 46 22%, Fox, Wells and Rogers, 42 55% Fox, Wells and Rogers also have minority interest in Springfield Television Broadcasting Corp (See Springfield TV stations in "Group Ownership", also see "Newspaper Ownership")
Network NBC-TV (primary)
Rep Katz
Color facilities Network, local film, local slides

Color facilities Network, local him, local sildes
Highest hour rate \$1,050.
Video tape RCA
Executives James G. Rogers, pres, William
E Goetz, exec & gen mgr, Jay Grill, vp & gen
sales mgr. Burke Ormsby, prog dir & film
buyer; Kenneth N McClure, prom & pub dir,
Pat Higgins, news dir, LeRoy Bellwood, vp &
chief engr, Joe Wallach, controller
Washington atty Spearman & Roberson.
Radio affiliate KFSD-AM-FM.

**ETV (Tijuana) (Jan 29 1953) ch 6, power—100 kw visual, 50 kw aural, antenna height—1,000 feet above average terrain, 550 feet above ground

Address 7th & Ash, Television Heights, San Diego 1, Calif Phone Belmont 4-8431 TWX SD 6234

Licensee Radio Television S A (original

Licensee Radio Television S A (original owner)
Ownership Emilio Azcarraga, chief owner Network ABC-TV (primary)
Rep Blair Television Assoc
Color facilities network
Highest hour rate \$800
Video tape Ampex (2)
Executives Frank Fouce, pres, Julian M Kaufman, vp gen mgr & film buyer, Harrison W H Eagles, program-promotion mgr, Lionel Van Deerlin, news dir, Felipe Fernandez, chief engr

engr Washington atty Fly, Shuebruk & Gaugine

SAN FRANCISCO, San Francisco County-OAK-LAND, Alameda County (ch. 2+, 4-, 5+, 7-, *9+, 20-, 26-, 32+, 38, 44-

KBAY-TV (granted March 11, 1953; not on air, target date not set) ch. 20, power—151kw visual, antenna height—1,070 feet above average terrain, 370 feet above ground Address: 122 S. Robertson Blvd., Los Angeles 48. Phone Bradshaw 2-8282 Licensee Sherrill C Corwin (original owner)

er).
Ownership' See Sherrill C. Corwin Stations in "Group Ownership"
Executives Sherrill C Corwin, pres
Atty Joseph Brenner, Beverly Hills
Radio affiliate' KBAY-FM.

KGO-TV Translator: K72.1Z Ukiah, Calif, isual, 158 kw aural, antenna height—1210 eet above average terrain, 517 feet above

Address 277 Golden Gate Ave, Zone 2
Phone Underhill 3-0077 TWX SF 147
Licensee American Broadcasting-Paramount
Theatres Inc (original owner)
Ownership See ABC owned stations in
"Group Ownership."
Network ABC-TV (primary).
Rep' Blair-Tv
Highest hour rate \$2 100
Video tape' Ampex (2)
Executives Leonard Goldenson, pres, David
Sacks, gen mgr, Russell Coughlin, coml mgr,
George Rice, prog dir, George Rodman prom
mgr, H N Jacobs, chief engr
Washington atty McKenna & Wilkinson
Radio affiliate KGO-AM-FM

KGO-TV Translator: K72AZ Ukiah, Calif.

Washington atty McKenna & Wilkinson Radio affiliate KGO-AM-FM

KGO-TV Translator: K72AZ Ukiah, Calif, Television Improvement Assn, c/o Paul Hansen, Box 342, Ukiah, Calif, KPIX (December 1948) ch 5, power—100 kw visual, 50 kw aural, antenna height—1140 feet above average terrain, 529 feet above ground Address 2655 Van Ness Ave., Zone 9 Phone Prospect 6-5100 TWX SF 168-U.

Licensee Westinghouse Broadcasting Co (acquired station August, 1954)
Ownership: See Westinghouse Broadcasting Co (acquired station August, 1954)
Ownership: See Westinghouse Broadcasting Co stations in "Group Ownership."
Network CBS-TV (primary)
Rep Television Advertising Representatives Color facilities network, local film.
Highest hour late \$2,100
Video tape Ampex (2).
Executives Donald H. McGannon, pres, Philip G Lasky vp. Louis S Simon, gen mgr, Wm. G Hunefeld Jr., coml mgr, Ray Hubbard, prog dir & film buyer, A H Christensen, prom mgr, Jere Witter, news dir, Thomas T. Ely, chief engr; Robert E Pusey, bus mgr

KPIX Translator: K71AN Boonville, Calif, Anderson Valley Television Inc., Box 525, Boonville, Calif.

*KQED-TV (June 10, 1954) ch 9, power—155 kw visual, 78 kw aural; antenna height—1,210 feet above average terrain, 190 feet above

Address. 525 Fourth St, Zone 7. Phone Sutter 1-8861

Licensee Bay Area Educational Television
Assn (original owner)
Video tape Ampex.
Executives Mortimer Fleishhacker Jr., pres,
James Day, gen mgr., Jonathan C Rice, prog
dir., Robert Katz, film dir., Irving Saraf, asst
film dir., Marianne Goldman, prom & publ dir.,
Gordon Claycombe, dir of development, Robert
J. Nissen, chief engr.

KRON-TV (Nov. 15, 1949) ch 4, power—100 kw visual, 50 kw aural, antenna height—1,310 feet above average terrain, 203 feet above average terrain.

Address 929 Mission St. Zone 19 Phone Garfield 1-1100 TWX SF 283 Licensee Chronicle Pub Co (original own-

Ownership: See Chronicle Publishing Co stations in "Group Ownership." See also "Newspaper Ownership"
Network NBC-TV (primary)
Rep. Peters, Griffin, Woodward
Color facilities' network, local film local live, local slides

local slides

local slides

Highest hour rate \$2,350

Video tape Ampex (2)
Executives Charles Thieriot, pres, Harold
P See, gen mgr A H (Al) Constant, station
mgr, Douglas Elleson, prog dir, James Bentley,
film buyer, A Richard Robertson, prom mgr,
Bill Cothran, news dir, J L Berryhill, chief
engr; William A Morrison, sales mgr
Washington atty Hearne & Spillane
Radio affiliate KRON-FM

RADIO.TV Translators: K70AB Rabbitts

RRON-TY Translators: K70AB Babbitt-Hawthorne, Nev., Mt Grant Tv Booster Service Corp., c/o A. E. Conelly, Hawthorne, Nev; K75AO Point Arena, Calif, Point Arena Television, c/o Mrs. Joan Stommetta, Point Arena, Calif.

KSAN-TV (suspended operation, June 21, 1958 but has not turned in CP) ch. 32; power—16.2kw visual; antenna height—1,090 feet above average terrain, 372 feet above ground.

Address: 1111 Market St, zone 3. Phone Market 1-8171.

Permittee: S. H. Patterson.

Radio affiliate KSAN

Radio affiliate KSAN

RTVU (Oakland) (March 3 1958) ch 2, power—100 kw visual, 50 kw aural, antenna height

-1,118 feet above average terrain, 183 feet
above ground
Address 1 Jack London Sq, Oakland, zone 7
Phone Templebar 4-2000 TWX OAK 340
Licensee San Francisco-Oakland Television
Inc (original owner)
Ownership: William D. Pabst, Ward D Ingrim and Edwin W. Pauley, each 25 005%;
Willet H Brown, 19.79%; Stoddard P Johnston, 4 94%, and Hairy R. Lubcke, 25% Sale
to NBC pending FCC approval
Rep H-R Television
Color facilities network, local film, local
slides

slides
Highest hour rate \$1,200

Highest nour rate \$1,200
Video tape Ampex (2)
Executives Ward D Ingrim, pies & gen
sales mgr, William D Pabst, exec vp, gen mgr
& film buyer, Frank G King, natl sales mgr,
Walt Haris, prod mgr, Joe Constantino sales
prom dir, Leslie A Nichols news dir, Robert
E Arne, chief engr, Don Ailett, dir audience
prom

prom Washington attv Pierson, Ball & Dowd

SAN JOSE, Santa Clara County (ch. 11+, 48, *54,

KNTV (Sept. 12, 1955) ch 11; power—26 3kw visual, 14 2kw aural; antenna height—2,770 feet above average terrain, 291 feet above ground. Address: 645 Park Ave, zone 10 Phone: Cypress 7-5577. TWX SJ 560
Licensee: Standard Radio & Television Co.

Overship: Wholly owned by Sunlite Bakery, which in turn is owned by estate of A. T. Gil-

Illand
Network, ABC-TV (primary).
Rep' Young,
Highest hour rate \$400

Highest hour rate \$400
Color facilities, network,
Executives Allen T Gilliland Jr, vp, Frederic A Naglestad operations mgr & film buyer;
Fran Conrad, national sales mgr, Dan Norton,
local sales mgr, Jack Launer program dir,
Margaret Norton, promotion mgr, Roger Oir,
news dir, Robert A Latham, chief engr
Washington atty: Krieger & Jorgensen,

SAN LUIS OBISPO, San Luis Obispo County (ch.

**May 1953) ch 6; power—15 5kw visual, 8.25kw aural, antenna height—1,260 feet above average terrain, 140 feet above ground. Address: P. O Box 286. Phone: Liberty 3-0920. TWX SZ 58

Licensee. Salinas Valley Broadcasting Co. (acquired station Sept. 1, 1957). Ownership: See John C. Cohan Stations in "Group Ownership" Sale pending FCC approval

"Group Ownership" Sale pending FCC approval
Network: ABC-TV (secondary), CBS-TV (primary), NBC-TV (secondary).
Rep: H-R Television.
Highest hour rate: \$220.
Executives. John C. Cohan, pres; Arthur J.
Hapgood, station mgr; Graham Moore, coml mgr; Orval Brown, program dir; Gary Ferlisi, film buyer; Clark Bradley, promotion mgr;
Charles Mitchell, chief engr.
Washington atty: Dow, Lohnes & Albertson.
Radio affiliate KVEC

SANTA BARBARA, Santa Barbara County (ch. --, 20, 26) KEYT (July 24, 1953) ch 3, power 50 kw

visual, 25 kw aural, antenna height—3,010 feet above average terrain, 201 feet above ground Address 730 Miramonte Drive. Phone Woodland 5-8533 TWX ZB-8898 Licensee Key Television, Inc (acquired station March 27, 1957)

Ownership William F Luton, 38 33%. Nancy Luton, 41 67%. Richard C D Bell through trust, 20%

Network NBC-TV (primary), ABC-TV (secondary), CBS-TV (secondary)

Rep Young Television

Highest hour rate \$450

Color facilities Network

Executives William F Luton, pres Robert C Burris, vp & gen mgr, Mary Ann Casey, film buyer & prog dir, Ruth S Nace, prom mgr, William Huddy, news dir; Paul A Williams, chief engr

chief engr Washington atty. Fly, Shuebruk, Blume &

SANTA CRUZ, Santa Cruz County (ch. 56)

SANTA MARIA, Santa Barbara County (ch. 44)

SANTA PAULA, Ventura County (ch. 16+)

SANTA ROSA, Sonoma County (ch. 50)

STOCKTON, San Joaquin County (ch. 13+, 36, *42, 64)

*42, 64)

***XOVR** (Sacramento) (September 1951) ch 13, power—316 kw visual, 158 kw aural, antenna height—1,180 feet above average terrain, 399 feet above ground Address P O Box 613, Sacramento Phone Hickory 6-6124 TWX SC 239

**Licensee Metropolitan Broadcasting Corp of California (acquired station Feb 3, 1960) Ownership See Metropolitan Broadcasting Stations in "Group Ownership"

Network ABC-TV (primary)
Rep Blair Television Assoc
Color facilities network,
Highest hour rate \$900

Video tape Ampex,
Executives John W Kluge, pres, Glovel Delaney, gen mgr, Pat Cooney, coml mgr, Belno R Lange Jr, operations mgr, Bob Linskey, prom mgi, Richard J Anderson, chief engr

Washington atty Dow, Lohnes & Albeitson

engr Washington atty Dow, Lohnes & Albertson

TULARE, Tulare County (ch. 27+)

UKLAH, Mendocino County (ch. 18)

VISALIA, Tulare County (ch. 43, 49)

WATSONVILLE, Santa Cruz County (ch. 22-)

YREKA CITY, Siskiyou County (ch. 19) YUBA CITY, Sutter County (ch. 52-)

COLORADO

*Non-commercial educational.

ALAMOSA, Alamosa County (ch. 3-, 19+)

BOULDER, Boulder County (ch. *12, 22+) CANON CITY, Fremont County (ch. 36)

COLORADO SPRINGS, El Paso County (ch. 11, 13, *17+, 23+)

13, *17+, 23+)

KKTV (Pueblo) (Dec. 7, 1952) ch 11, power 371 kw visual antenna height—1,760 feet above average terrain, 197 fcet above ground (CP for power—851 kw visual, antenna height—2,380 feet above average terrain, 351 fcet above ground)

Address P O Box 1078, Colorado Spiings Phone Melrose 4-2841 TWX Sp 581

Licensee TV Colorado Inc (original owner) Ownership James D Russell, 23%, Betty Z Russell, 27%, Gifford Phillips, 50% Mr Philips owns KGHF Pueblo, Colo and Mi Russell owns interest in KFMH (FM) Colorado Springs

Network CBS-TV (primary).

Rep Bolling

Springs
Network CBS-TV (primary).
Rep Bolling
Color facilities network,
Highest hour rate \$275
Executives James D Russell, pres gen mgr
& film buyer, Robert D. Ellis, vp, sales mgr &
film buyer, Jack Canterbury, creative prod dir;
Carl Pehlman prog dir & film dir, Hal Kennedy, prom mgr & news dir, Chester Wallack,
engineering dir
Washington atty Hogan & Hartson
Radio affiliate KFMH (FM).

KETTY Translator: K73AR Sonris Segundo

KKTV Translator: K73AB Sopris, Segundo, Valdez and Starkville, Colo. H. L. Corley, 108 N Maple St., Trinidad, Colo.

HAMILTON-LANDIS

& ASSOCIATES, Inc.
NATIONWIDE MEDIA BROKERS
WASHINGTON, D. C., CHICAGO, DALLAS,
SAN FRANCISCO

SELL MORE

RADIO & TELEVISION STATIONS IN THE SOUTHWEST—NEAREST OFFICE IS— 1511 BRYAN ST., DALLAS 1 RIVERSIDE 8-1175

KRDO-TV (Sept 21, 1953) ch 13 power—759 kw visual, antenna height—2,080 feet above average terrain, 153 feet above ground Address 399 S Eighth Phone Melrose 2-1515 TWX CU 8423

Licensee Pikes Peak Broadcasting Co (acquired station Dec 1, 1954)
Ownership Harry C. Hoth and son, Harry W Hoth Jr. and wife, 53 9%, estate of William J. Gregory, 421% and others.

Network ABC-TV (primary)
Rep Branham
Color facilities network
Highest hour rate \$250
Executives Ilarry W Hoth Jr pres & gen mgr, Jay E Gardner tv station mgr & film buyer, Heyward Siddons piog dir, Lairy Pearson, news dir, Heibelt Schubarth, chief engr Washington atty George O Sution Radio affiliate KRDO

CPAIG. Moffat County (ch. 19)

CRAIG, Moffat County (ch. 19) DELTA, Delta County (ch. 24-)

DENVER, Denver County (ch. 2, 4-, *6-, 7, 9-, 20.26+)

KBTV (Oct 12, 1952) ch 9 power—282 kw visual, 144 kw aural, antenna height—950 feet above average terrain, 273 feet above ground Address 1089 Bannock St, zone 17 Phone Amherst 6-3601 TWX DN 463 Licensee TV Denver Inc (acquired station May 1955)

Licensee TV Denver Inc (acquired station May 1955)

Ownership. Webb & Knapp Inc, 50%, and John C Mullins, 50%

Network ABC-TV (primary)
Rep Peters, Griffin Woodward
Highest hour late \$800
Video tape RCA
Executives John C Mullins pres loseph Herold, gen mgi. Gil Lee asst to station mgr, Mann Reed prog dir & film huver, Hal Tatt prom mgr Mann Reed, news dir James Butts, chief engr
Washington atty Haley, Wollenberg & Bader

KBTV Translator: K75 Leadville, Colo. Peo-

KBTV Translator: k75 Leadville, Colo P ples Tv Inc c/o Gordon Furman, Box Leadville

KLZ-TV (Nov 1, 1953) ch 7, power—269 kw visual antenna height—1 010 feet above average terrain 285 feet above glound Address 131 Speer Blvd Phone Main 3-4271 TWX DN 302

Addiess 131 Speer Blvd Phone Main 3-4271 TWX DN 302
Licensee Aladdin Broadcasting Corp (acquired station July 15, 1954)
Ownership: See Time Inc. Stations in "Group Ownership." Also see "Newspaper Ownership."
Network CBS-TV (primary)
Rep Katz
Color facilities network
Highest hour rate \$900
Video tape Ampex (2)
Executives Hugh B Terry pres & gen mgr, Clayton H Brace, asst to pres & film buyer, Jack Tipton station mgr & dir of sales, Paul Blue, prog dir Robert A Hart Jr, local sales mgr, Jimm Senney prom mgr James Bennett, news dir, Eugene Jenkins, chief engr
Washington atty Pierson, Ball & Doud Radio affiliate KLZ.

TTT Translator: K72BC Leadville, Colo.

KLZ-TV Translator: K72BC Leadville, Ceople's Tv Inc., c/o Gordon Furman Box Leadville

ROA-TV (Dec. 24, 1953) ch 4: power—100kw visual, 50kw aural, antenna height—1,444 feet above average terrain, 833 feet above ground Addiess P O Box 5012 Terminal Annex, zone 17 Phone Cherry 4-4141 TWX DN 207 Licensee. Metropolitan Television Co, (original owner)

nal owner)

Ownership Bob Hope 125%, Wliliam Grant 59%, James L Saphiei, 5%, Thomas P Campbell, 4%. Hendrie & Bolthoff Co, 155%, Arnold B Gurtlei Ji, 3%, Quigg Newton, 34% and

B Gurtler Jr, 3%, Quigg Newton, 34% and others
Network: NBC-TV (primary).
Rep: NBC Spot Sales
Highest hour rate \$850
Color facilities network.
Video tape: Ampex.
Executives. William Grant, pres & gen mgr;
Ralph Radetsky, gen mgr, Dick Harris, sales mgr, Heyward Siddons, program dir & film buyer; Si Palmer, program coordinator;
Dean Faulkner, promotion mgr; John Henry, news & special events dir; Sid Davidson, dir of engincering
Washington atty: McKenna & Wilkinson
Radio affiliate: KOA.

KOA-TV Translator: K78AG Leadville. Colo

KOA-TV Translator: K78AG Leadville, Colo People's Tv Inc., c/o Gordon Furman, Box 44, Leadville, Colo

Leadville, Colo
**KRMA-TV (noncommercial educational)
(Jan 30, 1956) ch *6; power--15 5kw visual,
8 51kw aural, antenna huight--880 feet above
average terrain, 210 feet above ground
Address 13th and Glenarm Sts Phone
Acoma 2-4561
Licensee School District No 1, City and
County of Denver (original owner).
Video tape Ampex
Executives' Howard L Johnson, exec dir;
James W. Case, operations & program dir;
John G Cullen, chief engr.
Washington atty. Krieger & Jorgensen.
**TVB (July 18, 1952) ch 2; power--100 kw

**ETVR (July 18, 1952) ch 2; power—100 kw visual, 501 kw aural, antenna height—780 feet above average terrain, 201 feet above ground

Address: 550 Lincoln St, zone 3. Phone Keystone 4-8281 TWX DN 367

Licensee Gotham Broadcasting Corp (acquired station May 1960)

Ownership' See J Elroy McCaw Stations in "Group Ownership" Rep Young Tv

"Group Ownership
Rep Young Tv
Highest hour rate \$500
Video tape Ampex.
Executives J Elioy McCaw pres, James T
Brennan, gen mgr Ralph H Davison Jr, station mgr & coml mgr, Brad Robinson piog dir,
James T Brennan film buver Len Bermon,
prom mgr, Tony Larson, news dir Lester J
Dunn, chief engr
Washington atty Loucks Zias & Jansky

FTUR Translator: K824G Laramie, Wyo.

KTVR Translator: K82AG Laiamie Wyo Albany Electionics Inc., Box 23, Laramie, Wyo.

DURANGO, LaPlata County (ch. 6+, 15)

FORT COLLINS, Larimer County (ch. 44+)

FORT MORGAN, Morgan County (ch. 15+)

GRAND JUNCTION, Mesa County (ch. 5-, 21+)

KREX-TV (May 22, 1951) ch 5 power— 129 kw visual 646 kw aural, antenna height— minus 10 feet above average terrain 343 feet

Address P O Box 30 Phone Chapel 2-1000. TWX GJ 8122 Licensee Western Slope Broadcasting Co

Licensee Western Stope
(original owner)
Ownership See Rex G Howell Stations in
"Group Ownership."
Network ABC-TV (secondary), CBS-TV
(primary), NBC-TV (secondary)

Network ABC-TV (secondary), CDS-TV (primary), NBC-TV (secondary)
Rep Holman
Color fac lities network
Highest hour rate \$175
Executives Rex Howell pies & gen mgi, Bob McMahan, coml mgr, Tv Stations Inc, film buyer, Bill Cleary, news dir, Jim Mever, chief engi
Washington atty Miller & Schroeder
Radio affiliate KREX-AM-FM

GREELEY, Weld County (ch. 50)


LA JUNTA, Otero County (ch. 24)

LAMAR, Prowers County (ch. 12-, 18-)

LEADVILLE, Lake County (ch. 14+)

LONGMONT, Boulder County (ch. 32)

LOVELAND, Larimer County (ch. 38)



Ty Stations CONTINUED COLORADO CONTINUED

MONTROSE, Montrose County (ch. 10+, 18)

KREY-TV (Aug. 26, 1956) ch 10, power—
0.617 kw visual, 0 308 kw aural, antenna height
—80 feet above average terrain 112 feet above
ground
Addiess P O Box 120 Phone. Cherry
9-3011

9-3011 Licensee Black Canon Broadcasting Co (acquired station Jan 15, 1959) Ownership See Rex G Howell Stations in

Ownership See Rex G Howell Stations in Group Ownership"
Network ABC-TV (secondary), CBS-TV (pilmaiy), NBC-TV (secondary)
Rep Hal Holman, John McQuire.
Color facilities: network.
Highest hour rate \$75
Executives Rex G Howell, pres & gen mgr,
Carl Q Anderson, coml mgr, prog dir film buyer & chief engr; Frank Bell, prom nigr
Washington atty Millei & Schroeder

PUEBLO, Pueblo County (ch. 5, *8, 28+, 34-)

ROSJ-TV (June 13, 1953) ch. 5; power—13 5kw visual, 6 76kw auial; antenna height—400 fcet above average terrain, 470 feet above ground (CP for 100kw visual, antenna height 1,040 fcet above average terrain, 699 feet above ground).

Addiess Big Hill Phone Lincoln 4-5782. Licensee Star Broadcasting Co. (acquired station July 1955)

Ownership Bankers Life & Casualty Co, 100%

o ep Meeker. eecutives Jim Croll, mgr, Ken Renfiow,

chief engr Washington atty Koteen & Burt Radio affiliate KCSJ

KCSJ-TV Translators: K80 \ A Center Colo Central Tv Assn, c/o C l Henrie, Center, Colo; K71AH Salida, Colo Salida Tv Translator Assn, Box 325 Salida, Colo; K70AJ Sopris, Segundo, Valdez and Starkville, Colo, H L Corley, 108 N. Maple St., Trinidad, Colo. KKTV (see Colorado Springs)

SALIDA, Chaffee County (ch. 25)

STERLING, Logan County (ch. 3, 25-)

**MQL-TV (not on the air; granted June 4 1958, target date unknown) ch. 3; power—28.2 kw visual; antenna height—770 feet above average terrain, 605 feet above ground. Addiess c/o KHOL-TV Holdrege, Neb. Permittee: Bi-States Co Ownership: See Bi-States Stations in "Group Owneiship"

Ownership Washington atty Fisher Wavland, Duvall & Southmayd

TRINIDAD, Las Animas County (ch. 21-)

WALSENBURG, Huerfano County (ch. 30-)

CONNECTICUT

*Non-commercial educational

BRIDGEPORT, Fairfield County (ch. 43-, 49-,

*WCTB (not on air, taiget date unknown) ch *71, power—220 kw visual; antenna height 610 feet above average terrain, 492 feet above

Address: Commissioner of Public Works,

Permittee Connecticut State Board of Edu-

WICC-TV (Maich 1953) ch 43, power— 18.2kw visual, 92kw aural, antenna height— 700 feet above average terrain, 470 feet above

700 feet above average terrain, 470 feet above ground
Address: P. O Box 9140, zone 1 Phone. Amherst 8-1601. TWX 366
Licensee Bridgeport Broadcasting Co (acquired station February 1959).
Ownership. Connecticut-New York Bioadcasters Inc. (Kenneth M Cooper, 49 13%, John A. Hill 21 34%).
Network ABC-TV (pilmary)
Rep Young
Highest hour rate \$100
Executives: Kenneth M Cooper, pres & gen mgr, John E. Metts, vp, Hairy Downie, program dir; William Coddaire, film buyer, Elizabeth Piokop, promotion mgr, Elliott W. Whalen, news dir; Russell Adams, chief engr.
Washington atty Cohn & Marks
Radio affiliate WICC, WJZZ (FM)



PAGE A-30 • 1960 BROADCASTING YEARBOOK

HARTFORD, Hartford County (ch. 3+, 18-, *24)

*WEDH (not on air, granted Jan. 29, 1953; target date unknown) ch. *24; power—235kw visual; antenna height—780 feet above average terrain, 99 feet above ground.
Address. c/o Commissioner of Public Works, Hartford
Permittee Connecticut State Board of Education

cation.

cation.

WHCT (Jan 24, 1959) ch 18; power—158 kw visual; antenna height—640 feet above average terrain, 291 feet above ground Address Asylum St, zone 5 Phone Jackson 5-2611

Licensee Hartford Phonevision Co. (acquired station, June 1960)

Ownership See RKO General Stations in "Group Ownership"
Rep Young Tv Highest hour rate \$400

Executives Tom F O'Neil, pres, Edward D Taddei, gen mgi; C Donald Woodman Ji film mgr, Lillian Hackman, controller Washington atty Pierson, Ball & Dowd WHNB-TV (See New Britain).

WHNB-TV (See New Britain).

WTIC-TV (Sept 23, 1957) ch 3, power— 100kw visual, 50kw aural, antenna height— 910 feet above average terrain, 542 feet above

910 feet above average terrain, 542 feet above ground
Address 26 Grove St zone 15 Phone Jackson 5-0801. TWX Hfd 372
Licensee Travelers Broadcasting Service Corp (original owner).
Ownership. Travelers Insurance Co.
Network CBS-TV (primary)
Rep Harrington, Righter & Paisons.
Highest hour rate \$1,600.
Color facilities network.
Video tape Ampex
Executives Paul W. Morency, pres; Walter
C Johnson vp & gen mgr; Irwin C Cowper, vp, sales, Leonard J Patricelli, vp, programs; Eugene J. Muriaty, promotion mgr; N. Thomas Eaton, news dir, Harold A. Dorschug, dir of engineer ng
Washington atty Kiikland, Ellis, Hodson, Chaffetz & Masters
Radio affiliate WTIC-AM-FM

MERIDEN, New Haven County (ch. 65-)

NEW BRITAIN, Hartford County (ch. 30-+)

WHNB-TV (Feb 11, 1953) ch 30, power— 191 kw visual 102 kw auial, antenna height— 971 feet above average terrain, 548 feet above ground

971 feet above average terrain, 548 feet above ground
Address 1422 New Britain Ave Phone Adams 3-8551 TWX CTT 7275-02
Litensee Connecticut Television Inc (acquired station Nov 21, 1959).
Ownership Owned jointly by Transcontinental Properties Inc and H. & E. Balaban Inc Springfield Television Broadcasting Corp (WWLP [TV] Springfield, Mass) holds option to puichase one-third for Transcontinental and Balaban holdings, see under those names in "Group Ownership."
Network NBC-TV (primary).
Rep NBC Spot Sales
Color facilities network
Highest hour rate \$700
Executives Herbert Scheftel, pres, Alfred Burger, see Elmer Balaban, treas, Robert W. Bray, gen mgr & asst seev, Raymond Petrofsky, controller & asst treas, Jack Fox, coml mgr & sales dir, Philip Corvo, prog dir, Philip B Hale film buver, Howard Wry prom mgr, Harvey Olson, news dir, Thomas Doody, chief engr

engr Washington atty McKenna & Wilkinson

NEW HAVEN, New Haven County (ch. 8+, 59+)

WELL-TV (not on air; granted June 24, 1953; target date unknown) ch 59, power—195kw visual, antenna height—560 feet above average terrain, 334 feet above ground.

Address: 221 Orange St.
Permittee Connecticut Radio Foundation Ownership: Richard W Davis, 3005%; Rudy Frank, 388%; Edwin Schweitzer, 7.12%, and others.

Radio affiliate WELI

WNHC-TV (June 15 1948) ch 8 power— 316 kw visual, 158 kw aural, antenna height— 720 feet above average terrain, 326 feet above ground

ground
Address 135 College St. zone 10 Phone
Spruce 7-3611 TWX NH 57
Licensee Triangle Publications Inc (Radio
& Tv Division) (acquired station Aug 28,
1956).
Ownership See Triangle Stations in "Groun
Ownership" and see "Newspapei Ownership"
Network ABC-TV (primary)
Rep Blair-Tv
Color facilities network, local live, local
slides

slides
Highest hour rate \$1500
Video tape: Ampex (2)
Executives: Roger W. Clipp, vp & gen mgr,
Howard W. Maschmeier, gen mgr (WNHC-TV); John F. Cundiff, sales mgr, James
Kovach, prog dir, Howard W. Wessenbeig,
chief engr
Washington atty: Lyon, Wilner & Bergson
Radio affiliate WNHC-AM-FM.

NEW LONDON, New London County (ch. 26+.

WNLC-TV (not on air; target date unknown) ch. 26, power—19.1kw visual; antenna height—700 feet above average teirain, 468 feet above

Address 281 State St. Phone Gibson 2-4365, Licensee Thames Broadcasting Corp.

Ownership. Roderick L. Morey and family, 100% Executives: Gerald J. Morey, pres Washington atty Dow, Lohnes & Albertson. Radio affiliate. WNLC.

NORWALK (see STAMFORD)

NORWICH, New London County (ch. 57+, *63-)

*WCTN (not on air, target date unknown; granted Jan 29, 1953) ch. *63; power—215kw visual, antenna height—590 feet above average terrain, 520 feet above ground.

Address Commissioner of Public Works,

Hartford

Permittee Connecticut State Board of Education.

STAMFORD-NORWALK, Fairfield County (ch.

WATR-TV (Sept. 1953) ch 53, power—24 5 kw visual, 12 5 kw aural, antenna height—770 feet above average terrain, 120 feet above ground
Address 440 Meadow St Phone Plaza 5-1121
TWX 195
Licenses WARD

TWX 195
Licensee WATR Inc (original owner)
Ownership Harold and Lillian Thomas,
99 5%, B J Zucker, 0 5% Mr Thomas also
owns WNAB Bridgeport
Network ABC-TV (primary)
Rep Masla
Highest hour rate \$200
Executives Harold Thomas, pres; Sam
Elman, gen mgr & coml mgr, Astrid Curtis
film buyer & prog dir, Andrew Toross, chief
engr

engr Washington atty Pierson Ball & Dowd Radio affiliate WATR-AM-FM.

DELAWARE

*Non-commercial educational

DOVER, Kent County (ch. 40)

WILMINGTON, New Castle County (ch. 12, *59-, 83+)

DISTRICT OF COLUMBIA

*Non-commercial educational

WASHINGTON, D. C. (ch. 4—, 5—, 7+, 9, 14—,

20+,*26-,50-)

WMAL-TV (Oct 3, 1917) ch 7, power—316 kw visual 1585 kw aural, antenna height—500 feet above average terrain, 398 feet above ground

Address: 4461 Connecticut Ave NW, zone 8 none Kellogg 7-1100 TWX 50 Licensee Evening Star Broadcasting Co

Licensee Evening Star Broadcasting Co (original owner)
Ownership See Evening Star stations in "Group Ownership" Also see "Newspaper Ownership"
Network ABC-TV (primary)
Rep H-R Television
Highest hour rate \$1,750
Executives John W Thompson Ji, pres, Frederick S Houwink, gen mgr. Neal J Edwards, coml mgr; Theodore N. McDowell, prog mgr & film buyer; Dick Richmond, news dir; E Haywood Meeks, prom mgr, Allan T. Powley, chief engr

lev, chief engr Washington atty: Hogan & Hartson, Radio affiliate WMAL-AM-FM

Radio affiliate WMAL-AM-FM

WMAL-TV Translator: W80AB Frostburg,
Md, Frostburg Community Tv Inc., c/o Kenneth L. Close, 10 High St., Frostburg.

WOOK-TV (not on air, granted Feb 24, 1954 target date unknown) ch 14; power—275kw visital antenna height—330 feet above average terrain 337 feet above ground Address Eighth & Eye Sts N W.
Permittee United Broadcasting Co. Ownership See United Broadcasting Co. Stations in "Group Ownershin"

Washington attv. Cohn & Marks.
Radio affiliate. WOOK, WFAN (FM).

WRC.TV (June 27, 1947) ch. 4; power—100

wRC-TV (June 27, 1947) ch. 4; power—100 kw visual 50 kw aural, antenna height—570 feet above average teirain, 4579 feet above

Address 4001 Nebraska Ave N.W., zone 16. Phone Emerson 2-4000 TWX WA 89 Licensee National Broadcasting Co (original owner)

Licensee National Broadcasting Co (original owners)
Ownership See NBC Owned Stations in "Group Ownership" Sale to RKO General Inc. pending FCC approval
Network NBC-TV (primary)
Rep NBC Spot Sales
Color facilities network, local film, local live, local slides
Highest hour rate \$1,250
Executives Robert W. Sarnoff, chmn of board, Peter B Kennev, sta mgr; Tom Paro, dir of sales, Weston J. Harris, prog dir; Ralph R. McCawley, adv & prom mgr; Cassius Keller, news mgr, Lefferts A McClelland, operations dir
Washington atty Howard Monderer

Washington atty Howard Monderer Radio affiliate WRC-AM-FM WTOP-TV (Jan 16, 1949) ch. 9; power— 316 kw visual, 174 kw aural; antenna height—

530 feet above average terrain, 373 feet above ground
Address' 40th & Brandywine Sts N.W., zone 16 Phone Emerson 2-9300 TWX WA 63.
Licensee Washington Post Co. (acquired station June, 1950).
Ownership See Washington Post Stations in "Group Ownership." Also see "Newspaper Ownership."
Network CBS-TV (primary)
Rep: CBS Television Spot Sales
Color facilities network, local film, local slides

Color facilities network, local film, local sildes
Highest hour rate: \$1,800.
Video tape: RCA.
John S Hayes, pres, Washington Post Broadcast Div; George F Hartford, vp & gen mgr, Robert A J. Bordley, gen sales mgr, Jim Silman, dir of prog & film buyer, Robert M Adams, prom dir, Edward F Ryan, gen mgr of news and public affairs, Clyde Hunt, vp in charge of eng. Wash. Post Bcst. Div, Donald Cooper, chief engr.
Washington atty: Covington & Burling.
Radio affiliate WTOP-AM-FM

WTOP-TV Translators: W78AA Frostburg, Md, Frostburg Community Tv Inc., c/o Kenneth L. Close, 10 High St., Frostburg, Md.; W81AC Paw Paw-Levels, W Va, Panhandle Television Corp. of West Virginia, c/o John H Kesler, Paw Paw, W. Va

INTERESTED IN BUYING OR SELLING ONE OF THE 9 FM 6 AM

STATIONS' OPERATING IN

DISTRICT of COLUMBIA CONTACT THE NEAREST OFFICE OF-HAMILTUN - LANIJIS

& Associates, Inc.-Nationwide Brokers THE NEAREST OFFICE TO DISTRICT OF COLUMBIA IS-

1737 De Sales St., N.W., Washington, D. C. EX 3-3456

*As of August 1, 1960

WTTG (Jan. 1, 1947) ch 5, power—100 kw visual, 50 kw aural, antenna height—500 feet above average terrain, 542 feet above

ground
Address 10th fl, Raleigh Hotel, zone 4.
Phone Sterling 3-5300 TWX WA 496.
Licensee Metropolitan Broadcasting Corp.
(acquired station Sept. 16, 1955).
Ownership See Metropolitan Broadcasting
Corp. Stations in "Group Ownership."
Rep Peters, Griffin, Woodward
Color facilities. network, local film, local
slides

slides
Highest hour rate \$2,000
Video tape Ampex (2)
Executives John W Kluge, pies, John E
McArdle gen mgr, Ellis I Shook, production
mgr, Symon B Cowles, promotion & publicity
dir Malcolm M Burleson, chief engr
Washington atty Dow, Lohnes & Albertson

wasnington atty Dow, Lonnes & Albertson WTTG Translators: W76AA Frostburg, La-Vale and Cresaptown, Md, Frostburg Community Tv Inc, ./o Kenneth L Close, 10 High St., Frostburg, Md, W74AD Paw Paw-Levels. W. Va, Panhandle Television Corp. of West Virginia, c/o John H Kesler, Paw Paw, W Va.

FLORIDA

*Non-commercial educational.

BELLE GLADE, Palm Beach County (ch. 27+)

BRADENTON, Manatee County (ch. 28-)

CLEARWATER, Pinellas County (ch. 32+, 50)

WFTV (not on air, target date not announced) ch 32, power—9 33 kw visual, antenna height—280 feet above average terrain, 300

na height—280 feet above average terrain, 300 feet above ground
Permittee West Coast Telecasting Corp
Ownership Bruce Taylor, Chailes C Sterno,
George E Reynolds Jr., each 10%, Marc J.
Robinson Jr., 5% and others

DAYTONA BEACH, Volusia County (ch. 2-, 53)

WESH-TV (Orlando) (May 29, 1956) ch 2, power—100 kw visual, 60 kw aural; antenna height—940 feet above average terrain, 998 feet above ground.

Address P. O. Box 1712, Daytona Beach Phone: Clinton 3-6591.

Licensee. Telrad Inc. (acquired station April 1956)

1956)
Ownership. See John H. Perry Stations in "Group Ownership." Also see "Newspaper Ownership."
Network NBC-TV (primary).
Rep Avery-Knodel
Highest hour rate \$500
Color facilities network.

Color facilities: network,
Executives: John H Perry Jr, pres; Thomas
S. Gilchrist Jr, vp & gen mgr, Walter M
Stiouse, sta mgr (Orlando), Charles W Rogers,
coml mgr, Dan Joiner, prog dil & prom mgr,
Betty Langdon, film buyer, Beecher Havford,
dir of enginering
Washington atty Dempsev & Koplovitz
Radio affiliate: WNDB-AM-FM.

DE LAND, Volusia County (ch. 44+)

FORT LAUDERDALE, Broward County (ch. 17--,

WITV (suspended operation, but has not returned construction permit) ch 17 power—204kw visual, antenna height—730 feet above average terrain, 752 feet above ground Address 5500 Hallandale Rd Permittee Gerico Investment Co Ownership Russell E Lowell, Mortimer W Loewi and others.

FORT MYERS, Lee County (ch. 11+)

WINK-TV (Maich, 1954) ch 11, power—616 kw visual, 35 kw aural, antenna height—320 feet above average terrain, 346 feet above ground

ground
Address P. O Box 1072. Phone Edison
4-1131. TWX 482
Licensee Ft Myers Broadcasting Co (original owner)
Ownership Arthur B McBride Jr. 50%,
Edward J McBride, 50%
Network ABC-TV (secondary), CBS-TV

(primary) Rep Forjoe

Rep Forjoe
Highest hour rate \$165
Executives. Edward McBride pies \ J

Bauer, gen mgr & coml mgr, Frank Nodine, prog dir & film buyer, Chuck Miller piom mgr; Vernon Lundquist, news dir, Bob Bachman, chief engr Washington atty Dempsey & Koplovitz Radio affliate WINK

FORT PIERCE, Saint Lucie County (ch. 19)

WTVI (not on the air: granted April 19, 1955, target date Sept 15, 1960) ch 19, power—178 kw visual antenna height—438 feet above average teirain, 436 feet above ground CP for 237 kw visual, 129 kw aural Address' Signal Hill, Rt 2. Permittee Gene T Dyer.
Network ABC-TV; CBS-TV
Ownersh p. Mr Dyer's wife, Evelyn, owns 10% of WGES Chicago
Executives Gene T Dyer, senior exec; J. Patrick Beacom, exec mgr, Les Combs, stamgr, Ken Sanders, prom mgi, Joseph Stielanski, chief cngr
Washington atty Haley, Wollenberg & Bader.

Washington atty Haley, Wollenberg & Bader.

GAINESVILLE, Alachua County (ch. *5-, 20+)

*WUFT (Nov. 10, 1958) ch. *5; power—13 8 kw visual, 7 4kw aural; antenna height—480 feet above average terrain, 651 feet above

ground.
Address University of Florida. Phone:
Franklin 6-3261, Ext. 328
Licensee: University of Florida (original

owner)
Video tspe: Ampex
Washington atty Krieger & Jorgensen
Radio affiliate WRUF-AM-FM

JACKSONVILLE, Duval County (ch. 4+, *7, 12-,

WFGA-TV (Sept 1, 1957) ch. 12 power—316 kw vijual, 158 kw aural, antenna height—940 feet above average terrain, 996 feet above

Address 1070 E Adams St zone 2 Phone Elgin 6-3581. TWX JK 362
Licenser Florida-Georgia Television Co.

Licenser Florida-Georgia Television Co. (original owner)
Ownership Alexander Brest, 25 5%, Harold S Cohn, 19% Wometco Enterprises Inc., 47 5% Mr. Cohn also owns WRHC Jacksonville Also, see Wometco Enterprises Stations in "Group Ownership"
Network: ABC-TV (secondary), NBC-TV (primary)

in "Group Ownership"
Network: ABC-TV (secondary), NBC-TV (primary)
Rep Pcters, Griffin, Wodoward
Color facilities network, local film, local
live, local slides
Highest hour rate \$750.
Video tape Ampex (2)
Executives Alexander Brest, pres; Jesse H.
Cripe, vp & gen mgr, Ralph W. Nimmons, gen
sales mgr, Rusty Bruton, prog & prod mgr;
Jesse H Cripe, film buyer, Andy Amyx, prom
mgr, Harold Baker, news dir; Bill Walker, natl
sales mgr, Harry Wingfield, chief engr
Washington atty Koteen & Burt
Radio affiliate WRHC
*WJCT (Sept 10, 1958) ch 7; power—13 8
kw visual, 6 9 kw aural, antenna height—840
feet above average terrain, 996 feet above
ground.
Addres, 1070 E Adams St, zone 2. Phone.
Elgin 5-6421
Licensee Educational Television Inc (original owner).
Execut yes Dr. William Kenneth Cumming,
gen mgr & prog dir lames Dryden vold dir

Execut ves Dr. William Kenneth Cumming, gen mgr & prog dir, James Dryden, prod dir, Henry Hoche, film dir; Al Peck, chief engr



FIRST WITH VIDEOTAPE

IN SOUTH FLORIDA



SCORES AGAIN WITH TOP ENTERTAINMENT **AND NEWS**

from 5 pm to 7 pm Monday thru Friday



GABRIEL HEATTER

One of America's favorite newscasters

Superman 5:00 pm People's Choice 5:30 pm Gabriel Heatter.....6:00 pm Pete Smith Specialty 6:15 pm The Californians....6:30 pm

AND Channel 10 offers the most complete facilities for selling your products 1) Popular local personalities; 2) Finest film facilities, 3) Two complete Videotape* units - studio and remote available for commercial production. It all adds up to more viewers per advertising dollar.

*T.M. Ampex Corp.



PUBLIC SERVICE TELEVISION, INC. ■ ABC NETWORK

Nationally represented by EDWARD PETRY CO., INC.

Ty Stations CONTINUED

FLORIDA CONTINUED

wjxt (Sept 16, 1949) ch 4, power—100 kw visual, 70 kw aural, antenna height—930 feet above average terrain, 996 feet above ground Address P O Box 5187 Phone Exbrook 8-0501

Address P O Box 5187 Phone Exbrook 8-0501

Licensee Washington Post Co (acquired station Feb 23, 1953)
Ownership: See Washington Post Stations in "Group Ownership." Also see "Newspaper Ownership."
Network CBS-TV (primary)
Rep CBS-TV Spot Sales
Color facilities network
Highest hour rate \$850
Video tape RCA
Executives John S Hayes, pres, Washington Post Broadcast Div, Glenn Maishall Jr., pres WJXT & gen mgr; Dave Booher, coml mgr, Leonard Mosby, prog dir & film buyer Tom Mahaffey, prom mgr, William Grove, news dir, Ernest Vordermark, chief engr Washington atty' Covington & Burling

KEY WEST Manna County (2) 141 201

KEY WEST, Monroe County (ch. 14+, 20)

LAKE CITY, Columbia County (ch. 33+)

LAKELAND, Polk County (ch. 16+, 22+)

LAKE WALES, Polk County (ch. 14)

LEESBURG, Lake County (ch. 26-)

MARIANNA, Jackson County (ch. 17+)

MELBOURNE, Brevard County (ch. 37—)

MIAMI, Dade County (ch. *2, 4, 6, 7-, 10+, 23-, 33)

WCKT (July 29, 1956) ch 7; power—316 kw visual, 158 kw aural, antenna height—950 feet above average teriain, 991 feet above ground

feet above average teriain, 991 feet above ground
Address P O Box 38-M Phone Plaza 1-6692 TWX MM177.

Licensee Biscayne Television Corp (original owner) Initial decision pends by Special Hearing Evaminer to set aside 1956 grant and to hold further pioceedings)
Ownership Niles Trammell, 15%; Cox interests, 42.5%, Knight interests, 42.5%, Mr Trammell is former NBC president. Cox stockholders James M Cox Jr, 29%, J Leonard Reinsch, 5%; D. J. Mahoney, 5%; James M LeGate, 3.5%; Milton C. Scott, 3.5%, Knight stockholders: John S Knight, 17.5%; James L Knight, 10%; Lee Hills, 5%; Owen F. Uridge 5%; C. Blake McDowell, 5%. For Cox interests see James M Cox Stations in "Group Ownership." For Knight interests see Knight Stations in "Group Ownership." Also see "Newspaper Ownership."
Network NBC-TV (primary)
Rep NBC Spot Sales
Color facilities network local film, local slides
Highest hour rate \$1250

Rep ABC Spot Sales
Color facilities network local film, local slides
Highest hour rate \$1 250
Executives Niles Trammell, pres, Charles
Kelly, station mgr, Robert Fidlar, coml mgr,
James Campbell, local sales mgr, Gene Walz,
prog du, Frank Struzzieri, film buyer Don
Fischer, prom mgr, Gene Stiul, news dir, Robert Paasch, chief engr
Radio affiliate WCKR-AM-FM
WGBS-TV (suspended operation but has not turned in construction permit) ch 23, power—
186kw visual; antenna height—920 feet above average terrain.
Address c/o WGBS, 1605 Biscayne Blvd
Peimittee Storer Broadcasting Co
Ownership See Storer Broadcasting Co Stations in "Group Ownership" Also see "Newspaper Ownership."
Radio affiliate WGBS-AM-FM.
WIBW-TV (not on air granted July 14, 1960) ch 10 L B Wilson Inc (see WPST-TV below)
WPST-TV (Aug 2, 1957) ch 10, power—316

WLBW-TV (not on air granted July 14, 1960) ch 10 L B Wilson Inc (see WPST-TV below)

WPST-TV (Aug 2, 1957) ch 10, power—316 kw visual, 195 kw aural, antenna height—32 6 teet above average teriain, 972 9 feet above ground

Address 2075 Biscayne Blvd Phone Franklin 1-6501 TWX MM 289

Licensee Public Service Television Inc (original owner) (FCC revoked grant eff Sept 30, 1960, and issued new permit to 1. B Wilson Inc.), appeal has been filed in court and a stav requested of the FCC)

Ownership: National Airlines Inc., 100%

Network ABC-TV (pitmary)

Rep Petry

Color facilities network

Highest hour rate \$900

Video tape Ampex (2)

Executives George T Baker, pres, Walter Koessler gen ingl. Robert Hanna, natl sales mgr, Jack Allen, ietail sales mgr, Eleanoi L Laisen piog dir John Murphy, film buyer Nat Tashman, prom mgr, Bill Bayer, news dir Jack Barry, operations dir, Bill Needs chief engr

Washington atty Norman Jorgensen

*WTHS-TV (Aug 12, 1955) ch. *2, power—43 6 kw visual, antenna height—670 feet above average teriain, 724 feet above ground.

Address: 275 N.W. Second St., zone 41 Phone Franklin 4-7281

Licensee Board of Public Instruction of Dade County (original owner).

Video tape Ampex.

Washington atty Krieger & Jorgensen Radio affiliate: WTHS-FM



DAYTIME AUDIENCE Survey after survey proves

WDBO-TV A DOMINANT FIRS

in Central Florida!

OVER average NIGHTTIME AUDIENCE



BLAIR TVA has more FACTS I

WTVJ (March 21, 1949) ch 4, power—100 kw visual, 70 kw aural, antenna height—950 feet above average terrain, 990 feet above

feet above average terrain, 990 feet above ground Address 316 N Miami Ave, zone 31 Phone Franklin 4-6262 TWX MM92 Licensee Wometco Enterprises Inc (origi-nal owner)

nal owner)
Ownership See Wometco Enterprises Inc
Stations in "Group Ownership"
Network CBS-TV (primary)
Rep Peters Griffin, Woodward,
Color facilities network, local film, local

Color racinities
Slides
Highest hour rate \$1,350
Video tape Ampex (2),
Executives Mitchell Wolfson, pres Lee
Ruwitch, exec vp & gen mgr, William Biazzil,
vp, sales, Miss Lee Waller, prog dir, Robert
J Ross, film buyer, Burt Toppan, piom mgr,
Ralph A Renick, news dir, Jack Shay, vp operations erations Washington atty. Cohn & Marks.

OCALA, Marion County (ch. 15+)

ORLANDO, Orange County (ch. 6-, 9, 18, *24-,

WDBO-TV (July 1, 1951) ch 6, power—100 kw visual, 50 kw aural, antenna height—540 feet above average terrain, 584 feet above ground

Addless P. O Box 1833 Phone Cherry 1-1491 TWX Orlando 7088
Licensee Cherry Broadcasting Co (acquired station May 17, 1957).
Ownership: William S. Cherry, 85%; William Goodman, 10%; Arnold F. Schoen Jr., 5%

Network CBS-TV (primary)
Rep Blair Television Assoc
Color facilities network
Highest hour rate \$600
Executives Arnold F Schoen Jr, exc. vp &
gen mgr, Leonard S Davey Jr, coml mgr;
Walter E Sickles, prog dir & film buyer,
James E Yarbrough, chief engr
Washington atty Dow, Lohnes & Albertson
Radio affiliate WDBO-1M-FM
WESH-TV (see Daytona Beach, Fla)

Radio affiliate WDBO-\M-FM

WESH-TV (see Daytona Beach, Fla)

WLOF-TV (Feb 1, 1958) ch 9, power—

316kw visual; antenna height—604 feet above
average terrain, 650 fect above ground,
Address: 639 W. Central Ave. Phone Garden 4-8537,
Licensee Mid-Florida Television Corp (original owner).

Ownership: Class A—H N. Roth, 3 57%; Dr. A H Spivack, 3.33%; Dr. Alvin H. Savage, 3 33%; Donn R. Colee, 2.67%; Harry Braver-

man, 238% and others Class B—Joseph L. Brechner, 38%, Marion B Brechner, 39%, Vasil Polyzios, 1476%, Harris H. Thomson, 10% Mr Brechner owns 100% of WHMS-AM-FM Charleston, W Va, and 26% of WLOF Orlando, Fla Mr Polyzois owns 22% of WLOF Mr Thomson owns 52% of WLOF Mr Washington atty Cohn & Marks Radio affiliate WLOF.

PALATKA, Putnam County (ch. 17)

PANAMA CITY, Bay County (ch. 7+, 13, *30, 36+)

wjhg-TV (Dec 15, 1953) ch 7, power—933 kw visual, antenna height—480 feet above average terrain, 487 feet above ground Address P. O Box 2349 Phone Adams 4-2251 TWX Pan City 300
Licensee: Herald Publishing Co. (acquired station July 1960)
Ownership See Herald Publishing Stations in "Group Ownership" See also "Newspapei Ownership"
Network ABC-TV (secondary); CBS-TV (secondary), NBC-TV (nrimary)

Ownership"
Network ABC-TV (secondary); CBS-TV (secondary), NBC-TV (primary)
Rep Venard, Rintoul & McConnell.
Highest hour rate \$175
Washington atty: Kirkland, Ellis, Hodson,
Chaffetz & Masteis

PENSACOLA, Escambia County (ch. 3-, 15-,

*21, 46)

WEAR-TV (Jan 13, 1954) ch. 3, power—
100 kw visual, 50 kw aural; antenna height—
1,220 feet above average terrain, 1,257 feet
above ground
Address P O Box 431. Phone Glendale
5-7311 TWX PS 82
Licensee Rollins Telecasting Inc. (acquired
station June 1959)
Ownership: See Rollins Broadcasting Co Stations in "Group Ownership"
Network ABC-TV (primary)
Rep Blair Television Assoc
Highest hour rate \$550
Video tape Ampex
Executives O Wayne Rollins, pres, Milt
de Reyna Jr., gen mgr, natl sales mgr & film
buyer, Irv Welch, local sales mgr, Dick Daiby,
prom mgr, Jack Kenney, news dir, Harry
Babb, chief engr
Washington atty Cohn & Marks
WFFA-TV (suspended operation, but has not

Washington atty Cohn & Marks
WPFA-TV (suspended operation, but has not returned construction permit) ch 15, power—20.4kw visual; antenna height—370 feet above average terrain Address' P. O Box 27. Permittee: Charles W. Lamar Jr.

Ownership: See Charles W. Lamar Stations in "Group Ownership"
Washington atty McKenna & Wilkinson.

QUINCY, Gadsden County (ch. 54+)

ST. AUGUSTINE, St. Johns County (ch. 25+)

ST. PETERSBURG (See TAMPA)

SANFORD, Seminole County (ch. 35+)

SARASOTA, Sarasota County (ch. 34+)

INTERESTED IN BUYING OR SELLING ONE OF THE 28 FM 172 AM

STATIONS* OPERATING IN

FLORIDA

CONTACT THE NEAREST OFFICE OF-HAMILTON - LANDIS

& Associates, Inc.-Nationwide Brokers THE NEAREST OFFICE TO FLORIDA IS-1737 De Sales St., N.W., Washington, D. C. EX 3-3456

*As of August 1, 1960

TALLAHASSEE, Leon County (ch. *11-, 24, 51)

 \mathbf{WCTV} (Sept. 15, 1955) ch. 6 (for full listing see Thomasville, Ga).

see Thomasville, Ga).

*WFSU-TV (target date unknown) ch 11, power—95 5 kw visual, 47 9 kw aural, antenna height—760 feet above average terrain, 777 feet above ground
Address 202 Graduate Bldg Florida State U Phone University 2-8000, Ext 3406
Licensee Board of Control of State of Florida and Florida Educational Television Commission on behalf of Florida State U, Video tape Ampex.

Executives Roy Flynn, dir, Donald Wheeler, prog dir, Dick Puckett, studio supervisor Bill Ragadale, chief engr
Radio affiliate WFSU-FM

Among the men and women* responsible for the biggest decisions in television and radio advertising—

BROADCASTING is the most thoroughly read . . .

BROADCASTING is preferred first for news and information . . .

BROADCASTING is the top choice (if only two were available) . . .

BROADCASTING is considered most excellent in content . . .

BROADCASTING inspires the most confidence . . .

BROADCASTING has proved most useful in their work . . .

BROADCASTING is recommended as best for reaching them . . .

BROADCASTING delivers the most advertising impact on them . .

BROADCASTING YEARBOOK is their most-used reference annual.

^{*}Members of the Million Dollar Club whose membership is limited to advertising agency executives for allocation of over \$1,000,000 yearly in broadcast advertising. (ARB Survey).

TV Stations CONTINUED FLORIDA CONTINUED

TAMPA (Hillsborough County)-ST. PETERS-BURG (Pinellas County) (ch. *3, 8—, 10—, 13—, 38)

*WEDU (Oct. 27, 1958) ch 3, powet—562 kw visual, 281 kw aural, antenna height—190 feet above average terrain, 527 feet above

ground.

Address 908 S 20th St, zone 5, Tampa Phone 4-5751.

Licensee: Florida West Coast Educational Television Inc. (original owne:)
Video tape: Ampex.
Executives William MacInnes, pres. R LeRoy Lastinger, gen mgr, William J Ballard, prog dir; John W. Thorne, film buyer, Mrs. Jane G. Winther, prom mgr; Orbra W Harrell, chief engr.

WFLA-TV (Feb. 14, 1955) ch. 8; power—302 kw visual, 212 kw aural, antenna height—1,040 feet above average terrain, 1,055 feet above ground.

Address P. O Box 1410, Tampa Phone 2-0131 TWX TP 8060 Licensee The Tribune Co (original owner) Ownership Tampa Tribune See "News paper Ownership"

(original owner) une See "News-

Ownership Tampa Tribule See Newspaper Ownership"
Network NBC-TV (pilmaly)
Rep Blair-Tv
Color facilities network, local film, local

slides
Highest hour rate: \$950.
Video tape Ampex (2).
Executives: J. C Council, pres, George W
Harvey, vp & gen mgr, William B Faber, sales
mgr, Jay Faraghan film buyer & prog dir
Carl P. Bergquist, prog operations mgr, Doug
Duperrault, prom mgr, Jerry Harper, news
dir, Joe H Mitchell, chief engr.
Washington atty. Smith, Hennessey & McDonald
Radio affiliate WFLA-AM-FM
WESUN TH (May 31, 1953) ch, 38, power—

WSUN-TV (May 31, 1953) ch 38, power—200 kw visual, 122 4 kw aural, antenna height—460 feet above average terrain, 492 feet above

ground
Address Municipal Pier, zone 1, St Petersburg Phone 5-4121 TWX 8-082
Licensee. City of St Petersburg (original owner)
Ownership Municipal corporation

WALB-TV DOMINATES

Albany-Thomasville-Tallahassee Market

NIELSEN-MARCH, 1960 SUNDAY THRU SATURDAY MONDAY THRU FRIDAY 6 AM NOON 6 PM 9 PM 9 AM 3 PM **STATION** MID. 9 PM NOON 3 PM 6 PM 9 AM % % % % % % WALB-TV 63 50 62 **52** 54 67 45 37 47 STATION X 32 49

Your basic buy in the Albany-Thomasville-Tallahassee Market is WALB-TV-the only primary NBC outlet between Atlanta and the Gulf-first choice with viewers in a rich area of over 750,000 people, over \$739 million spendable income.

Channel

WALB-TV

10

ALBANY, GEORGIA



Raymond E. Carow, General Manager

Represented nationally by

Venard, Rintoul & McConnell, Inc. In the South by James S. Ayers Co.

ONE RATE CARD

Network ABC-TV (primary).
Rep. Venard, Rintoul & McConnell James
S Ayers (Southeastern)
Highest hour rate \$400
Executives Fred P. Shawn, gen mgr, Earl
Welde, coml mgr, Leo Ribitzki, prog dir &
film buyer, Jerome Baker, prom mgr William
J Codding, chief engr
Washington atty Loucks, Zias & Jansky
Radio affiliate WSUN

Washington attv Loucks, Zias & Jansk' Radio affiliate WSUN

WTVT (April 1, 1955) ch 13, power—316 kw visual 158 kw aural antenna height—790 feet above average terrain, 828 feet above ground Address P O Box 1198, Tampa Phone Redwood 6-1313 TWX TP-8116

Licensee WKY Television System Inc (acquired station July 19, 1956)
Ownership See WKY Television System in "Group Ownership." Also see "Newspaper Ownership"
Network CBS-TV (primary)
Rep Katz
Color facilities network.
Highest hour rate \$950
Video tape. Ampex (2)
Executives E K Gaylord, pres, Eugene B Dodson, vp & mgr John M Haberlan, asst mgr & coml mgr Kenneth W Smith, prod mgr, Robeit M Olson, administrative asst, operations mgr & film buyer, Walter K Rhoads, prom mgr, Crawford P Rice, news & public affairs dir William U Witt Jr, chief engr, Robert F Doty, local sales mgr
Washington atty Pierson, Ball & Dowd

WEST PALM BEACH, Palm Beach County (ch. 5, 12, *15, 21十)

WEAT-TV (Jan 1, 1955) ch. 12, power— 100 kw visual, 124 kw aural, antenna height— 320 feet above average terrain, 352 feet above

Address P O Box 70. Phone Temple 3-9668 TWX WPB 37
Licensee WEAT-TV Inc (acquired station

3-9668 TWX WPB 37
Licensee WEAT-TV Inc (acquired station July 1, 1957).
Ownership Palm Beach Television Co. is owned 80% by Rand Broadcasting Co which also owns WINZ-AM-FM Miami, and 20% is owned by Bertram Lebhar Jr
Network ABC-TV (primary)
Rep Weed
Highest hour rate \$200

Hep Weed
Highest hour rate \$300.
Executives Rex Rand, pres; Bertram Lebhar
Jr, exec vp & gen mgr, Godfrey M Lebhar,
general sales mgr. Jack Poole, program mgr
Lillian Hackman, film buyer, J. Ross McPheison, chief engr
Weshington atty. Cohn & Marks

son, chief engr Washington atty Cohn & Marks Radio affiliate WEAT.

Radio affiliate. WEAT.

WPTV (Aug 22, 1954) ch 5; powei—100 kw visual, 60 3 kw aural; antenna height—470 feet above average teriain, 544 feet above ground Address 5 Cocoanut Row Phone Temple 3-2471 TWX WP 75

Licensee John H Phipps Broadcasting Stations (acquired station Nov. 1956).

Ownership See John H Phipps Stations in "Group Ownership"
Network NBC-TV (primary).
Rep Blair Television Assoc Color facilities network
Highest hour rate \$300
Video tape Ampex.
Executives John H Phipps, pres, Chet Pike, gen mgr & film buyer, Clark Davis, prog dir; Tony Glenn, prom mgr, Bill Archer, news dir; Lew Evenden chief engr
Washington atty McKenna & Wilkinson

GEORGIA

'Non-commercial educational

ALBANY, Dougherty County (ch. 10, 25)

WALB-TV (April 7, 1954) ch 10, power—275 kw visual, antenna height—960 feet above average terrain, 1,000 feet above ground.
Address P O Box 1351 Phone: Hemlock 5-8386. TWX AX-8344
License Herald Pub Co (original ownei) Ownership See Herald Publishing Stations in "Group Ownership." See also "Newspaper Ownership"
Network ABC-TV (secondary), CBS-TV (secondary), NBC-TV (primary)

ownership"
Network ABC-TV (secondary), CBS-TV (secondary), NBC-TV (primary)
Rep' Venard, Rintoul & McConnell; James S Avers (South)
Color facilities network
Highest hour rate \$300
Executives James H Gray, pres; Raymond E Carow, gen mgr & film buyer; Reba Hill, prog dir, Pat Bethune, prom mgr; Lyman H Gray, news dir, Bruce E Singleton, chief engr. Washington atty Kirkland, Ellis, Hodson, Chaffetz & Masters
Radio affiliate WALB

AMERICUS, Sumter County (ch. 31)

ATHENS, Clarke County (ch. *8, 60-)

*WGTV (May 23, 1960) ch. 8; powei—299 kw visual, 158 kw aural, antenna height—1,200 feet above average terrain, 1,039 7 feet above


feet above average terrain, 1,039 7 feet above ground
Address Georgia Center for Continuing Education, U of Georgia Phone. Liberty 8-1311
Licensee University System of Georgia (original owner).
Executives. Gerard L. Appy, assoc dir, Georgia Center, Hill Bermont, prog mgr & film buyer; Edward Giaham Jr., chief engr.

Now we're

<u>literally</u>

"the station
on the move"

TAMPAST. PETERSBURG



Thanks to WTVT's new custom-built Videotape Mobile Unit, it is now possible to record a television program while on the move! Its self-contained generator (the only one in this area) can be used anywhere at anytime. For permanent locations... cameras can be fired en route...and seconds after arrival, actual taping begins.

Another outstanding service feature offered by WTVT, the station that dominates the hustling, bustling "market on the move"... another feature which makes WTVT your most profitable buy in the entire Southeast!

SHARE OF AUDIENCE

 $44.3\%\dots Latest\ ARB$ • 9:00 A.M.-Midnight

CHECK THE TOP 50 SHOWS!

 ARB
 NEILSEN

 WTVT
 34
 WTVT
 34

 Station B 16
 Station B 16
 Station C 0
 Station C 0

Station on the move



TAMPA - ST. PETERSBURG

THE WKY TELEVISION SYSTEM, INC. • WKY-TV/WKY-RADIO • Oklahoma City • Represented by the Katz Agency

82%

UNDUPLICATED **AUDIENCE**

on the only primary ABC station between Atlanta and the Gulf!

WTVM

Columbus, Ga.

- · Second largest market in Georgia, comparable to the metropolitan area of Atlanta!
- One of the top four markets in the entire Alabama and Georgia area!
- Top ABC programs such as Maverick, The Rebel, The Real McCoys, Sunset Strip, Hong Kong, Lawrence Welk, and The Untouchables.
- The best of NBC-shows like Wagon Train, The Price Is Right, The Huntley-Brinkley News.
- Popular syndicated programs like Sea Hunt, Lock Up, and This Man Dawsonplus local and daytime network programming that helps build audiences!

CHANNEL 9



COLUMBUS, GA.



Call your

YOUNG TV

man for availabilities

Ask about availabilities on

WTVC CH. 9 Chattanooga, Tenn.

The #1 night time station Sunday thru Friday in Chattanooga!

TV Stations CONTINUED

GEORGIA CONTINUED

ATLANTA, Fulton County (ch. 2, 5-, 11+, *30,

WAGA-TV (March 8, 1949) ch. 5; power—
100 kw visual, 50 kw aural; antenna height—
1,070 feet above average terrain, 1,100 feet
above ground.
Address: 1018 W. Peachtree St., N.W., zone 9.
Phone: Trinity 5-5551. TWX AT 368
Licensee: Storer Broadcasting Co. (original owner).

Licensee: Store, Discussion Cowner).

Ownership: See Storer Broadcasting Co. stations in "Group Ownership." Also see "Newspaper Ownership."

Network: CBS-TV (primary).

Rep: Katz

Color facilities: network, local film, local

Color facilities: network, slides
Highest hour rate \$1,200.
Video tape Ampex (2).
Executives: George B. Storer, pres; Terry
H. Lee, managing dir; William J. Flynn, gen sales mgr; Horace W. Rav, prog dir & film buyer; Edwin L. Jay, prom mgr; Dale Clark, news dir & public affairs dir; Hugo A. Bondy, chief engr.
Washington atty Robert F. Jones.

washington atty Robert F. Jones.

WATL-TV (granted Nov. 19, 1953; not on the air; target date unknown) ch. 36; power—219kw visual; antenna height—440 feet above average terrain, 447 feet above ground.

Permittee: Robert W. Rounsaville. Ownership: See R. W. Rounsaville Stations in "Group Ownership" Radio affiliate WQXI.

Washington atty: Smith & Pepper.

*WETV (Feb 17, 1958) ch 30; power—218 4 kw visual, 120 kw aural; antenna height—399 6 feet above average terrain, 515 feet above

ground Address: 740 Bismark Rd., NE, zone 9 Phone Trinity 5-9206
Licensee: Atlanta Board of Education (original owner).
Video tape. Ampex
Executives Haskell Boyter, gen mgr; Donald C Gilpin, prod mgr, Margaret Kilian, film dir, Thomas W. Cowan Jr., chief engr.
Radio affiliate: WABE-FM.

dir, Thomas W. Cowan Jr., chief engr.
Radio affiliate: WABE-FM.

WIWA (Sept. 1951) ch 11; power—275 kw
visual; antenna height—1,038 26 feet above
average terrain, 1,040 2 feet above ground
Address: 1611 W Peachtree St., N.E., zone 9.
Phone Trinity 2-1141. TWX AT 197
Licensee. Crosley Broadcasting Corp. (acquired station Feb. 1953).

Ownership: See Crosley Broadcasting Corp. in "Group Ownership"
Network: ABC-TV (primary).
Rep. Crosley Broadcasting Corp. Sales (N.Y.,
Chicago, Cleveland); Bomar Lowrance (Atlanta, Dallas); Tracey Moore & Assoc (San
Francisco & Los Angeles).
Highest hour rate \$1,100.
Video tape: Ampex.
Executives: James D. Shouse, chairman;
Robert E. Dunville, pres; Harry LeBrun, vp
& gen mgr, Joseph P. Dwyer, vp & business
mgr, Robert R. Hendrickson, prog dir & film
buyer; James H. Burgess, sales mgr; Howard
Rowe, prom mgr, John Bent, news dir, Harvey
A Aderhold, chief engr.

Washington atty Hogan & Hartson

WSB-TV (Sept. 29, 1948) ch 2; power—97.7

WSB-TV (Sept. 29, 1948) ch 2; power—97.7 kw visual, 50 kw aural, antenna height—930 feet above average terrain, 1,059 feet above

ground
Address 1601 W. Peachtree St., NW, zone 9.
Phone Trinity 5-7221 TWX AT 381
Licensee Atlanta Newspapers Inc (original owner).
Ownership: See James M. Cox Stations in "Group Ownership." See also "Newspaper Ownership"
Network NBC-TV (primary)
Rep Petry
Color facilities: network, local film, local slides.

slides,
Highest hour rate \$1,100.
Video tape RCA
Executives: J. Leonard Reinsch, exec dir;
Marcus Bartlett, gen mgr, Don Elliott Heald,
coml mgr, Jean Hendrix, film buyer; Mark
Toalson, prom mgr; Ray Moore, news dir;
Robert A. Holbrook, chief engr,
Washington atty Dow, Lohnes & Albertson.
Radio affiliate WSB-AM-FM.

AUGUSTA, Richmond County (ch. 6+, 12+)

wJBF (Nov. 23, 1953) ch. 6; power—100 kw visual, 50 kw aural; antenna height— 1,370 feet above average terrain, 1,292 feet above ground.

ground.
Address: P. O. Box 490. Phone Park 2-6664.
TWX AU 8057.
Licensee: Georgia-Carolina Broadcasting Co.
foriginal owner)
Ownership: J B Fuqua, 100%.
Network: ABC-TV (secondary), NBC-TV
(primary).
Rep: Hollingbery
Color facilities: network.
Highest hour rate: \$400.
Executives. J. B. Fuqua, pres & gen mgr;
Thomas J. Hennesy, coml mgr & film buyer;
Carroll Ward, prog dir; John Radeck, operations mgr & prom mgr; Warren Hites, news dir, John P. Jopling, chief engr.

WRDW-TV (Feb. 14, 1954) ch. 12; power—102kw visual, 51.3kw aural; antenna height—650 feet above average terrain, 498 feet above

650 feet above average terrain, 450 feet above ground.
Address: Georgia & Observatory Aves., North Augusta, S. C. Phone: Taylor 4-5432.
Licensee: WPIT Inc. (acquired station April

Ownership: See Friendly Stations in "Group

Ownership: See Friendly Stations in "Group Ownership."
Network: CBS-TV (primary).
Rep: Avery-Knodel.
Highest hour rate: \$350.
Executives: John J. Laux, pres; Fred Weber, vp; Robert E. Metcalfe, managing dir; James W. Hicks, gen mgr; Lou Stratton, coml mgr; Richard A. Fennel, prog dir; Joseph P. Gill, chief engr.
Washington atty: Fisher, Wayland, Duvall & Southmayd.

BAINBRIDGE, Decatur County (ch. 35-)

BRUNSWICK, Glynn County (ch. 28+, 34-)

CAIRO, Grady County (ch. 45+)

CARROLLTON, Carroll County (ch. 33)

CARTERSVILLE, Bartow County (ch. 63-)

CEDARTOWN, Polk County (ch. 53-)

COLUMBUS, Muscogee County (ch. 3, 9+, *28,

WRBL-TV (Nov. 15, 1953) ch. 3; power—100 kw visual, 70 kw aural; antenna height—630 feet above average terrain, 429 feet above

feet above average terrain, 429 feet above ground.

Address: 1350 13th Ave. Phone: Fairfax 2-0602. TWX CM 1440.

Licensee Columbus Broadcasting Co. (original owner).

Ownership: R. W. Page Corp., 51%; J. W. Woodruff Sr., J. W. Woodruff Jr. and J. Barnet Woodruff in aggregate, 49%. Page Corp. publishes Columbus Inquirer and Ledger and Bradenton (Fla.) Herald. Mr. Woodruff Sr. owns 90% and Mr. Woodruff Jr. 10% of WGPC Albany, Ga. Page Corp. stock in licensee is voted by A. H. Chapman, M. R. Ashworth and W. E. Page. See "Newspaper Ownership" and J. W. Woodruff Stations in "Group Ownership."

Network: ABC-TV (secondary). CBS-TV

ship."
Network: ABC-TV (secondary), CBS-TV

Network: ABC-TV (secondary), CBS-TV (primary).

Rep: Hollingbery.
Color facilities network.
Highest hour rate: \$400.
Executives: J. W. Woodruff Jr, pres & gen mgr; Ridley Bell, station mgr & film buyer; George (Red) Jenkins, coml mgr; Robert Walton, local sales mgr; George A. Gingell, public affairs dir; Carrie Barry, prom mgr; Glen Broughman, news dir; Joe A. Gamble, chief engr.

engr.
Washington atty Dempsey & Koplovitz.
Radio affiliate: WRBL-AM-FM.

INTERESTED IN BUYING OR SELLING ONE OF THE 19 FM 136 AM

STATIONS PERATING IN

GEORGIA

CONTACT THE NEAREST OFFICE OF-HAMILTON - LANDIS

& Associates, Inc.—Nationwide Brokers

THE NEAREST OFFICE TO GEORGIA IS-1737 De Sales St., N.W., Washington, D. C. EX 3-3456

*As of August 1, 1960

WTVM (Oct. 6, 1953) ch 9; power—316 kw visual, 142 kw aural, antenna height—1,210 feet above average terrain, 1,260 feet above ground.

ground.
Address: 1307 First Ave. Phone: Fairfax 2-8828.
Licensee: Martin Theatres of Georgia Inc. (acquired station April 1, 1957).
Ownership: See Martin Theatres of Georgia in "Group Ownership."
Network: NBC-TV (primary) ABC-TV (secondary); Effective Jan. 1, 1961: ABC-TV (primary); NBC-TV (secondary); NBC-TV (secondary).
Rep' Young Tv.
Color facilities Network.
Highest hour rate: \$400.
Executives: Frank Ragsdale, gen mgr; Ben Purvis, comi mgr; Ted C. Short, opns dir; Weyman Brooks, news dir; Charlie Pariott, chief engr. engr. Washington atty: Cohn & Marks

CORDELE, Crisp County (ch. 43)

DALTON, Whitfield County (ch. 25+)

DOUGLAS, Coffee County (ch. 32-)

DUBLIN, Laurens County (ch. 15)

ELBERTON, Elbert County (ch. 24+)

FITZGERALD, Ben Hill County (ch. 53+)

FORT VALLEY, Peach County (ch. 18+)

GAINESVILLE, Hall County (ch. 52)

GRIFFIN, Spalding County (ch. 39+)

LA GRANGE, Troup County (ch. 50)

MACON, Bibb County (ch. 13+, *41+, 47+)

WMAZ-TV (Sept. 27, 1953) ch. 13; power—250 kw visual, 125 kw aural, antenna height—440 feet above average terrain, 514 feet above

440 feet above average terrain, of ground.
Address: Bankers Insurance Bldg. Phone:
Sherwood 2-7373. TWX MC-5137.
Licensee. Southeastern Broadcasting Co.
(original owner)
Ownership: George P. Rankin Jr, 71 4%; Wilton E. Cobb, 22.6%; Mr. and Mrs. Wallace Milton 6%.

ton E. Cobb, 22.6%; Mr. and Mrs. Wallace Miler, 6%.
Network: ABC-TV (secondary), CBS-TV (primary), NBC-TV (secondary).
Rep Avery-Knodel.
Highest hour rate: \$400.
Executives: George P. Rankin Jr, pres & chief engr; Wilton E. Cobb, sec-treas & gen mgr; Frank Crowther, coml mgr; Robert Savage, dir of operations; Jim Arnold, film buyer; Joe Andrews, dir prom & farm dir; Howard Absolom, news dir; James Lawhon, tech dir; Del Ward, dir women's activities.
Radio affiliate: WMAZ-AM-FM.

MARIETTA, Cobb County (ch. 57+)

MILLEDGEVILLE, Baldwin County (ch. 51+)

MOULTRIE, Colquitt County (ch. 48-)

NEWNAN, Coweta County (ch. 61+)

ROME, Floyd County (ch. 59)

SAVANNAH, Chatham County (ch. 3+, *9-, 11) *WEGA-TV (not on air; target date un-known): ch. *9; power—316 kw visual; antenna height—1,030 feet above average terrain, 1,086 foot above growth.

feet above ground.

Licensee George State Board of Education.

feet above ground.

Licensee George State Board of Education.

WSAV-TV (Feb. 1, 1956) ch. 3; power—33 1
kw visual, antenna height—370 feet above
average terrain, 363 feet above ground. (CP
for power—100 kw visual, antenna height—480 feet above average terrain, 521 feet above
ground).

Address: East Victory Dr. Phone Adams
6-0303. TWX SV 4108.

Licensee: WSAV Inc (original owner).

Ownership: Harben Daniel and wife, 52 78%;
William K. Jenkins, 19,63%; Arthur Lucas
estate, 19% (voted by Frederick G Storey),
and others. Mr. Jenkins and the Lucas estate
each owns 16%% of WLAG LaGrange, Ga.

Network: NBC-TV (primary).
Rep. Blair Television Assoc.
Color facilities: network.
Highest hour rate \$300.

Executives: Harben Daniel, pres & gen mgr;
Charles E Bell, evec vp; M E Thompson, operations mgr; H. M. (Mack) Humpidge, coml
mgr; William E. Lucas, prog dir & film buyer,
Donald A. Devendorf, prod dir, Laura Peeples,
prom dir, Ralph Penza, news dir, Byron Strong,
chief engr
Radio affiliate WSAV

WTOC-TV (Feb. 14, 1954) ch. 11; power—
209 kw visual 110 7 kw aural; antenna height

WTOC-TV (Feb. 14, 1954) ch. 11; power—209 kw visual, 110.7 kw aural; antenna height—480 feet above average terrain, 501 feet above ground

ground
Address: P. O. Box 854. Phone: Adams 2-0127 TWX Savh 4117.
Licensee. Savannah Broadcasting Co. (original owner).
Ownership: Wm. T. Knight Jr, 50 2%; Grace Schley Knight, 13.33%; F. Schley Knight, 5.73%.
Network: ABC TV.

Network: ABC-TV (secondary), CBS-TV

Network: ABC-TV (secondary), CBS-TV (primary).

Rep: Avery-Knodel.
Color facilities: network.
Highest hour rate: \$300.
Executives: William T. Knight Jr., pres & gen mgr; F. Schley Knight, vp; Ben B Williams, exec vp & coml mgr; Dwight J. Bruce, vp, prog dir & film buyer; Frank S. Bryson Jr., prom mgr; Bob Noble, news dir; Kyle E. Goodman, chief engr.
Washington atty: Miller & Schroeder.
Radio affiliate: WTOC-AM-FM.

STATESBORO, Bulloch County (ch. 22)

SWAINSBORO, Emanual County (ch. 20-)

THOMASVILLE, Thomas County (ch. 6, 27)

WCTV (Tallahassee, Fla) (Sept. 15, 1955) ch 6; power—100 kw visual, 50 kw aural, antenna height—1,030 feet above average terrain, 1,009 feet above ground Address. P. O. Box 3547, Tallahassee, Fla Phone 3-3666 TWX 276.

Licensee John H. Phipps (original owner). Ownership. See John H. Phipps Stations in "Group Ownership."

Network: ABC-TV (secondary), CBS-TV (primary).

(primary).

Rep: Blair Television Assoc., Harry Cummings (Southeast).
Color facilities network.
Highest hour rate. \$400.
Executives: John H. Phipps, owner; L.
Herschel Graves, managing dir; Joseph E.
Hosford, station mgr & film buyer; Herbert
E. Buck Jr., prog dir & prom mgr; Frank
Pepper, news dir; Charles Clifton, chief engr,
W. A. Snowden Jr, engineering dir.
Washington atty: McKenna & Wilkinson.

TIFTON, Tift County (ch. 14-)

TOCCOA, Stephens County (ch. 35)

VALDOSTA, Lowndes County (ch. 37+)

VIDALIA, Toombs County (ch. 26)

WAYCROSS, Ware County (ch. *8+, 16)

*WKGA-TV (granted April 9, 1959, not on the air; target date unknown) ch. *8; power—316kw visual; antenna height—1,030 feet above average terrain, 1,089 feet above ground. Permittee Gcorgia State Board of Education.

HAWAII

*Non-commercial educational.

HILO, Hawaii County (ch. 2, *4, 9, 11, 13)

HILO, Hawaii County (ch. 2, *4, 9, 11, 13)

KHBC-TV (May 15, 19:5) ch. 9; power— 1kw visual; antenna height—290 feet below average terrain, 258 feet above ground Address c/o KGMB-TV Honolulu. Licensee Hawaiian Broadcasting System (original owner).

Ownership See Hawaiian Broadcasting System Stations in "Group Ownership." Also see "Newspaper Ownership." Executives and other information See KGMB-TV Honolulu. (KHBC-TV and KMAU-TV Walluku operate as satellites of KGMB-TV with rates established for all three) Washington atty: Arnold, Fortas & Porter. Radio affiliate KHBC

KHBC-TV Translators—K70BB Naalehu (and

KHBC-TV Translators—K70BB Naalehu (and volcano area), K74BA Naalehu & Pahela, both Kılauea-Kau Community Tv Assn, Box 532, Naalehu, Hawaii.

KHJK (not on air; target date unknown) ch. 13; power—2.34 kw visual, antenna height—823 feet below average terrain, 80 feet above ground
Licensee: Kaiser Hawaiian Village Televi-

sion

Sion Ownership See Kaiser Hawaiian Village Stations in "Group Ownership."

INTERESTED IN BUYING OR SELLING ONE OF THE

3 FM 18 AM

STATIONS* OPERATING IN

HAWAII

CONTACT THE NEAREST OFFICE OF-HAMILTON-LANDIS

& Associates, Inc.—Nationwide Brokers

THE NEAREST OFFICE TO HAWAII IS-

III Sutter St., San Francisco-EXbrook 2-5671 *As of August 1, 1960

HONOLULU, Othu County (ch. 2+, 4-, 9-, *11+, 13-}

*II+, I3-)

**KGMB-TV* (Dec. 1, 1952) ch. 9; power—
776 kw visual, 468 kw aural, antenna height—
150 feet below average terrain, 338 feet above
ground.

Address: 1534 Kapiolani Blvd, zone 17.
Phone 92011.

Licensee: Hawaiian Broadcasting System,
Ltd. (original owner).

Ownership: See Hawaiian Broadcasting System Ltd. in "Group Ownership." Also see
"Newspaper Ownership."
Network: CBS-TV (primary).
Rep. Peters, Griffin, Woodward
Highest hour rate \$400 (includes satellites
KHBC-TV Hilo and KMAU-TV Wailuku).
Video tape: Ampex.


Executives: Elizabeth P Farrington, pres;
M. Franklyn Warren, vp & gen mgr; Robert
W. Sevey, station mgr; Stafford Annon, operations mgr; Colleen Ng, prom mgr, Roger
Coryell, news dir; Ronald T Miyahira, chief
engr.

Washington atty: Arnold, Fortas & Porter.

engr.
Washington atty Arnold, Fortas & Porter.
Radio affiliate KGMB.
KGMB-TV Translator—K70BW Lihue, Hawaii, Hawaiian Bestg. System Inc., Box 581, wan, Hay Honolulu.

KHVH.-TV (1957) ch. 4; power—14.2 kw visual; antenna height—130 feet below average terrain, 365 feet above ground Address: 1290 Ala Moana Blvd, zone 14. Phone: 53991. TWX HU-187. Licensee Kaiser Hawaiian Village Television Inc (acquired station 1958).

ADD 'EM UP-



- ... Macon retail sales up 27.26% in last four years ... a greater increase than any other major Georgia
- ... Bibb County (Macon) population up 22.91% in last 10 years. Now nearly 150,000 prosperous

Then, Get the Big PLUS—

... Deep penetration in a prosperous 43 county trade area with an amazing 31.5% retail sales increase in the last six years.

IT ALL ADDS UP TO NEARLY \$1,000,000,000 OF BUSINESS

meaning

Better Buy



MACON, GEORGIA

A prosperous single station market

See your AVERY-KNODEL man TODAY!!!

TV Stations CONTINUED HAWAII CONTINUED

Ownership: See Kaiser Hawaiian Village Stations in "Group Ownership" Network: ABC-TV (primary).
Rep. Young Television
Highest hour rate \$450
Video tape: Ampex (2)
Executives: Richard C. Block, vp & gen mgr;
John A. Serrao, nati sales mgr; Harold H. Ohata, business mgr, Dan Kawakami, prog dir, John Galbraith, news dir; Stan Anderson, operations dir, Lynn Morrow, prom dir, Dan Hunter, chief engr
Washington atty: Halley, Wollenberg & Bader

Bader Radio affiliate. KHVH.

KHVH-TV Translator—K74BC Lihue, Hawaii, Kaiser Hawiian Village, c/o R. C. Block, 1290 Alamoana Blvd, Honolulu

KONA (July 7, 1952) ch. 2, power—60 3 kw visual, 30 2 kw aural; antenna height—150 feet below average terrain, 350 feet above

feet below average terrain, 350 feet above ground.

Address: 1170 Auahi St, zone 14 Phone 62-366. TWX HU-140.
Licensee: Radio Honolulu Ltd (acquired station June 18, 1953).

Ownership: Advertising Publishing Co. (Honolulu Advertiser and KGU Honolulu), 50% and John D. Keating, 50%. Also see "Newspaper Ownership."

Network: NBC-TV (secondary)
Rep: NBC Spot Sales
Highest hour rate: \$540.
Video tape Ampex
Executives Lorrin P. Thurston, chmn of board; John D. Keating, pres & gen mgr Arthur P. Sprinkle Jr., station mgr, gen sls mgr & film buyer; James Spencer, natl sales mgr, Cecil Seavey, prog & news dir; Paul Yamamoto, prom mgr, Alvin Chang, chief engr. Washington atty A Harry Becker.
Radio affiliate KGU.

KONA Translator—K78AR Lihue, Hawaii, Radio Honolulu Ltd, c/o J. D. Keating, 1170 Auhai St, Honolulu.

LIHUE, Kauai County (ch. 3+, *8-, 10+, 12-)

WAILUKU, Maui County (ch. 3, 7, *10, 12)

KALA (Nov 17, 1958) ch 7; power—12 18 kw visual, 6 09 kw aural, antenna height—5,798 feet above average terrain, 75 feet above ground

ss 1170 Auahi St , Honolulu 11, Hawaii. 62-366 TWX HU-140 see' Radio Honolulu Ltd. (original

Phone 62-366 TWX HU-140
Licensee: Radio Honolulu Ltd. (original owner)
Ownership: Advertising Publishing Co (Honolulu Advertiser, KGU Honolulu), 50%;
John D Keating, 50%. Also see "Newspaper Ownership"
Network NBC-TV (secondary)
Rep NBC Spot Sales.
Highly hourly rate (Sold in combination with parent station KONA-TV Honolulu)
Executives (Same as parent station KONA-TV Honolulu)
Washington atty: A Harry Becker.
KMAU-TV (April 24, 1955) ch 3; power—589 kw visual, 295 kw aural; antenna height—5,950 feet above average terrain, 60 feet above ground
Address c/o KGMB-TV, 1534 Kapiolani Blvd, Honolulu, zone 14. Phone 92-011
Licensee Hawaiian Broadcasting System Ltd. (original owner)
Ownership: See Hawaiian Broadcasting System Stations in "Group Ownership." Also see "Newspaper Ownership"
Network: CBS-TV (primary)
Executives (see KGMB-TV Honolulu)
Washington atty: Arnold, Fortas & Porter
KMVI-TV (Nov 28, 1955) ch 12, power—275 kw visual, antenna height—5,910 feet above average terrain, 70 feet above ground.
Address: Box 374
Licensee. Maui Pub Co. Ltd. (original owner).

Licensee. Maui Pub Co. Ltd. (original owners).

Ownership: J. Walter Cameron, 84.23% and others. Also see "Newspaper Ownership." Network: KMVI-TV rebroadcasts ABC-TV piograms of KHVH-TV Honolulu along with some local programming Rep Thomas F Clark Co; Oakes (Los Angeles); Don R Pickens (San Francisco). Highest hour rate. \$125.

Executives Ezia J. Crane, gen mgr; Richard E. Mawson, station mgr.

KMVI-TV Translator — K76BB Honohina, Kaiser Hawaiian Village Tv Inc. c/o R. C. Block, 1290 Ala Moana Blvd, Honolulu Washington atty. Dow, Lohnes & Albertson



PAGE A-38 • 1960 BROADCASTING YEARBOOK

IDAHO

Non-commercial educational.

BLACKFOOT, Bingham County (ch. 33)

BOISE, Ada County (ch. 2, *4+, 7)

KBOI-TV (Nov. 26, 1953) ch. 2; power—65 kw visual, 33 kw aural, antenna height—2,550 feet above average terrain, 149 feet above

Address: P. O. Box 2600 Phone: 3-2511.
TWX BE 394

TWX BE 394
Licensee Boise Valley Broadcasters Inc (original owner)
Ownership Westerman Whillock, 5.8%; Willis Moffat, 6.6%; Fred M. Taylor, 6.8%; Stanley E. King, 10%; Robert W. Howell and wife 8.3%; Radio Service Corp. of Utah (KSL-AM-FM-TV Salt Lake City), 12.5%; Earl Glade Jr., 3%; Therressa Whillock, 4.8%, and others. For Radio Service Corp interests see Corp of President, Church of Jesus Christ of Latter Day Saints in "Group Ownership"
Network: ABC-TV (secondary), CBS-TV (primary)

Network: ABC-TV (secondary), (primary)
Rep Peters, Griffin, Woodward; Art Moore & Assoc. (Northwest).
Color facilities network.
Highest hour rate: \$250
Executives: Westerman Whillock, pres & gen mgr; Earl Glade Jr, station & coml mgr & film buyer, Floyd Bain, local sales mgr, Vestal Baker, prod dir; Robert Howell, film dir; Louise Davis, prom mgi, Dick Eardley, news dir; James A. Johntz Jr., chief engr.
Washington atty. Wilkinson, Cragun & Barker

Barker Radio affiliate, KBOI-AM-FM

Radio affiliate. KBOI-AM-FM

KBOI-TV Translators: K72AC Brownlee
Power Plant Camp, Ore., Idaho Power Co,
c/o A. B. Day, Box 770, Boise, Ida; K79AB
Brownlee Trailer Court, Ore., Morrison-Knudsen Co, c/o Simon Piedmont. Box 85, Cambridge, Ida; K71AT Burns, Ore., Countywide
Tv Inc, c/o Calvin Williams; K72AG John
Day, Ore, John Day Valley Tv Inc, Ronald
W Southworth, John Day, Ore, K70AN Oxbow Power Plant Camp, Ore, Idaho Power Co,
c/o A B Day, Box 770, Boise, Ida.

KTVB (July 12, 1953) ch 7; power—166 kw
visual; antenna height—2,560 feet above average terrain, 223 feet above ground
Address P. O. Box 390. Phone 2-4611
TWX BE 190

Licensee KTVB Inc (original owner)
Ownership Georgia M. Davidson, 100 %
Network ABC-TV (primary), NBC-TV
(primary)

Network ABC-TV (primary), NBC-TV (primary)
Rep Headley-Reed Color facilities network
Highest hour rate \$250
Executives Mrs Georgia M Davidson, pres, gen mgr & film buyer, George Ganz, local sales mgr, Robert E Krueger, vp, national sales mgr, Del Lundbom, prog dir, Evelyn Winters, prom mgr, Wm Harvey, news dir, Harold W. Toedtemeler, chief engr.
Washington atty. Fisher, Wayland, Duvall & Southmayd
KTVB (TV) Translators: K76AT Burns.

Southmayd

KTVB (TV) Translators: K76AT Burns,
Ore, Countywide Tv Inc., c/o Calvin Williams,
K76AC Brownlee Power Plant Camp, c/o A
B Day, Box 770, Boise, Ida: K82AD Brownlee
Trailer Court, Ore, Morrison-Knudsen Co,
c/o Simon Piedmont. Box 85, Cambridge Ida;
K77AC John Day, Ore, John Day Valley Tv
Inc, c/o Ronald W. Southworth, John Day,
Ore; K74AE Oxbow Power Plant Camp Ore.
c/o A B Day, Box 770, Boise, Ida, K70CA
McDermitt, Nev., Quinn River Maintenance
District

BURLEY, Shoshone County (ch. 15-)

CALDWELL, Canyon County (ch. 9-)

EMMETT, Gem County (ch. 26-)

GOODING, Gooding County (ch. 23)

IDAHO FALLS, Bonneville County (ch. 3, 8+)

KID-TV (Dec 20, 1953) ch. 3; power—100 kw visual, 60 3 kw aural; antenna height—1,600 feet above average terrain, 200 feet above ground

Address 2-5100 TW ound
Address P. O. Box 2008. Phone Jackson
5100 TWX 1673
Licensee Idaho Radio Corp (original own-

Liccusee Idaho Radio Corp (original owner)
Ownership Radio Service Corp. of Utah, 23 3%; Zion Security Corp., 16 9%; A. W. Schwieder, 79%, Guy A Poulsen, 64% and others For Radio Service Corp interests see Corp of President, Church of Jesus Christ of Latter Day Saints in "Group Ownership" Network ABC-TV (secondary), CBS-TV (primary)
Rep Hollingbery Color facilities' network
Highest hour rate \$275
Executives A W Schwieder, pres, C N. Layne, gen mgr, Claude Cain, sales mgr, Roy Southwick, prog mgr, Bob Jamison, prom mgr, Carroll R Secrist, chief engr Washington atty McKenna & Wilkinson Radio affiliate KID

KID-TV Translators: K70AS Salmon, Ida.,

Radio amniate KID

KID-TV Translators: K70AS Salmon, Ida.,
Lemhi Tv Corp, c/o Charles Herndon, Salmon,
Ida, K72AO Jackson, Wyo, Jackson Hole
Translator Inc, c/o David Cheney, Jackson,
Wyo, K70AX Pinedale, Wyo, Town of Pinedale, c/o Glen W. Wise, Pinedale Power &
Light Co, Pinedale, Wyo

KIFI-TV (target date not set) ch. 8.
Address. P. O Box 2148 Phone. Jackson 3 1171.
Licensee: Eastern Idaho Broadcasting and Television Co. (original owner).
Ownership: J. Robb Brady Trust Co., 91663%; Edwin F. McDermott, 8.333% and others.

ners. Rep: Gill-Perna. Executives: J. M. Brady, pres & gen mgr. Washington atty' John Midlen Radio affiliate: KIFI.

JEROME, Jerome County (ch. 17)

KELLOGG, Shoshone County (ch. 33-)

LEWISTON, Nez Perce County (ch. 3-)

-13 8 kw KLEW-TV (Dec. 1956) ch 3; power—13 8 kw visual, 692 kw aural; antenna height—1,260 feet above average terrain, 303.5 feet above Address: P. O. Box 615 Phone: Sherwood

Address: F. C. 253 3-5581. Licensee Cascade Broadcasting Co (original

owner),
Ownership: See Cascade Broadcasting Co.
stations in "Group Ownership."
Network' CBS-TV (primary), NBC-TV

Network' CBS-1v (primary), (primary). Color facilities: network. Highest hour rate' \$175 Executives' Ben Shropshire, gen mgr (head-quartered at KEPR-TV Pasco, Wash)

KLEW-TV Translator: K75AE Grangeville, Cottonwood, Crangmont and Nez Perce, Ida., Central Idaho Tv Inc., c/o Fred Jessup, Grangeville, Ida.

MOSCOW, Latah County (ch. 12:, *15)

NAMPA, Canyon County (ch. 6, 12+)

KCIX-TV (Nov 9, 1958) ch 6; power—8 32kw visual, 4.17kw aural; antenna height—340 feet above average terrain, 315 feet above

ground.

Address: 315 N. 8 St Phone 4-8311.
Licensee: Hagadone Broadcasting Co (original owner).

Ownership: Roger L and Ellen D Hagadone, 100%
Rep Weed
Highest hour rate: \$150
Executives Roger L Hagadone, pres & gen
mgr Ralph F Frazer, coml mgr, Jesse B
Godfrev, program dir Godfrey, program dir Washington atty Dow, Lohnes & Albertson.

PAYETTE, Payette County (ch. 14+)

POCATELLO, Bannock County (ch. 6-, 10)

KTLE (July 2, 1959) ch. 6, power—70.8kw visual, antenna height—990 feet above average terrain, 153 feet above ground.
Permittee KBLI Inc (original owner)
Ownership. Granite District Radio Broadcasting Corp (KNAK Salt Lake City, KBLI Blackfoot, Ida) 100% Granite is owned by the following Howard D Johnson, 2849%; Lucile M Johnson, 2847%, Gage R Anderson and family, 1833%; L John Miner, 872%, Fullmer H. Latter, 938%, C. Nello Westover, 218%

Rep Forjoe Tv.
Highest hour rate \$200.
Executives Howard Johnson, pres, L John Miner, exec dir, Gloria Dillard, mgr, Tom Thompson, prog dir.

KGTV (not on an, target date unknown) ch 10. Permittee Sam H Bennion

PRESTON, Franklin County (ch. 41)

REXBURG, Madison County (ch. 27+)

RUPERT, Minidoka County (ch. 21)

SANDPOINT, Bonner County (ch. 23-)

TWIN FALLS, Twin Falls County (ch. 11, 13-)

KLIX-TV (May 31, 1955) ch. 11; power—29.5 kw visual, 148 kw aural; antenna height—670 feet above average terrain, 257 feet above

670 feet above average terrain, 257 feet above ground.
Address P O Box 432. Phone: Redwood 3-5840. TWX TF2673.
Licensee KLIX Corp (acquired station May 1956)
Ownership: See A. L Glassmann Stations in "Group Ownership" Also see "Newspaper Ownership"
Network: ABC-TV (secondary), CBS-TV (primary), NBC-TV (secondary).
Coloi facilities network.
Rep. Hollingbery; Art Moore & Assoc. (northwest)
Executives Geoige Hatch, pres, Gordon Glasmann, gen mgr & film buyer, Hal Merrill, coml mgr, L L Langdon, plog dir, Robert Holt, prom mgr Mcl Crawford, news dir, Don Cederstrom, tech supvr
Washington atty: Haley, Wollenberg & Bader.
Radio affiliate: KLIX

Bader. Radio affiliate: KLIX

WALLACE, Shoshone County (ch. 27-)

WEISER, Washington County (ch. 20-)

ILLINOIS

'Non-commercial educational.

ALTON, Madison County (ch. 48)

AURORA, Kane County (ch. 75)

BELLEVILLE, Saint Clair County (ch. 54+)

BLOOMINGTON, McLean County (ch. 15-)

WBLN (suspended operation, but has not returned CP) ch 15; power—15.8kw visual; antenna height—480 feet above average terrain, 443 feet above ground.
Address P. O Box 646
Permittee WBLN Television Inc
Ownership: Worth S. Rough, 992% and others.

others

CAIRO, Alexander County (ch. 24--)

CARBONDALE, Jackson County (ch. *8)

*WSIU-TV (taiget date Jan. 1, 1961) ch 8; power—316 kw visual, 158 kw aural, antenna height—860 feet above average terrain, 903 feet above ground Address Southern Illinois U. Phone: Glenview 3-2121.

Licensee: Board of Trustees of Southern Illinois U (original owner).

Executives: Delyte W. Morris, pres, Southern Illinois U.; Buren C. Robbins, gen mgr, Julian Emlen, chief engr.

Radio affiliate. *WSIU (FM).

CENTRALIA, Marion County (ch. 32+, 59+)

CHAMPAIGN-URBANA, Champaign County (ch.

CHAMPAIGN-URBANA, Champaign County (ch. 3+, *12-, 21, 27, 33)

WCHU (April 24, 1959) ch 33; power—5.5kw visual, 2 96kw aural; antenna height—140 feet above average terrain, 133 feet above ground. Address: Inman Hotel, 17 E University Ave Phone Fleetwood 2-7673

Licensee. Plains Television Corp. (original owner)

Ownership See H & E Balaban Stations and Transcontinental Properties Inc in "Group Ownership"

Network: NBC-TV (primary)

Rep Young Television (sold in conjunction with WICS Springfield, Ill)

Highest hour rate (see WICS Springfield. Ill)

Ill).

Executives Elmer Balaban, pres, Milton D
Friedland gen mgr, Warren King, coml mgr;
H. J Hoskins, prog dir & film buyer, Mildred
Miller, prom mgr Doug Kimball, news dir,
Jerry Merritt, chief engr
Washington atty. McKenna & Wilkinson.

WCIA (Nov 14, 1953) ch 3; power—100 kw
visual, 501 kw aural, antenna height—940
feet above average teirain, 981 feet above
ground

ground
Address 509 S Nell Phone Flectwood
6-8333 TWX CN 7215
Licensee Midwest Television Inc. (original

Licensee Midwest Television inc. (Original owner).

Ownership: See Midwest Television and Lindsay-Schaub Newspapers Stations in "Group Ownership" See also "Newspaper Ownership" Network CBS-TV (primary).
Rep Hollingbery Color facilities network.
Highest hourly rate \$1,000.
Executives August C Meyer, pres Guv Main, vp & dir of sales; James Frielding asst sec-treas & prod mgr, John Ketterer, film dir & buyer; Leonard Davis, natl sales mgr, Dick Wright, news dir, Bob Myers, chief engr Washington atty Covington & Burling
*WILL-TV (Aug. 1, 1955) ch. 12; power—

*WILL-TV (Aug. 1, 1955) ch. 12; power—457 kw visual, 229 kw aural; antenna height—160 feet above average terrain, 177 fcet above ground.

Address 228 Gregory Hall Phone Empire 7-6611, Ext 3391 Licensee U of Illinois Board of Trustees

7-6611, Ext 3391
Licensee: U of Illinois Board of Trustees (original owner)
Video tape Ampex,
Executives David Dodds Henry, pres; Frank
E. Schooley, gen mgr; Jack Crannell, prog dir;
Ursula Maksic, film buycr; Darrell Blue, prom mgr; Henry Lippold, news dir; Rob R Beldon, chief engr.
Washington atty Dow, Lohnes & Albertson.
Radio affiliate *WILL-AM-FM.

CHICAGO, Cook County (ch. 2-, 5, 7, 9+, *11, 20, 26, 32, 38, 44)

20, 20, 32, 38, 44)

WBBM-TV (Aug 1940) ch 2; power—100 kw visual, 50 kw aural; antenna height—650 feet above average terrain, 683 feet above ground Address: 630 N McClurg Court, zone 11. Phone Whitehall 4-6000 TWX CG 3200 Licensee Columbia Broadcasting System (acquired station Feb 9, 1953)

Ownership See CBS Owned Stations in "Group Ownership"
Network CBS-TV (primary)
Rep CBS Television Spot Sales
Color facilities: network
Highest hour rate: \$4,500
Video tape. Ampex (2).
Executives: Clark B. George, vp & gen mgr, Edward R. Kenefick, gen sales mgr; Charles E Hinds Jr., prog dir, film buyer; Virgil Mitchell, dir of sales prom & information services; William G. Garry, news & public affairs dir, Luther A. Pierce, technical operations dir services; affairs dir, Luther A. 1... tions dir Radio affiliate WBBM.

WBKB (Sept 17, 1948) ch. 7, power—316 kw visual, 158 kw aural, antenna height—630 feet above average terrain, 658 feet above ground Address 190 N State St., zone 1. Phone Andover 3-0800. TWX CG 1440.

Licensee American Broadcasting-Paramount Theatres, Inc (acquired station February 1953)

See ABC Owned Stations in Ownership.

Ownership. See ABC Owned Stations in "Group Ownership."
Network ABC-TV (primary).
Rep Blair-Tv.
Highest hour rate: \$4,000.
Video tape Ampex
Executives Sterling C. Quinlan, vp. Matthew E Vieracker, gen mgr; Clar W. Heider, natl spot sales mgr; Dan Schuffman, prog dir, Ralph Andrews, film dir, James Ascher, prom mgr, Con O'Dea, news dir, William P. Kusack, chief engr.
Washington atty. McKenna & Wilkinson.
Radio affiliate. WLS, WENR-FM.
WEHS-TV (granted Jan 8, 1953: not on the

Radio affiliate. WLS, WENR-FM.

WEHS-TV (granted Jan 8, 1953; not on the air; target date unknown) ch. 26; power—219kw visual; antenna height—600 feet above average terrain, 627 feet above ground.

Address: 3350 South Kedzie Ave.
Permittee: WHFC Inc.
Ownership: Richard W. Hoffman, 75%; Rose M. Hoffman, sister, 25%. Mr. Hoffman is also publisher of tri-weeklies Cicero Life, Berwyn Life, Stickney Life and Community Reporter (Chicago). Also see "Newspaper Ownership" Radio affiliate: WHFC, WEHS (FM) Cicero Washington atty: Kirkland, Ellis, Hodson, Cliaffetz & Masters.

WGN-TV (April 5, 1948) ch. 9: power—316

Chaffetz & Masters.

WGN-TV (April 5, 1948) ch. 9; power—316 kw visual, 158 kw aural; antenna height—870 feet above average terrain, 914 feet above ground.

Address 441 N Michigan Ave., zone 11 Phone. Michigan 2-7600 TWX CG 561.

Licensee: WGN Inc (original owner).

Ownership See Tribune Co. Stations in "Group Ownership." Also see "Newspaper Ownership"

Rep Petry

Color facilities local film, local live, local slides.

Color facilities local film, local live, local slides.
Highest hour rate \$2,600
Video tape: Ampex (2)
Executives: J Howard Wood, pres; Ward L Quaal, vp & gen mgr; Daniel D. Calibraro, asst to gen mgr, Ben Berentson, gen sales mgr, Edward Warren, prog dir & film buyer, Charles Wilson, prom mgr; Thomas Foy, news dir; Carl J Meyers, chief engr; James Hanlon, public relations mgr.
Washington atty Kirkland, Ellis, Hodson Chaffetz & Masters
Radio affiliate: WGN
wnbo (Jan 1948) ch. 5; power—100 kw

WNBQ (Jan 1948) ch. 5; power—100 kw visual, 50 l kw aural: antenna height—710 feet above average terrain, 747 feet above ground.

Address Merchandise Mart, zone 54. Phone Superior 7-8300 TWX Chgo 3 & 4.
Licensee: National Broadcasting Co. (original owner)

Licensee' National Broadcasting Co. (original owner)
Ownership' See NBC Owned Stations in "Group Ownership"
Network NBC-TV (primary).
Rep' NBC Spot Sales
Color facilities' network, local film, local live, local slides
Highest hour rate \$4,500
Video tape Ampex (2, color)
Executives Robert E. Kintner, pres, NBC, Lloyd E Yoder, vp & gen mgr; Robert Lemon, station mgr; George Diefenderfer, sales mgr
Harry Trigg, prog mgr, Norman Cissna, local sales mgr, Stanley Brightwell, film buver. John M Keys, advertising prom dir; Alfred Lewis, business mgr & dir of operations, Frank Jordan, news dir; Chet Campbell, publicity mgr, Howard C Luttgens, dir of technical operations

operations Washington atty Cahill, Gordon, Renidel &

Radio affiliate: WMAQ-AM-FM

WTLE (Evanston) (not on the air; granted Aug. 12, 1953; target date unknown) ch. 32, power—24kw visual, antenna height 160 feet above average terrain, 233 feet above ground. Address 2201 Oakton St., Evanston. Permittee: Northwestern Tv Broadcasting Corp.

Permittee: Nothingson Permittee: Nothingson D Pfaff, 50%; Howard S Martin, 50%
Washington atty: Miller & Schroeder Radio affiliate WNMP Evanston

Radio affiliate WNMP Evanston ***WTTW (Sept. 5, 1955) ch 11; power—275 kw visual, 141 kw aural, antenna height—590 feet above average terrain, 617 feet above

ground
Address: 1761 E Museum Dr. zone 37
Phone: Museum 4-3800
Licensee: Chicago Educational Television
Assn (original owner)
Video tape: Ampex (2).
Executives. Edward L. Ryerson, pres Dr
John W Taylor, gen mgr Chalmers Marquis,
prog dir; Robert Seipp, film dir, Edward L.
Morris, prom mgr, Patricia Hanson, news dir;
Duane Weise, chief engr.

DANVILLE, Vermilion County (ch. 24)

WICD (December 1953) ch. 24; power— 13 2kw visual, 7 08kw aural; antenna height— 410 feet above average terrain, 445 feet above

ground.
Address: 1500 N. Washington Ave. Phone:
Hickory 2-1701. TWX 8288.
Licensee: Plains Television Corp (acquired station July 1960)
Ownership: See Transcontinental Properties

Gaguine

Stations and Balaban Stations in 'Group Ownership''
Network ABC-TV (primary).
Rep Everett-McKinney
Highest hour rate \$150 film, \$175 live.
Executives Max Shaffer, station mgr.
Washington atty McKenna & Wilkinson.

DECATUR, Macon County (ch. 17 23+)

WTVP (Aug 16, 1953) ch 17, power—174 kw visual, antenna height—540 feet above average terrain, 602 feet above ground.

Address P O Box 631. Phone 8-4301. TWX 7256

Address P O Box 531. Phone 8-1301. TWX
7256
Licensee Piarrie Television Co (acquired station May 28, 1958)
Ownership: George A Bolas, 30%, Gilbert C. Swanson, 15%, W Claike Swanson, 15%; W. J Mchdwards, 6%, W L Shellabarger, 5% and others Sale to Metropolitan Broadcasting Corp. pending FCC approval
Network ABC-TV (primary).
Rep Gill-Perna
Highest hour late \$400
Executives George A Bolas, pies Bob King, gen mgr, Jack Kussart, prog dir & film buyer; Dale Colemin, news dir; Hubert F Abfalter, chief engr
Washington atty Koten & Buit

DE KALB, De Kalb County (ch. *67)

DIXON, Lee County (ch. 47+1)

ELGIN, Kane County (ch. 83)

FREEPORT, Stephenson County (ch. 23)

GALESBURG, Knox County (ch. 77)

HARRISBURG, Saline County (ch. 3, 22)

WSIL-TV (Dec 1953) ch 3, power—100 kw visual, 50 kw aural, antenna height—860 feet above average terrain, 859 5 feet above ground. Address: Television Bldg Phone Clearbrook 3-7922 TWX 8159 Licensee Turner Farrar Assoc (original

Licensee Turner Failed Average (1997)
Ownership Mis Oscar L. Turner and son, 70%, Charles O Farrar, 25%; Henry Horning, 5% Same group owns Illinois the tic chain. Network ABC-TV (primary).
Rep Meekel Hydhest hour rate \$350

Rep Meeker

Highest hour rate \$350

Executives O L Turner, gen mgi & film buyer, Bill Pater, piog dir, Fred Cline news dir, Charles Gilliam, chief engi
Washington atty McKenna & Wilkinson

JACKSONVILLE, Morgan County (ch. 49-)

JOLIET, Will County (ch. 48+)

KANKAKEE, Kankakee County (ch. 14)

KEWANEE, Henry County (ch. 60-)

LA SALLE, La Salle County (ch. 35)

WEEQ-TV (Nov 7, 1957) ch. 35 power— 15 11kw visual 8 52kw aural, antenna height— 440 feet above average terrain, 448 feet above

Address 2907 Springfield Rd., E Peoria, Ill. Licensee West Central Broadcasting Co.

Licensee West Central Broadcasting Co. (oliginal owner)
Ownership. See Kerr-McGee Stations in "Group Ownership."
Network NBC-TV (primary). WEEQ-TV is a safellite of WEEK-TV Peoria
Washington atty Fly, Shuebruk, Blume & Gaguing

Gaguine LINCOLN, Logan County (ch. 53+)

MACOMB, McDonough County (ch. 61+)

MARION, Williamson County (ch. 40)

MATTOON, Coles County (ch. 46-) MOLINE (See DAVENPORT, IOWA)

MT. VERNON, Jefferson County (ch. 38-)

OLNEY, Richland County (ch. 16-)

PEKIN, Tazewell County (ch. 69+)

PEORIA, Peoria County (ch. 19, 25+, 31+, *37-, 43+)

WEEK-TV (Feb 1, 1953) ch 43; power—371 kw visual, 186 kw aural, antenna height—710 feet above average terrain, 601 feet above

ground.

Address 2907 Springfield Rd, East Peoria, Ill Phone Peoria 6-2167, TWX PE 8515
Licensee: West Central Broadcasting Co. (original owner),
Ownership See Keir-McGee Stations in "Group Ownership"
Network NBC-TV (primary)
Rep Headley-Reed. (WEEK-TV sold in combination with its satellite WEEQ-TV LaSalle, Ill)

bination with its sacratill bination with its sacratill)

Color facilities network Highest hour rate: \$600 Executives Sen. Robt. S. Kerr, pres; Fred C. Mueller, vp & gen mgr, John Leslie, coml mgr, Vic Fletcher, prog dir; Fred Mueller & Vic Fletcher, film buyers; Russ Ehresman, prom mgr, Chuck Harrison, news dir; Wayne Lovely, chief engr.

Washington atty: Fly, Shuebruk, Blume & Gaguine.

1960 BROADCASTING YEARBOOK • PAGE A-39



R-E-M-A-R-K-A-B-L-E ROCKFORD

TOPS IN . . . POPULATION RETAIL SALES . . . NEW HOMES

AND . . . IN THIS RICH AGRICULTURAL AND IN-DUSTRIAL HEARTLAND OF MID-AMERICA . . .

ARB MAR. And NIELSEN APR.

-AGREE-WREX-TY DOMINATES **ROCKFORD AREA VIEWING**

- AT NIGHT 49 of the Top 50 Shows
- IN THE DAYTIME All 20 of the Top 20 Shows
- TOP WESTERNS 7 of the Top 8
- TOP FAMILY SHOWS All 5 of the Top 5 Shows



TV Stations CONTINUED

ILLINOIS CONTINUED

WIRL-TV (not on air; granted June 27, 1956) ch. 8 (FCC move to ch. 25 is now in court).

Address: 115 N. Jefferson St.
Permittee: WIRL Television Co.
Ownership: Timothy W. and Katherine A.
Swain, 44%; John H. and Edward J. Altorfer, 44%; Paul C. Brines, 4%; Rudolph Luukinen, 4%. treasury, 4%.
Washington atty: Fisher, Wayland, Duvall & Southmayd.
Radio affiliate: WIRL.

Radio affiliate: WIRL.

WMBD-TV (Jan. 1, 1958) ch. 31; power—678
kw visual; antenna height—670 feet above
average terrain, 609 feet above ground.
Address: 212 SW Jefferson Ave. Phone:
6-0711. TWX 8577.
Licensee: Midwest Television Inc. (acquired
station June 1960).
Ownership: See Midwest Television Stations
in "Group Ownership." See also "Newspaper
Ownership."
Network: CBS-TV (primary)
Rep: Peters, Griffin, Woodward.
Color facilities: network.
Highest hour rate: \$500.
Executives: Harold Sundburg, gen mgr.
Washington atty: Pierson, Ball & Dowd.
Radio affiliate: WMBD-AM & FM.

Radio affiliate: WMBD-AM & FM.

WTVH (Oct. 20, 1953) ch. 19; power—186kw visual, 100kw aural; antenna height—660 feet above average terrain, 656 feet above ground. Address: 621 Main St. Phone: 699-7211. TWX PE 8590.

Licensee: Metropolitan Broadcasting Corp. (acquired station Feb. 11, 1960).

Ownership: See Metropolitan Broadcasting Stations in "Group Ownership."
Rep: Blair Tv Assoc.
Highest hour rate: \$600.
Color facilities: network.
Executives: John W. Kluge, pres: Donn R. Colee, vp & gen mgr; H. Eugene Dybvig, prog dir; Wallace Wurz, chief engr.

Washington atty: Dow, Lohnes & Albertson.

QUINCY, Adams County (ch. 10-, 21+)

KHOA-TV (see Hannibal, Mo.).

WGEM-TV (Sept. 3, 1953) ch 10; power—316 kw visual, 158 kw aural; antenna height—780 feet above average terrain, 673 feet above

Address Hotel Quincy. Phone: Baldwin 2-40. TWX Quincy 7080. Licensee: Quincy Broadcasting Co. (original

Owner).
Ownership: Quincy Papers Inc. (Quincy Herald Whig). See "Newspaper Ownership"
Network: NBC-TV (primary), ABC-TV (sec-

Network: NBC-TV (primary), ABC-TV (secondary).
Rep: Young Television.
Color facilities: network, local film.
Highest hour rate: \$400.
Executives: T. C. Oakley, pres: Joe Bonansinga, vp & gen mgr; J. Ben Stewart, coml mgr; Fred Colgan, prog dir; Hal Heidbreder, adv dir; Charlie Griffith, news dir, Frank Laughlin, chief engr.
Washington atty: Dow, Lohnes & Albertson.
Radio affiliate: WGEM-AM-FM.

ROCKFORD, Winnebago County (ch. 13+, 39+,

WREX-TV (Oct. 1, 1953) ch. 13; power—229 kw visual, 115 kw aural; antenna height—710 feet above average terrain, 652 feet above ground.
Address: Auburn & Winnebago Roads. Phone: Woodland 8-1813. TWX Winnebago 7648.
Licensee: Greater Rockford Television Inc. (original counse).

Coriginal owner).
Ownership: Rockford Broadcasters Inc. (WROK Rockford), 22.8%; L. E. Caster estate, 19%; Swan Hillman, 7.1%. See "Newspaper Ownership."
Network: ABC-TV (primary), CBS-TV (secondern).

ndary).
Rep: H-R Television.
Color facilities: network, local film, local

Color lacilities: network, local him, local slides.

Highest hour rate: \$550.

Executives: Swan Hillman, pres; Joe M.
Baisch, vp & gen mgr; Al Bilardello, coml mgr;
Jack Mazzie, prog dir; Jack Lightner, prom mgr; Chuck Cremer, news dir; Dick Peck, chief

Jack Mazzle, prog dir; Jack Lighther, prom mgr; Chuck Cremer, news dir; Dick Peck, chief engr.

Washington atty: Cohn & Marks.
Radio affiliate: WROK-AM-FM.

WTVO (May 3, 1953) ch 39; power—195kw visual, 97.7kw aural; antenna height—660 feet above average terrain, 691 feet above ground.
Address: P. O. Box 470. Phone: Woodland 3-5413. TWX RK 7619.
Licensee: Winnebago Television Corp. (original owner).
Ownership: H. & E. Balaban Corp., 50%; Irwin & H. W. Dubinsky, 50%. For Balaban interests see H. & E. Balaban Corp. Stations in "Group Ownership."
Network: NBC-TV (primary).
Rep: Headley-Reed Television.
Highest hour rate: \$400.
Color facilities: network.
Executives: Harry Balaban, pres; Harold Froelich, gen mgr; Gene Denari, sales mgr; Herbert H. Eckstein, chief engr.
Washington atty: McKenna & Wilkinson.

ROCK ISLAND (See DAVENPORT, IOWA)

WHBF-TV (See Davenport, Iowa).

SPRINGFIELD, Sangamon County (ch. 20+, 26-. 36-, *66+)

WICS (Sept. 17, 1953) ch. 20; power—309 kw visual, 155 kw aural; antenna height—940 feet above average terrain, 999 feet above ground. Address: 523 E. Capitol Ave., zone 15 Phone: Lakeside 8-0465.

Licensee: Plains Television Corp. (original

owner)

Ownership: Owned jointly by H. & E. Balaban Corp. and Transcontinental Properties Inc. (See listings under these names in "Group Ownership."

Network: NBC-TV (primary).
Rep: Young Television.
Color facilities. network
Highest hour rate: \$400 (sold in conjunction with WCHU Champaign, Ill.).
Executives: Elmer Balaban, pres; Milton D. Friedland, gen mgr; Warren King, coml mgr; H. J. Hoskins, prog dir & film buyer; Mildred Miller, prom mgr; Doug Kimball, news dir; Jerry Merritt, chief engr.
Washington atty: McKenna & Wilkinson.

Washington atty: McKenna & Wilkinson.

WMAY-TV (not on air; granted June 27, 1956; target date unknown) ch. 2. (ordered to change to ch. 36).

Address: Myers Bldg.
Permittee: WMAY-TV Inc.
Ownership: Lincoln Broadcasting Co. (WMAY Springfield), 50%; Lee Ruwitch, 28.5%; Richard S. Cohen, 18%, and others. Gordon Sherman and Melvin Feldman, owners of WMAY, own WHIY Orlando, Fla Mr Ruwitch is executive vice president-general mgr of WTVJ (TV) Miami.

Washington atty: Cohn & Marks.

STREATOR, La Salle County (ch. 65-)

URBANA (See CHAMPAIGN)

VANDALIA, Fayette County (ch. 28-)

WAUKEGAN, Lake County (ch. 79+)
*Non-commercial educational.

INTERESTED IN BUYING OR SELLING ONE OF THE 23 TV 48 FM 107 AM

STATIONS* OPERATING IN

ILLINOIS

CONTACT THE NEAREST OFFICE OF-HAMILTON-LANDIS

& Associates, Inc.—Nationwide Brokers

THE NEAREST OFFICE TO ILLINOIS IS-1714 Tribune Tower, Chicago-DElaware 7-2754 *As of August 1, 1960

INDIANA

*Non-commercial educational.

ANDERSON, Madison County (ch. 26+, 61)

ANGOLA, Steuben County (ch. 77)

BEDFORD, Lawrence County (ch. 68)

BLOOMINGTON, Monroe County (ch. 4, *30-,

WTTV (see Indianapolis).

COLUMBUS, Bartholomew County (ch. 42-)

CONNERSVILLE, Fayette County (ch. 88+)

ELKHART.

WSJV (See South Bend).

EVANSVILLE, Vanderburgh County (ch. 7, *9+, 14-, 50-)

14—, 50—)

WEHT (Sept. 27, 1953) ch. 50; power—155
kw visual; antenna height—590 feet above
average terrain, 537 feet above ground
Address: P. O. Box 395. Phone: Harrison
4-9215. TWX Henderson, Ky 61.
Licensee: WEHT, Inc. (acquired station Nov.
13, 1956).
Ownership: Edwin G. Richter Jr., 20.7%;
Henry S. Hilberg and family, 34.4%; Mary Jane
B. Clark, 13.8%. Same interests also own
WEOA Evansville, Ind.
Network: CBS-TV (primary)
Rep: Young Television.
Color facilities: network.
Highest hour rate: \$440.
Video tape: RCA and Ampex.

Executives: Edwin G, Richter Jr.—pres & gen mgr; Howard D. Duncan Jr., gen sales mgr & film buyer; William R. Hight, local sales mgr; Ulysses Carlini, prog dir; Priscilla Finberg, prom mgr; John Munger, news dir; Robert M. Cleveland, chief engr.
Washington atty: Koteen & Burt.
Radio affiliate: WEOA.

WFIE-TV (Nov. 9, 1953) ch. 14; power—178 kw visual; antenna height—560 feet above average terrain, 533 feet above ground. Address: 1115 Mt. Auburn Rd. Zone 12. Phone: Harrison 5-6201. TWX EV 14.

Licensee: WFIE Inc. (acquired station July 18, 1956).

Ownership: See George W. Norton stations in "Group Ownership."

Network: NBC-TV (primary).

Rep. Raymer.

Network: NBC-TV (primary).

Rep' Raymer.
Color facilities' network
Highest hour rate: \$425.
Executives' Nathan Lord, pres; E Berry
Smith, vp & gen mgr; Lee Browning, gen mgr;
Chet Behrman, program mgr & film buyer;
Jerry Wichser, prom. mgr; Paul Kelley, chief engr.
Washington atty: Segal & Marmet.

WTVW (Aug. 21, 1956) ch. 7; power—316 kw visual, 158 kw aural; antenna height—578 feet above average terrain, 569 feet above ground. Address: 405 Carpenter St. Zone 8. Phone: Harrison 2-1121. TWX EV 28.

Licensee: Evansville Television Inc. (original

Licensee: Evansville Television Inc. (original owner).
Ownership: Class A (voting), Rex Schepp and wife, Dr. B. F. Schepp, 60%; Freeman Keyes, 9%; estate of George Bayard, 1%; Ferris Traylor, 16.4%; John Kreuger, 13.2%; Stephen W. Langmade, 0.4%. Class B (non-voting), Ferris Traylor, 25%; Joe O'Daniel, 40.3%; John Kreuger, 27.6%; Stephen W. Langmade, 4%; John Spencer, 19%; estate of Van Orman, .08%; Hiram Logsdon, .04%. Mr. Keyes is voting trustee for 98.6% of Class A stock. Network: ABC-TV (primary).
Rep: Hollingbery Highest hour rate: \$450.
Executives: Ferris E. Traylor, pres; Richard F. Shively, gen mgr & film buyer; James Ritter, sales mgr; Bill Hill, prog dir; John MacGregor, prom mgr; Hal Wolford, news dir; John Schuta, chief engr Washington atty: Welch, Mott & Morgan.

FORT WAYNE, Allen County (ch. 15+, 21+, *27+. 33-. 691

WANE-TV (Sept. 26, 1954) ch. 15; power—144 kw visual, 77.6 kw aural; antenna height—830 feet above average terrain, 839 feet above ground

830 feet above average terrain, 839 feet above ground.

Address: 2915 W. State Blyd., Zone 15. Phone: Anthony 9411 TWX FW 186.
Licensee Indiana Broadcasting Corp. (acquired station Oct. 10, 1956).
Ownership: See "Newspaper Ownership" and Corinthian Stations in "Group Ownership." Network: CBS-TV (primary)
Rep: H-R Television
Color facilities: network
Highest hour rate: \$500.
Video tape: Ampex.
Executives: C. Wrede Petersmeyer, pres; Reid G. Chapman, vp., gen mgr & film buyer; John J. Keenan, dir of sales; J. Larry Beau Champ, prog dir; Doug Shull, prom. mgr; Phil Wilson, news dir; C. E. Wallace, chief engr.
Washington atty: Covington & Burling.
Radio affiliate: WANE.

WKJG-TV (Nov. 21, 1953) ch. 33; power—263 v visual, 144 kw aural; antenna height—770 et above average terrain, 793 feet above ground.

reet above average terrain, 793 feet above ground.

Address: 2633 W. State Blvd. Phone Anthony 2295. TWX FW 90
Licensee: WKJG Inc. (acquired station April 14, 1957)
Ownership: See "Newspaper Ownership" and Truth Publishing Co. in "Group Ownership."
Network: NBC-TV (primary).
Rep: Branham.
Color facilities: network
Highest hour rate: \$500.
Executives: John F. Dille Jr., pres; Edward G. Thoms, vp & gen mgr; Carleton B. Evans. coml mgr; Calo O. Mahlock, prog dir; Hilliard Gates, asst mgr & sports dir; Wayne Rothgeb, farm dir; Jack Gray, news dir; Eugene A. Chase, chief engr.
Washington atty: Dow, Lohnes & Albertson.
Radio affiliate: WKJG.

Radio affiliate: WKJG.

WPTA (Roanoke) (Sept. 28, 1957) ch. 21; power—110 kw visual, 55 kw aural; antenna height—760 feet above average terrain, 770 feet above ground Address: 3333 Butler Rd., Fort Wayne, Ind. Phone: Anthony 7125 TWX FW 96 U. Licensee: Sarkes Tarzian (original owner). Ownership: See Sarkes Tarzian Stations in "Group Ownership."
Network: ABC-TV (primary)
Rep: Young Tv
Highest hour rate: \$500.
Executives: Sarkes Tarzian, gen mgr; Richard Morgan, acting gen mgr & national sales mgr; Ralph Latham, local sales mgr; Charles W. Smith, film buyer; Larry Frerk, prom mgr; Tom Atkins, news dir; Jerry Bower, chief engr. Washington atty: A. L. Stein.
Radio affiliate: WPTH-FM.

GARY, Lake County (ch. 50, *66)

HAMMOND, Lake County (ch. 56-)

INDIANAPOLIS, Marion County (ch. 6, 8-, 13--, *20--, 39, 67--)

WFBM-TV (May 30, 1949) ch. 6; power— 100 kw visual, 50 kw aural; antenna height— 990 feet above average terrain, 1,019 feet above

ground.

Address: 1330 N. Meridian St, Zone 2. Phone:
Melrose 4-8521. TWX IP 99.
Lucensee: Twin State Broadcasting Inc (acquired station May 23, 1957).

Ownership: See "Newspaper Ownership" and Time Inc. Stations in "Group Ownership."
Network: NBC-TV (primary).
Rep: Katz
Color facilities: network, local film, local live, local slides

Color facilities: network, local film, local live, local sildes
Highest hour rate: \$1,550.
Video tape: RCA
Executives: Weston C Pullen Jr, pres; Eldon
Campbell, gen mgr; Don Menke, mgr; Hugh
Kibbey, coml mgr; Warren Wright, prog dir;
Bill Fagan, film buyer; John F. Huribut, prom
& public relations dir; ; K. C. Strange, prom
mgr-television, Robert Gamble, news dir; Robert Flanders, chief engr, technical; Kelly Robbins, chief engr, operation.
Washington atty: Pierson, Ball & Dowd
Radio affiliate: WFBM-AM-FM.
WISH.TV (Julv 1. 1954) ch 8: power—316

Radio affiliate: WFBM-AM-FM.
WISH-TV (July 1, 1954) ch 8; power—316
kw visual, 158 kw aural; antenna hegiht—990
feet above average terrain, 997 feet above
ground.
Address. 1440 N. Meridian St, Zone 2. Phone:
Melrose 4-6411. TWX IP-276.
Licensee: Indiana Broadcasting Corp. (acquired station: Nov. 15, 1956).
Ownership: See "Newspaper Ownership" and
Corinthian Stations in "Group Ownership."
Network: CBS-TV (primary)
Rep: H-R Television
Color facilities: network, local film, local
slides.

Color facilities: network, local film, local slides.
Highest hour rate: \$1,400.
Video tape. Ampex.
Executives C. Wrede Petersmeyer, pres;
Robert B. McConnell, vp & gen mgr, Johnston
F. Northrop, treas; Joseph E Lake, coml mgr;
David L. Smith, prog dir, Robert H. Salk, sec;
Ray Reisinger, prom dir; Richard T. Hickov,
news dir; Stokes Gresham, chief engr.
Washington atty: Covington & Burling,
Radio affiliate WISH-AM-FM.
WI.WI (Oct 30, 1957) ch 13; power—297kw

WIWI (Oct 30, 1957) ch 13; power—297kw visual; antenna height—976 feet above average terrain, 1022 5 feet above ground.
Address: 1401 N. Meridian St., zone 2. Phone: Melrose 9-2311. TWX IP 347

Melrose 9-2311. TWX IP 347
Licensee: Crosley Broadcasting Corp. (original owner).
Ownership See Crosley Broadcasting Corp. in "Group Ownership"
Network: ABC-TV (primary).
Rep: Crosley Broadcasting National Sales;
Bomar Lowrance, Tracy Moore.
Highest hour rate \$1,300.
Color facilities: network; local film, local live, local slides
Executives James D. Shouse, chmn; Robert E. Dunville, pres; John B. Babcock, gen mgr & film buyer; Forrest Boyd, news dir; Norman Nixon, chief engr.
Washington atty: Hogan & Hartson.

washington atty: Hogan & Martesin.

WTTV (Bloomington) (Nov. 11, 1949) ch. 4;
power—44 6 kw visual, 23.3 kw aural; antenna
height—1,250 feet above average terrain, 1,225
feet above ground.
Address: 3490 Bluff Road, Indianapolis.
Phone: State 7-2211 TWX IP 74.
Licensee: Sarkes Tarzian Inc. (original ownar).

Licensee: Sarkes Tarzian Inc. (Original er).

Ownership: See Sarkes Tarzian Stations in "Group Ownership."

Rep' Young Television
Highest hour rate \$500.
Video tape: Ampex (2).
Executives: Sarkes Tarzian, pres; Robert G.
Holben, gen mgr; William Thomas, gen sales mgr; Arthur R. Hook, prog & prom mgr; Fred J. Molchin, dir of engineering.
Washington atty: A. L. Stein.

JASPER, Dubois County (ch. 19+)

KOKOMO, Howard County (ch. 29+)

LAFAYETTE, Tippecanoe County (ch. 18, *47, 59)

WFAM-TV (May 8, 1953) ch. 59 (CP for ch. 18); power—162kw visual, 89.1kw aural; antenna height—630 feet above average terrain, 637 feet above ground.
Address: McCarty Lane. Phone: Gibson 7-2186. TWX 481.
Licensee: Sarkes Tarzian Inc. (acquired station June 1959).
Ownership: See Sarkes Tarzian Stations in "Group Ownership."

Ownership: See Sarkes Tarzian Stations in "Group Ownership."
Network: ABC-TV (secondary); CBS-TV (primary), NBC-TV (secondary).
Rep: Rambeau, Vance, Hopple Inc.
Highest hour rate: \$150.
Color facilities network.
Executives: Sarkes Tarzian, pres.

LEBANON, Boone County (ch. 79+)

LOGANSPORT, Cass County (ch. 51)

MADISON, Jefferson County (ch. 25-)

MARION, Grant County (ch. 31)

MICHIGAN CITY, La Porte County (ch. 62+)

MUNCIE, Delaware County (ch. 49, *55+, 71) WLBC-TV (May 8, 1953)ch. 49; power-14.1 kw visual, 7.08 kw aural; antenna height—500 feet above average terrain, 542 feet above ground.

Address: P. O. Box 271. Phone: Atlas 8-4403.
Licensee: Tri City Radio Corp. (original

Licensee: Tri City Radio Corp. (original owner).
Ownership: Donald A Burton, 51%; William F. Craig, 465%, and others.
Network NBC-TV (primary), ABC-TV (secondary), CBS-TV (secondary).
Rep. Hal Holman Color facilities: network.
Highest hour rate \$225.
Executives: Don Burton, gen mgr; Bill Craig, prog mgr, film buyer & coml mgr; Patrick S. Finnegan, chief engr.
Washington atty: John H. Midlen Radio affiliate: WLBC and WMUN(FM)

PLYMOUTH, Marshall County (ch. 34-)

PRINCETON, Gibson County (ch. 52+)

WRAY-TV (not on air, suspended operation but has not turned in construction permit): ch. 52; power—166kw visual.

Permittee Southern Indiana Telecasting Inc. Ownership M R Lankford, 62 6% Mr. Lankford also owns WDQN DuQuoin, Ill.
Washington atty: Leon L. Sclawy.
Radio affiliate: WRAY-AM-FM.

RICHMOND, Wayne County (ch. 32-)

ROANOKE, Huntington County

WPTA (see full listing under Fort Wayne, Ind.)

SHELBYVILLE, Shelby County (ch. 58+)

SOUTH BEND, Saint Joseph County-ELKHART, Elkhart County (ch. 16, 22, 28+, *52)

WNDU-TV (July 15, 1955) ch 16; power—
234 kw visual, 141 kw aural; antenna height—
580 feet above average terrain, 556 feet above eround

580 feet above average terrain, 556 feet above ground
Address: P. O Box 989. Phone: Central 3-7111. TWX 8773
Licensee: Michiana Telecasting Coip. (original owner).
Ownership: U. of Notre Dame du Lac, 100%; voted by Rev Edmund P. Joyce.
Network: NBC-TV (secondary)
Color facilities network.
Highest hour rate: \$500
Rep: Venard, Rintoul & McConnell
Video tape: Ampex (2).
Executives: Rev. Theodore M. Hesburgh CSC, pres; Wm Thomas Hamilton, gen mgr & comi
mgr; Ted Doyle, prog dir & film buyer; Walter
Purcell, prom mgr, Robert H Young, news dir;
Bazil O'Hagan, asst gen mgr & chief engr.
Washington atty: Dempsey & Koplovitz.
Radio affiliate: WNDU.
WSBT-TV (Dec. 21, 1952) ch. 22; power—234

WSBT-TV (Dec. 21, 1952) ch. 22; power—234 kw visual, 137 kw aural; antenna height—530 feet above average terrain, 464 feet above ground

odnu Address: 300 W. Jefferson Blvd, Zone 1. Ione Central 3-3141. TWX 8762. Licensee: South Bend Tribune Newspaper Address
Phone Central 3-3141. TWX 8102.
Licensee: South Bend Tribune Newspaper (original owner)
Ownership: South Bend Tribune Publishing
Co (See "Newspaper Ownership.")
Network: CBS-TV (primary)
Pen: Raymer

Network CBS-TV (primary)
Rep' Raymer
Color facilities: network
Highest hour rate \$500.
Video tape RCA
Executives: Franklin D. Schurz, pres; Neal
B. Welch, gen mgr, Wilbur Darch, comi mgr;
Robert Frain, prog dir, Walter Sweitzer, film
buyer; Norbert J Gassensmith, prom mgr;
Robert M. Hoyt, news dir; Arthur R. O'Neil,
asst station mgr.
Washington atty: Hogan & Hartson,
Radio affiliate: WSBT.

WSJV (Elkhart) (March 15, 1954) ch. 28:

Radio affiliate: WSBT.

WSJV (Elkhart) (March 15, 1954) ch. 28; power—204kw visual; antenna height—690 feet above average terrain, 649 feet above ground, Address: Box 28, South Bend, Ind. Phone: Sound Bend: Central 2-2828, Elkhart: Jackson 2-1518 TWX Elk 8713.

Licensee: Truth Pub. Co. (original owner). Ownership: See "Newspaper Ownership" and Truth Publishing Co in "Group Ownership." Network: ABC-TV (primary). Rep: H-R Television.

Highest hour rate: \$400.

Executives: John F. Dille Jr., pres; Paul C. Brines, vp & gen mgr; Edwin J. Lasko, asst. mgr & film buyer; Vince Doyle, natl sls mgr; Don Fuller, local & regional sls mgr; W. Forrest Morrow, program & production mgr; Marilyn Lee, promotion mgr; Sam Hall, news dir; Lester Zellmer, chief engr.

Washington atty: Dow, Lohnes & Albertson, Radio affiliate. WTRC-AM-FM Elkhart.



Ty Stations CONTINUED NDIANA CONTINUED

TELL CITY, Perry County (ch. 78)

TERRE HAUTE, Vigo County (ch. 2+, 10, *57+, 63-, 73+)

WTHI-TV (July 20, 1954) ch 10 power—316 kw visual, 158 kw aural, antenna height—480 feet above ground

ground
Address 918 Ohio St Phone Crawford 9481
TWX TH 1
Licensee Wabash Valley Broadcasting Corp
(original owner)
Ownership Anton Hulman Jr, 76 65%, J R.
Cloutier, 13 35%, Henry P Smith, 5%, J M
Higgins, 5%
Network CBS-TV (primary), ABC TV (secondary)

Network CBS-TV (primary), ABC TV (secondary)
Rep Bolling Co
Color facilities network
Highest hour rate \$700
Executives Anton Hulman Jr, prcs, Joseph
M. Higgins, vp & gen mgr, George A Foulkes,
gen sales mgr, Ben Falber Jr, dir of radio &
tv operations & film buyer, Bill Hawkins, prom
dir; Helen Ryan news administrator, Russ
Arnold, chief negr
Washington atty Haley, Wollenberg & Bader
Radio affiliate WTHI-AM-FM

VINCENNES, Knox County (ch. 44+) WASHINGTON, Daviess County (ch. 60+)

IOWA

*Non-commercial educational

ALGONA, Kossuth County (ch. 37+1)

AMES, Story County (ch. 5, 25--)

AMES, Story County (ch. 5, 25—)

WOI-TY (Feb 21, 1950) ch. 5; power—100kw visual, 50 1kw aural, antenna height—550 feet above avcrage teriain, 579 feet above ground Address Ames, Iowa Phone. Cedar 2-3400, ext. 831. TWX 560-U.

Licensee: Iowa State U. of Science & Technology (original owner)
Network ABC-TV (primary).
Rep H-R Television Highest hour rate. \$700
Color facilities network Video tape Ampex.
Executives Dr. James Hilton, pres, Robert C Mulhall, gen mgr & film buyer, Ted Tostlebe, coml mgr Jamcs H. Davis, assoc. gen mgr & piog dir, Ron Scott, sales service & prom mgr, Keith Ketcham, chief engr.

Washington atty Cohn & Marks.
Radio affiliate WOI-AM-FM.

ATLANTIC, Cass County (ch. 45-)

BOONE, Boone County (ch. 19-)

BURLINGTON, Des Moines County (ch. 32-, 38+)

CARROLL, Carroll County (ch. 39)


GET THAT EXTRA



You know that it's the extra push that makes the difference between an average campaign and a "Red-Letter Success." You get that EXTRA PUSH when you buy WOC-TV WOC-TV effectively specializes in co-ordinating and merchandising your buy at every level - the broker, wholesaler, direct salesman, key buyer as well as the retail outlet

This "togetherness" sells products in the nation's 47th TV market. More than 2 billion dollars in retail sales ring on the retailer's cash register Over 438,000 TV homes are within the 42 counties of WOC-TV's coverage area.

B



ROCK ISLAND ILL EAST MOLINE

PETERS GRIFTIN WOODWARD INC EXCLUSIVE NATIONAL REPRESENTATIVES To the National Advertiser, WOC-TV offers the greatest amount of local programmingover 33 hours each week - and the finest talent in the area put these programs across.

Your PGW Colonel has all the facts, figures and other data as well as day by day availabilities See him today.

CEDAR RAPIDS, Linn County (ch. 2, 9-, 20-,

*26+)

**CEDAR RAPIDS, Linn County (ch. 2, 9-, 20-, **26+)

**CRG-TV (Oct. 15, 1953) ch 9; power—316 kw visual, 158 kw aural; antenna height—1,060 feet above average teirain, 1,079 feet above ground

Address First St at First Ave SW Phone Empire 4-4194 TWX CR 6114

Licensee Cedar Rapids Television Co (acquired station July, 1954)

Ownership The Gazette Company (Cedar Rapids Gazette) 100%. Also see "Newspaper Ownership"

Network ABC-TV (primary)

Rep. Branham; Harry S. Hyett (Minneapolis). Highest hour rate \$550

Executives. Joseph F Hladky Jr, pres, Redd Gardner, gen mgr, George C. Carpenter III, gen sis mgr, Paul Carter, creative dir. Bill Imwalle, production dir, Ralph D. Willey, operations dir, Edna A. Herbst, dir prom & publicity; Craig Tenney, news dir; Lad Hlavaty, chief engr

Washington atty Kirkland, Ellis, Hodson, Chaffetz & Masters

Radio affiliate KCRG

KWWL (see Waterloo, Iowa)

WMT-TV (Sept. 30, 1953) ch 2, power—100 kw visual, 50 kw aural; antenna height—1,450 feet above average terrain, 1,355 feet above ground

Address Paramount Theater Bldg Phone: Empire 4-0171 TWX CR 6111

Licensee WMT-TV Inc (original owner).

Ownership American Broadcasting Stations Inc (WMT Cedar Rapids, KWMT Fort Dodge, both Iowa), 60%; William B Quarton, 31% and others, ABS is controlled by Helen S. Mark and children with Frank S. McMillan as trustee for 43% of its stock and Mrs. Mark and Helen M Hermann as trustees for 50% of its stock

Network CBS-TV (primary)

Rep Katz

Color facilities network

Highest hour rate: \$700.

Video tape Ampex.

Executives William B Quarton pres; Lew Van Nostrand, vp sales, Douglas B Grant, vp-tv operations & film buyer, Leo F. Cole, business mgr; Richard D Pinney, prom mgr; Charles Worcester, news & public affairs dir; George P Hixenbaugh, chief engr

Washington atty Bingham, Collins, Porter & Kistler

Radio affiliate WMT

CENTERVILLE, Appanoose County (ch. 31—)

CENTERVILLE, Appanoose County (ch. 31-)

CHARLES CITY, Floyd County (ch. 18-)

CHEROKEE, Cherokee County (ch. 14)

CLINTON, Clinton County (ch. 64)

COUNCIL BLUFFS, Pottawattamie County KETV (see Omaha, Neb)

CRESTON, Union County (ch. 43)

DAVENPORT, Scott County-ROCK ISLAND, ILL., Rock Island County -MOLINE, ILL., Rock Island County (ch. 4+, 6+, 8, *30+, 42-, 68)

Island County (ch. 4+, 6+, 8, *30+, 42-, 68)

WHBF-TV (Rock Island) (July 1, 1950) ch.
1; power—100 kw visual, 50 kw aural; antenna
height—1,000 feet above average terrain, 993
feet above ground
Address Teleo Bldg, Rock Island, Ill.
Phone: 6-5441 TWX RI 181

Licensee. Rock Island Broadcasting Co.
(original owner).
Ownership: Ben H. Potter and family, 75%;
Leslie C. Johnson, 25%. Potter family owns
Rock Island (Ill) Argus and a controlling interest in KBUN Bimidji, Minn Mr. Johnson
owns 50% of WJBC Bloomington, Ill. See
"Newspaper Ownership"
Network: CBS-TV (primary), ABC-TV (secondary)

Network CBS-TV (primary), ABOLY, ondary)
Rep Avery-Knodel, Harry S. Hyett.
Color facilities network
Highest hour rate \$950
Executives Ben H Potter, pres; Leslie C.
Johnson, vp & gen mgr, Maurice Corken, asst gen mgr & dir of sales, Forest W. Cooke, prog dir & film buyer; Heber E. Darton, prom mgr; James Koch, news dir, Robert J Sinnett, chiefener

washington atty Dow, Lohnes & Albertson.
Radio affiliate WHBF-AM-FM Rock Island.

Washington atty' Dow, Lonnes & Albertson. Radio affiliate WHBF-AM-FM Rock Island.

WOC-TV (Davenport) (Oct 31, 1949) ch. 6; power—100 kw visual, 603 kw aural; antenna height—600 feet above average terrain, 625 feet above ground
Address 805 Brady St., Davenport, Iowa. Phone 3-3661 TWX DV-82
Licensee Tri-City Broadcasting Co. (acquired station Dec 31, 1959).
Ownership: See B. J. Palmer Stations in "Group Ownership."
Network NBC-TV (primary)
Rep Peters, Griffin, Woodward
Color facilities network
Highest hour rate \$950.
Executives Col B J. Palmer, pres; D. D. Palmer, vp & treas; Ralph Evans, exec vp; William D. Wagner, sec, Ernest C Sanders, resident mgr, Pax Shaffer, sales mgr, Raymond E. Guth, prog dir; Ken Wagner, film buyer; Bob Frank, news dir, Paul Arvidson, chief engr.
Washington atty Dow, Lohnes & Albertson. Radio affiliate: WOC-AM-FM Davenport.

DECORAH, Winneshiek County (ch. 44+)

Through the Bureau of Standards with

Three Barleycorns and a Nose Tip

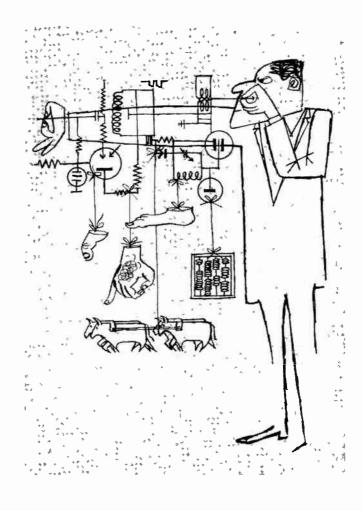
Pinch, the noun, used to be a unit of measure—the quantity of a commodity that could be taken between thumb and forefinger. An inch was the length of the terminal joint of the thumb-or the length of three barleycorns laid end to end (which, properly fermented, could be stretched to a mile). The hand, in case you have any tall horses to measure, is just what you think; equally prosaic is the origin of foot. Yard was the distance from nose tip to fingertips of a man's arm extended parallel to the ground; it was also a step's length, except to that breed apart, Yale men, who made it hallowed ground. An acre was what a yoke of oxen (and a man) could plow in a day, a rod four yoked oxen abreast. A score was a mere tally mark, an abacus a matter of sliding pebbles (not unlike devices encounted by men whose misspent youth included visits to the pool hall).

This was pretty subjective stuff. Today the length of a yard is precisely delineated by a metal rod kept by the Bureau of Standards. Its length is constant, regardless of whether Republican or Democratic nose tips are involved (although temperature variations can measurably change the length of a piece of metal). With reasonable accuracy we measure gross national product (in dollars that vary), the dimensions of Miss America (not measured in pinches), the amount of Grade A land in Iowa (25% of the nation's total—in rich acres), and the number of television sets in WMT-TV's

coverage area (426,000) and we figure that most are working.

We segue to another measurement, a modern-day manifestation slightly larger than a man's hand that, with biblical verisimilitude, grows by statistical projection. We refer to surveys. Of these there are several types, varying in depth, breadth, and method. But no matter which ones for our area you subscribe to, WMT-TV leads in all time periods from 9 a.m. until sign-off in share of audience, Sunday through Saturday.

WMT-TV. Cedar Rapids—Waterloo. CBS Television for Eastern Iowa. Affiliated with WMT Radio; KWMT Fort Dodge. National Representatives: The Katz Agency.



TY Stations CONTINUED

IOWA CONTINUED

DES MOINES, Polk County (ch. 8-, *11+, 13-,

*KDPS-TV (April 14, 1959) ch. 11; power—28.8 kw visual, 14.4 kw aural; antenna height—320 feet above average terrain, 410 feet above

320 feet abové average terrain, 410 feet above ground.
Address: 1800 Grand Ave, Zone 14. Phone: Atlantic 8-9511, Ext. 211.
Licensee: Des Moines Independent Community School District (original owner).
Video tape: Ampex.
Executives: Clifton F. Schropp, gen mgr; Ralph Joy, prog dir; Rex Stearns, film dir; Walter Alliss, chief engr
Washington atty Krieger & Jorgensen.
Radio affiliate KDPS-FM

KRNT-TV (July 31, 1955) ch. 8, power—316 kw visual, 158 kw aural; antenna height—610 feet above average terrain, 705 feet above ground
Address 9th & Pleasant, Zone 14. Phone Cherry 3-4141 TWX 279
Licensee Cowles Broadcasting Co. (original owner)

owner).

Ownership. See Cowles Stations in "Group Ownership" Also see "Newspaper Owner-

Ownership" Also see Newspaper ship."
Network CBS-TV (primary)
Rep' Katz.
Color facilities: network
Highest hourly rate. \$725.
Video tape. Ampex.
Executives Luther L Hill, pres, Robert W.
Dillon, gen mgr; Paul M Elliott, coml mgr,
Joe Hudgens, prog dir & film buyer, Richard
Devine, prom mgr, Russ Van Dyke, news dir;
Charles F, Quentin, chief engr
Washington atty Segal & Marmet.
Radio affiliate KRNT.

WWO-TV (April 15, 1954) ch. 13, power—316

WHO-TV (April 15, 1954) ch. 13, power—316 kw visual, 158 kw aural, antenna height—780 feet above average terrain, 743 feet above ground.

Address: 1100 Walnut St. Zone 7 Phone Atlantic 8-6511. TWX DM 286
Licensee, Central Broadcasting Co (original owner).

owner).

owner).

Ownership: See B. J. Palmer Stations in

"Group Ownership"

Network: NBC-TV (primary)

Rep: Peters, Griffin, Woodward.

Color facilities: network, local film, local

Cofor facilities: network, local film, local slides
Highest hour rate \$800
Video tape Ampex (color).
Executives: Col. B J. Palmer, pres; D. D.
Palmer, vp & treas; Ralph Evans, exec vp; Wm
D. Wagner, sec; Paul A. Loyet, vp & resident
mgr; W. W. Woods, asst res mgr; Robert H
Harter, sales mgr; John H. Kerrigan, prog dir
& film buyer; Robert L Scarpino, prod mgr;
John D. Shelley, news bureau mgr; Roy W.
Pratt, chief engr.
Washington atty: Dow, Lohnes & Albertson
Radio affiliate: WHO-AM-FM.

DUBUQUE, Dubuque County (ch. 56+, 62-)

ESTHERVILLE, Emmet County (ch. 24+)

FAIRFIELD, Jefferson County (ch. 54)

HAMILTON-LANDIS & ASSOCIATES, Inc. NATIONWIDE MEDIA BROKERS WASHINGTON, D. C., CHICAGO, DALLAS, SAN FRANCISCO SELL MORE RADIO & TELEVISION STATIONS IN THE MIDWEST—NEAREST OFFICE IS1714 TRIBUNE TOWER, CHICAGO 11 DELAWARE 7-2754

FORT DODGE, Webster County (ch. 21)

FORT DODGE, Webster County (ch. 21)

KQTV (Nov. 23, 1953) ch. 21, power—170 kw visual, 89 kw aural; antenna height—630 feet above average terrain, 651 feet above ground. Address: Fort Dodge. Phone: 4-0311. Licensee: Northwest Television Co. (original owner)

Ownership: Edward Breen and others. Network: NBC-TV (primary), ABC-TV (secondary), CBS-TV (secondary), CBS-TV (secondary). Rep: Pearson. Color facilities: network. Highest hour rate: \$150. Executives: Ed Breen, pres & gen mgr; Rollie Camp, coml mgr; Gene Loeffler, vp in charge operations & film buyer; Dick Johnson, prom mgr; Bob Dean, news dir; Dave Sinclair, chief engr.

engr. Washington atty: Fisher, Wayland, Duvall &

Southmayd. Radio affiliate: KVFD.

FORT MADISON, Lee County (ch. 50+)

GRINNELL, Poweshiek County (ch. 71)

10WA CITY, Johnson County (ch. *12+, 24-)

PAGE A-44 • 1960 BROADCASTING YEARBOOK

KEOKUK, Lee County (ch. 44-)

KNOXVILLE, Marion County (ch. 33-)

MARSHALLTOWN, Marshall County (ch. 49)

MASON CITY, Cerro Gordo County (ch. 3+,

MUSCATINE, Muscatine County (ch. 58)

NEWTON, Jasper County (ch. 65+)

OELWEIN, Fayette County (ch. 28)

OSKALOOSA, Mahaska County (ch. 52+)

OTTUMWA, Wapello County (ch. 15+, 63)

KTVO (see Kirksville, Mo.)

RED OAK, Montgomery County (ch. 32+)

SHENANDOAH, Page County (ch. 20+)

SIOUX CITY, Woodbury County (ch. 4-, 9, *30, 36-1

KTIV (Oct. 9, 1954) ch. 4; power—100 kw visual, 50 kw aural; antenna height—770 feet above average terrain, 633 feet above ground, Address. 10th & Grandview. Phone 80545.

Licensee: KTIV Television Co. (original

Licensee: KTIV Television Co., Something Country, Country, Country, Country, Solw. Perkins owns KSCJ Sloux City and controls Sloux City Journal and Journal-Tribune, (See "Newspaper Ownership").

Network: NBC-TV (primary), ABC-TV (secondary)

Network: NBC-TV (primary), ABC-TV (secondary).
Color facilities: network.
Highest hour rate: \$400.
Executives: Dietrich Dirks, pres & gen mgr;
Eugene Flaherty, vp & coml mgr; Don Stone,
prog dir & film buyer; Bill Mote, prom mgr;
Ken Wayman, news dir; Al Smith, chief engr.
Washington atty: Miller & Schroeder.
Radio affiliate. KSCJ.

KTIV (TV) Translators: K77AL Spencer, Iowa, Spencer Area Television Inc., Box 528; K75AL Spirit Lake, Iowa, Spencer Area Television Inc., Box 528, Spencer.

vision Inc., Box 528, Spencer.

EVTV (March 29, 1953) ch 9; power—288 kw visual; 144 kw aural; antenna height—720 feet above average terrain, 537 feet above ground. Address: 7th & Douglas Sts., Zone 1. Phone 2-2711. TWX SV 8564

**Lucensee: Peoples Broadcasting Corp. (acquired station' Dec. 1, 1957).

Ownership. See Peoples Broadcasting Stations in "Group Ownership."

Network CBS-TV (primary), ABC-TV (secondary).

Rep: Katz
Color facilities: network.
Highest hour rate: \$425.
Video tape: Ampex.

Executives: Herbert Evans, pres, Donald D. Sullivan, gen mgr; Robert Donovan, coml mgr, Clark Pollock, prog dir & film buyer, John Schambow, prom mgr; Bob Billman, news dir; Gene Cuddeback, publicity dir; Robert Engelhardt, chief engr.

Washington atty: Fly, Shuebruk, Blume & Gaguine.

Radio affiliate: WNAX Yankton, S. D.

Gaguine.
Radio affiliate: WNAX Yankton, S. D.

KVTV (TV) Translator: K74AU Spencer-Spirit Lake, Iowa, Spencer Area Television, Inc., Box 528, Spencer, Iowa.

SPENCER, Clay County (ch. 42+)

STORM LAKE, Buena Vista County (ch. 34+)

WATERLOO, Black Hawk County (ch. 7+, 16-, *22--, 46+)

KWWL-TV (Nov. 1953) ch. 7; power—316 kw visual, 158 kw aural; antenna height—1,130 feet above average terrain, 1,083 feet above ground

Address: E. 4th & Franklin, Waterloo, Phone:
Adams 4-4404. TWX WX 7517
Licensee: Black Hawk Broadcasting Co.
(original owner).
Ownership: See Black Hawk Stations in
"Group Ownership."

Color facilities: network.
Highest hour rate: \$500.
Network: NBC-TV (primary).
Rep: Avery-Knodel.
Executives: R. J. McElroy, pres; Les C. Rau
Jr., gen mgr & film buyer; Gideon Klein, coell,
mgr; John Lovett, prog dir; Don Schendel,
prom mgr; Warren Mead, news dir; Edward M.
Tink, dir of engineering.
Washington atty: Roberts & McInnis.
Radio affiliate: KWWL.

WMT-TV (see Cedar Rapids)

WEBSTER CITY, Hamilton County (ch. 27)

KANSAS

*Non-commercial educational.

ABILENE, Dickinson County (ch. 31+)

ARKANSAS CITY, Cowley County (ch. 49)

ATCHISON, Atchison County (ch. 60+)

CHANUTE, Neasho County (ch. 50-)

COFFEYVILLE, Montgomery County (ch. 33-)

COLBY, Thomas County (ch. 22-)

CONCORDIA, Cloud County (ch. 47-)

DODGE CITY, Ford County (ch. 23) KTVC (see Ensign)

EL DORADO, Butler County (ch. 55+)

EMPORIA, Lyon County (ch. 39-)

ENSIGN, Gray County (ch. 6+)

KTVC (July 24, 1957) ch. 6; power—28.2 kw visual, 14.1 kw aural; antenna height—720 feet above average terrain, 666 feet above ground.

ground.
Address: 705 Second, Dodge City, Kan. Phone Hunter 3-6666. TWX 96.
Licensee. Southwest Kansas Television Co. Ownership: Dodge City Broadcasting Co (KGNO Dodge City, Kan) and Dodge City Globe, 18%; Wendell Elliott, 56%. There are more than 600 other stockholders. (See "Newspaper Ownership").
(original owner).
Network ABC-TV (primary).
Rep: Katz.
Highest hour rate: \$130
Executives: Leigh Warner, pres; Wendell Elliott, vp, gen mgr & coml mgr; Kenneth Karr, chief engr.
Washington atty: A. L Stein.

FORT SCOTT, Bourbon County (ch. 27)

GARDEN CITY, Finney County (ch. 9, 11+)

KGLD (Nov. 5, 1958) ch. 11; power—43.3 kw visual; antenna height—800 feet above average terrain; 837 feet above ground. Address: P. O. Box 182, Great Bend, Kan. Licensee: Central Kansas Tv Co. (original

owner).
Ownership: See Tri-Circle Tv Stations in "Group Ownership."
Note KGLD operates as satellite of and sold in conjunction with KCKT (TV) Great Bend.

GOODLAND, Sherman County (ch. 10, 31)

KBLR-TV (September 11, 1958) ch. 10; power—316 kw visual, 156 kw aural; antenna height—770 feet above average terrain, 786½ feet

— 70 feet above average terrain, 785% feet above ground.

Address: Box 569. Phone: Twinoaks 9-2331.

Licensee: Tri-State Television Inc. (acquired station July 1, 1959).

Ownership: Leslie Whittemore and associates

Ownership: Lessie ates.
Network: CBS-TV (primary).
Highest hour rate \$150.
Color facilities: network.
Executives: Iron Mueller, pres; Jack Walkmeyer, station mgr.
Washington atty McKenna & Wilkinson.
Radio affiliate: KBLR.

GREAT BEND, Barton County (ch. 2, 28)

KCKT (Nov. 28, 1954) ch. 2; power—100 kw visual, 50 kw aural; antenna height—970 feet above average terrain, 100 feet above ground. Address: P. O Box 182. Phone Gladstone 3-7868. TWX GT 90
Licensee: Central Kansas Tv Co. (original owner).
Ownership: See Tri-Circle stations in "Group Ownership."
Network: NBC-TV (primary).
Rep: Bolling Co.
Color facilities: network.
Highest hour rate \$350 (includes satellites KGLD Garden City, Kan., and KOMC McCook, Neb.).

Neb.).

Executives: E. C. Wedell, pres; E. L. Kuhlman, gen mgr; coml mgr & film buyer; Bonnie Perry, prog dir: Sid Hutchins, prom mgr; Charles Harness, news dir; Herm Haefele, chief

engr. Washington atty: Cohn & Marks.

EVERLASTINGLY AT IT!

Serve or sink! Things are just that simple in any competitive television market. At WHO-TV we stay everlastingly at the job of serving.

There are more than 270,000 television homes in the area served by WHO-TV (see chart below). WHO-TV spares no effort or money to bring this big audience the very finest programming and talent. Our studios are equipped with the finest production and transmission equipment available. Our film library* is stocked to the "teeth" with award-winning properties.

And WHO-TV has a steadily growing audience. For example, NSI shows WHO-TV's "Early Show" (4 p.m.-6:05 p.m.) delivered 12,680 more viewers per quarter hour in February, 1960 than in November, 1959.

Ask PGW for the details on WHO-TV and the growing Central Iowa television market.

*MGM Package * WARNER BROTHERS "Vanguard" * "Showcase Package" * NTA "Dream," "Champagne," "Lion" * SCREEN GEMS "Sweet 65" * HOLLYWOOD TELEVISION SERVICE "Constellation" * M and A ALEXANDER "Imperial Prestige" * PARAMOUNT LIBRARY and others.

Food Net Retail Auto-Drugs Population motive (\$000) (\$000) (\$000) (\$000) (\$000) WHO.TV \$2,094,294 COVERAGE 1.227,400 \$1,540,375 \$325,412 \$269,757 \$43,823 AREA IOWA 2,747,300 4,696,007 596,958 99,774 3.464.099 717.261 WHO-TV PERCENT 44% 44% 45% 45% 47% 43% OF TOTAL

†Source: SRDS

WHO-TV 1s part of Central Broadcasting Company, which also owns and operates WHO Radio, Des Moines WOC-TV, Davenport

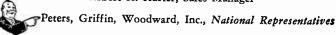


WHO-TV

Channel 13 • Des Moines

NBC Affiliate

Col. B. J. Palmer, President P. A. Loyet, Resident Manager Robert H. Harter, Sales Manager





Totem Poles gave way to transmitting towers and Kansas prairies today are being crossed by the KTVH television signal, beaming messages that spell
GOODS and SFRVICES to customers and
WAMPUM for producers and
manufacturers And you don't have to be an Indian to understand the language When you buy KTVH, your message reaches prospective customers in the heart of the oil, cattle, agriculture, and aircraft production area To sell this scalp tingling Kansas
Market buy KTVH with unduplicated CBSTV coverage in Wichita and 14 other
important Kansas Communities.



TV Stations CONTINUED

KANSAS CONTINUED

HAYS, Ellis County (ch. 7-, 20-)

**MAYS-TV (Sept. 2, 1958) ch. 7, power—112 kw visual, 603 kw aural; antenna height—712 feet above average terrain, 821 feet above ground.

Address: P. O. Box 695. Phone: Market 4.2578.

4.2578.
Licensee KAYS Inc. (original owner).
Ownership. Ross Beach Sr. 50%%, and Robert E. Schmidt, 49%%.
Network ABC-TV (primary)
Rep Hal Holman
Color facilities network.
Highest hour rate: \$150.
Executives. Ross Beach Sr, pres, Robert E. Schmidt, gen mgr, Gene Canfield, coml mgr;
Mark Blinoff, prog dir, Carl Wells, news dir;
Leo Leglieter, chief engr
Washington atty A. L. Stein.
Radio affiliate KAYS.

HUTCHINSON, Reno County (ch. 12, 18)

HUTCHINSON, Reno County (ch. 12, 18)

RTVH (Wichita)** (July 1, 1953)** ch. 12; power—316 kw visual, 158 kw aural; antenna height—800 feet above average terrain, 779 feet above ground.

Address Hutchinson—1800 N Plum Wichita—P. O Box 12. Phone. Hutchinson—Mohawk 5-5503. Wichita—Temple 8-1411. TWX Hutchinson—HU 02. Wichita—WI 235.

Licensee: Wichita—Hutchinson Co. (acquired station. Nov. 1955).

Ownership Minneapolis Star and Tribune Company, 83 9%; John P. Harris & family, 525%; W. D. P. Carey and family, 3 7%; Bess Wyse Rickard, 2.8%; Howard Peterson, 4%. For Minneapolis Star and Tribune Company see Cowles Stations in "Group Ownership" The Harrises are chief owners of KSAL Salina and KIUL Garden City, both Kansas. Mrs. Rickard owns 52.5% of KWBW Hutchinson, Kansas. Also see "Newspaper Ownership."

Network CBS-TV (primary).

Rep. Blair Television Assoc Color facilities network.

Highest hour rate \$700

Video tape: Ampex Executives: Joyce A. Swan, pres, M Dale Larsen, gen mgi, R V Fairbanks, nati sales mgr, W. S. Ritchie, local sales mgr, Robert D Snyder, prog dir & film buyer; Thomas Leahy, prom mgr, Joe W MacConkey, news dir; Kenneth H Cook, chief engr

Washington atty Segal & Marmet.

INDEPENDENCE, Montgomery County (ch. 20)

IOLA, Allen County (ch. 44+)

JUNCTION CITY, Geary County (ch. 29+)

LARNED, Pawnee County (ch. 15-)

LAWRENCE, Douglas County (ch. *11, 17-)

LEAVENWORTH, Leavenworth County (ch. 54-)

LIBERAL, Seward County (ch. 14)

McPHERSON, McPherson County (ch. 26-)

MANHATTAN, Riley County (ch. *8, 23+)

*KSAC-TV (not on air; target date indefinite) ch. *8; power—52 kw visual, 26 kw aural; antenna height—450 feet above average terrain, 273 feet above ground.
Address. Manhattan, Kan. Phone: Prescott 6-8811 Ext 259
Licensee: Kansas State College.
Executives: Dr. James A. McCain, pres.
Radio affiliate: KSAC and KSDB-FM.

NEWTON, Harvey County (ch. 14+)

OLATHE, Johnson County (ch. 52-)

OTTAWA, Franklin County (ch. 21-)

PARSONS, Labette County (ch. 46-)

PITTSBURG, Crawford County (ch. 7+, 38-)

KOAM-TV (Dec. 13, 1953) ch. 7; power—245 kw visual, 138 kw aural; antenna height—550 feet above average terrain, 573 feet above Address P. O. Box 659, Phone: MA 1-0400. TWX 8195.

HAMILTON-LANDIS

& ASSOCIATES, Inc. NATIONWIDE MEDIA WASHINGTON, D. C., CHICA SAN FRANCISCO AGO. DALLAS.

SELL MORE

RADIO & TELEVISION STATION
IN THE MIDWEST—NEAREST OFFIC
1714 TRIBUNE TOWER, CHICAGO
DELAWARE 7-2754

Licensee. Mid-Continent Telecasting Inc. (original owner)
Ownership: Pittsburg Broadcasting Co. (KOAM) 66% and Joplin Globe (Mo) Pub. Co. (Globe and News Heiald), 33%. Also see "Newspaper Ownership"
Network ABC-TV (secondary), NBC-TV

Network ABC-TV (secondary), NBC-TV (primary).
Rep' Katz
Color facilities network.
Highest hour rate' \$360.
Executives R E Wade, vp gen mgr, film buyer & coml mgr, Louis R Martin, prog dir; Don Blythe, news dir, Leo Stafford and Jack Lawrence, chief engrs
Washington atty Geo O Sutton Radio affiliate KOAM

PRATT, Pratt County (ch. 36+)

SALINA, Saline County (ch. 34)

TOPEKA, Shawnee County (ch. 13+, 42, *48+)

TOPEKA, Shawnee County (ch. 13+, 42, *48+)

WIBW-TV (Nov 15, 1953) ch 13, powen—316
kw visual, antenna height—1,010 feet above
average terrain, 949 feet above ground.

Address P. O Box 119 Phone Crestwood
2-3455 TWX TK 8647.

Licensee: Topeka Broadcasting Assn. (acquired station Jan 1957)
Ownership See Stauffer Publications Stations in "Group Ownership." Also see "Newspaper Ownership."
Network ABC-TV (secondary, CBS-TV
(primary), NBC-TV (secondary).

Rep Avery-Knodel.

Color facilities: network.
Highest hour rate: \$550.

Executives Oscar S Stauffer, pres, Thad
M Sandstrom, gen mgr Bob Kearns, sales
mgr, Rush Evans, prog dir & film buyer; Glenn
Johnson, prom mgr, Olaf Soward news dir;
Paul Winders, technical dir, Clyde Howe, chief
engr.

Washington atty Scharfeld & Baron

engr. Washington atty Scharfeld & Baron Radio affiliate: WIBW.

WELLINGTON, Sumner County (ch. 24-)

WICHITA, Sedgwick County (ch. 3-, 10-, 16-, *22+)

KAKE-TV (Oct 1954) ch 10, power—316 kw visual, 219 kw aural, antenna height—1,030 feet above average terrain, 1,079 feet above ground

feet above average terrain, 1,079 feet above ground
Address P. O Box 1010 Phone Whitehall
3-{221. TWX WI 228.
Licensee KAKE-TV Inc. (original owner).
Ownership. Tom Palmei, 19 5%; Sherril C.
Corwin, 15.3%; H. E. Zoller and family, 14.5%;
Theodore Gore, 9.4%, Owen C McEwen, 7.6%;
Mark Adams, 6 25% Charles E Jones, 6 3%;
Martin Umansky, 2 5% and others For Mr.
Corwin's holdings see Sherrill Corwin Stations in "Group Ownership."
Network ABC-TV (primary).
Rep' Katz.
Color facilities: network.
Highest hour rate: \$700.
Executives. Mark H Adams, pres; Martin
Umansky, vp, gen mgr & film buyer; Donivan
D. Waldron, coml mgr, Bob Kyle, prog dir;
Robert Payne, prom mgr, Greg Gamer, news
dis, Harold Newby, chief engr
Washington atty. Cohn & Marks
Radio affiliate. KAKE.

KARD-TV (Sept. 1, 1955) ch. 3; power—

KARD-TV (Sept. 1, 1955) ch. 3; power—
100 kw visual, 50 kw aural; antenna height—
1000 feet above average terrain, 1,071 feet
above ground.
Address. 833 N Main, zone 3. Phone;
Amherst 5-5633. TWX WI 242.
Licensee Wichita Television Corp. (original owner).

owner).
Ownership. George M. Brown, 10.2%; Charles L. Brown, 9.3%, Helen P. Brown, 26%, William J. Moyer, 15%, and others
Network: NBC-TV (primary)
Rep Peters, Griffin, Woodward.
Color facilities network, local film, local live, local slides
Highest hour rate \$800
Executives: Geo. M. Brown, pres; Wm. J.
Moyer, exec vp. gen mgr & film buyer, Don Sbarra, sales dir; Dave Schneider, prog dir, Dave Wilson, news dir; Mary J. Phares, public service dir; Dilmond D. Postlewait, office mgr; Russell V. Goyette, chief engr
Washington atty: Koteen & Burt.

KTVH (see Hutchinson)

KTVH (see Hutchinson)

WINFIELD, Cowley County (ch. 43+)

KENTUCKY

*Non-commercial educational.

ASHLAND, Boyd County (ch. 59-)

waln-TV (not on air, granted Aug. 14, 1952; target date unknown); ch 59
Address 321 Eighth St, Huntington, W. Va. Permittee Polan Industries.
Ownership: E. G. Alberts, Lincoln M, and Charles M and Lake Polan Jr.
Washington atty. McKenna & Wilkinson.

BOWLING GREEN, Warren County (ch. 13, 17+)

WLTV (granted Oct. 10, 1959; not on air, target date November 1960) ch. 13, power—75.9 kw visual, 45 7 kw aural, antenna height—800 feet above average terrain, 603 feet above

Address 809 Covington Ave Phone Victor 3-4507.

Permittee Argus Broadcasting Co (original

wner). Ownership George A. Brown Jr., 998% Executive George A. Brown Jr., pres. Washingron atty. Koteen & Burt.

CAMPBELLSVILLE, Taylor County (ch. 40+)

CORBIN, Whitley County (ch. 16)

DANVILLE, Boyle County (ch. 35+)

ELIZABETHTOWN, Hardin County (ch. 23)

FRANKFORT, Franklin County (ch. 43-)

GLASGOW, Barren County (ch. 28+)

HARLAN, Harlan County (ch. 73+)

HAZARD, Perry County (ch. 19-)

HOPKINSVILLE, Christian County (ch. 20)

LEXINGTON, Fayette County (ch. 18+, 27-, 64,

wkyt (Sept. 30, 1957) ch 27, power—
192.75 kw visual, antenna height—643 feet
above average terrain, 556 feet above ground
Address. P. O. Box 655. Phone 2-2533
TWX LX 8272
Licensee Taft Broadcasting Co (acquired
station June 3 1958)
Ownership:
Network. ABC-TV (secondary), CBS-TV
(primary).

Network. ABC-TV (secondary), (primary).
Rep: Young Television
Highest hour rate \$250
Executives Hulbert Taft Jr, pres; Robert
C. Wiegand, gen mgr & film buyer; Raymond
Balsom, coml mgr, Gary Brown, prog dir,
Henry Allin, news dir, Bernard F. Gurewich,
chief engr
Washington atty: Koteen & Burt.

Washington atty: Koteen & Burt.

WLEX-TV (March 15, 1955) ch. 18; power—272 kw visual, antenna height—640 feet above average terrain, 670 feet above ground.

Address. P O Box 1457 Phone: 4-8747.
Licensee WLEX-TV Inc (original owner).
Ownership J D. Gay Jr., 3595%, H G. Bell, 3175%, Earl L Boyles, 7.2%, William B Gess, 4.8%, John G Atchison Jr., 0.3%; Thomas D. Satterwhite, 3%, and M L. Short, 18%, Network ABC-TV (secondary), NBC-TV (primary)
Rep Bolling
Highest hour rate \$311
Color facilities: network.
Executives J D Gay Ji, pres, Earl L Boyles, vp, gen mgr & film buyer, Harry C. Barfield, station mgr & film buyer, J. M. Pennock, coml mgi; Alex B Macauley, program dir, Bean Van Horn promotion mgr; Bob Dunn, news dir, J W. Robertson, chief engr.

Washington atty Spearman & Roberson

LOUISVILLE, Jefferson County (ch. 3-, 11+, *15, 21-, 41-, 51-)

*15, 21—, 41—, 51—)

WAVE-TV (Nov 24, 1948) ch. 3, power—
100 kw visual, 50 kw aural, antenna height—
910 feet above average terrain, 600 feet above
ground
Address 725 S Floyd St, zone 3. Phone:
Juniper 5-2201 TWX LS 291
Licensee WAVE Inc (original owner)
Ownership: See George W. Norton Stations
in "Group Ownership."
Network NBC-TV (primary).
Rep NBC Spot Sales.
Color facilities: network
Highest hour rate. \$1,225
Executives George W Norton Jr, pres; Nathan Lord, gen mgr; Ralph Jackson, coml mgr;
George Patterson, film buyer & prog dir,
Wheeler Rudd, tv sales prom; Rodney Ford,
news dir, Wilbur Hudson, chief engr.
Washington atty Paul M. Segal.
Radio affiliate WAVE.

WEZT (not on air: suspended operation but

WEZI (not on air; suspended operation but has not turned in cp) ch 21
Permittee Mid-America Broadcasting Corp. (original owner)

Ownership' See Air Trails Network Stations in "Group Ownership." Also see "Newspaper Ownership" Washington atty Haley, Wollenberg & Bader. Radio affiliate WKLO

*WFPK-TV (Sept. 1958) ch *15; power—13 5 kw visual, 7.24kw aural; antenna height—310 feet above average terrain, 384 feet above

Address 301 Library Place, zone 7 Phone Juniper 4-4154
Licensee Louisville Free Public Library Radio affiliate WFPK-FM.

Radio affiliate WFPK-FM.

WHAS-TV (March 27, 1950) ch 11, power—
316 feet kw visual, 158 kw aural, antenna height—490 feet above average terrain; 600 feet above ground
Address 525 W Broadway, zone 2 Phone Juniper 5-2211 TWX LS 594
Licensee WHAS Inc (original owner)
Ownership Barry Bingham and family. See "Newspaper Ownership."
Network CBS-TV (primary)
Rep Harrington, Righter & Parsons Color facilities network
Highest hour rate \$1,000
Video tape Ampex
Executives Barry Bingham, pres, Victor A Sholis, vp & dir, George E Johnson, sales dir, Sam Gifford, prog dir, Chailes McDaniel, film dir, Wilham F Loader, prom dir, Wilham J Small, news dir, O W Towner, engineering dir Washington atty Miler & Schroeder Radio affiliate WHAS

WTAM-TV (granted Jan 15, 1953, not on air,

WTAM-TV (granted Jan 15, 1953, not on air, target date unknown) ch 41
Address 2549 S Third St
Permittee Robert W Rounsaville
Ownership See Robert W Rounsaville Stations in "Group Ownership"
Radio affiliate WLOU

MADISONVILLE, Hopkins County (ch. 26)

MAYFIELD, Graves County (ch. 63)

MAYSVILLE, Mason County (ch. 24+)

HAMILTON-LANDIS

G ASSOCIATES, Inc.
NATIONWIDE MEDIA BROKERS
WASHINGTON, D. C., CHICAGO, DALLAS,
SAN FRANCISCO

SELL MORE

RADIO & TELEVISION STATIONS IN THE MIDWEST—NEAREST OFFICE 1714 TRIBUNE TOWER, CHICAGO DELAWARE 7-2754

MIDDLESBORO, Bell County (ch. 57, 63+)

MURRAY, Calloway County (ch. 33-)

NEWPORT (Cincinnati, Ohio, channel)

wnop-TV (granted Dec. 24, 1953, not on air, target date unknown) ch 74
Address. 606 Monmouth St. Phone: Juniper 1-7100.

1-7100.
Licensee Tri-City Broadcasting Co.
Ownership James G Lang 525%, Olin W
Davis, 175%, Vincent Herold, 6.54% and others.
Washington atty Barnes & Neilson.
Radio affiliate. WNOP.

OWENSBORO, Daviess County (ch. 56-, 62)

PADUCAH, McCracken County (ch. 6+, 43, 72)

WPSD-TV (May 28, 1957) ch. 6, power-100 kw visual, 50 kw aural antenna height-630 feet above average teirain, 586 feet above

Address P O Box 1037. Phone Code 502, 442-8214 TWX 8380

Address P O Box 1037. Phone Code 502, 442-8214 TWX 8380
Licensee Paducah Newspapers Inc (original owner)
Ownership Edwin P Paxton and family, 100% Licensee also owns 25% WFRX West Frankfurt, Ill. See "Newspaper Ownership."
Network NBC-TV (primary).
Rep Pearson
Colo rfacilities network
Highest hour rate \$450
Executives Edwin J Paxton Sr, pres; E J
Paxton Jr, vp & managing dir, Sam Livingston, gen mgr & film buyer, Charles M Neel, sales & prom mgr, Jim English, prog dir, Gene Compton, news dir, Ernest Pell, technical dir, William Mobley, chief engr
Washington atty Schaffeld & Baron

PIKEVILLE, Pike County (ch. 14-)

PRINCETON, Caldwell County (ch. 45-)

RICHMOND, Madison County (ch. 60)

SOMERSET, Pulaski County (ch. 29--)

WINCHESTER, Clark County (ch. 37+)

The "Million Dollar prefers Broadcasting

news and information

- ARB Survey

Membership in The Million Dollar Club is restricted to advertising agency executives responsible for allocation of over \$1,000,000 yearly in broadcast advertising. (See page D 61 for Top Advertising Agencies-1952 59)

TV Stations CONTINUED

LOUISIANA

Non-commercial educational.

ABBEVILLE, Vermilion Parish (ch. 27+)

ALEXANDRIA, Rapides Parish (ch. 5, 62+, 74)

RALB-TV (Sept. 29, 1954) ch. 5; power—100 kw visual, 50 kw aural, antenna height—560 feet above average terrain, 588 feet above ground.

Address: 605-11 Washington St. Phone: Hillcrest 5-2466.

Licensee. Lanford Telecasting Co. (acquired station Feb. 1957).

Ownership: T. B. Lanford, 50%; William L. Fox, 49%; Grove Stafford and Willard L. Cobb, each. 5%. For other Lanford interests see T. B. Lanford Stations in "Group Ownership."

Network: ABC-TV (per program), CBS-TV (per program), NBC-TV (primary).

Rep: Weed.

Color facilities: network.
Highest hour rate: \$300.

Executives T. B. Lanford, pres & film buyer; Willard L. Cobb, sec-treas & gen mgr, Jesse R. Sexton, local sales mgr, Larry McHale, prog dir; Edward Wooten, prom mgr; Jim Lawler, news dir; Eugene Miller, chief engr.

Washington atty: Kirkland, Ellis, Hodson, Chaffetz & Masters.

Radio affiliate. KALB.

BASTROP, Morehead Parish (ch. 53+)

BATON ROUGE, East Baton Rouge Parish (ch. 2, 9, 18—, 28, *34. 40—)

WAFB-TV (April 19, 1953) ch. 9 (special temporary authorization); power 182 kw visual, 97.7 kw aural; antenna height—490 feet above

Famous old "28" (UHF) hangs up his suit after winning every laurel in his league (in-

cluding 25 out of 26 national merchandising

campaigns in which he competed). His replacement is a husky young slugger wearing a big red "9" (VHF). This "9" reaches all of "28's" loyal faris, PLUS a huge new bonus market. Now "9" serves 268,400 homes in

the Central Gulf Area.

INTERESTED IN BUYING OR SELLING ONE OF THE 14 TV 14 FM 82 AM

> STATIONS* OPERATING IN LOUISIANA

CONTACT THE NEAREST OFFICE OF-HAMILTON-LANDIS

& Associates, Inc.—Nationwide Brokers THE NEAREST OFFICE TO LOUISIANA IS-1511 Bryan Street., Dallas --- Riverside 8-1175 *As of August 1, 1960

average terrain, 499 feet above ground.
Address: P. O. Box 2671. Phone. Dickens 4-8571. TWX BR 58.
Licensee: Modern Broadcasting Co. of Baton Rouge Inc. (original owner).
Ownership: See WDSU Broadcasting Corp. Stations in "Group Ownership."
Network: CBS-TV (primary), ABC-TV (secondary).

Network: CBS-TV (primary), ABC-TV (secondary).
Rep: Blair Television Assoc.
Highest hour rate: \$425.
Executives: Dwight W. Martin, chmn of brd;
Tom E. Gibbens, pres & gen mgr; Mervyn E.
Rhys, coml mgr; Don Hallmann, program dir &
film buyer; Grace McElveen, promotion mgr;
Horace Logan, news dir, Donald K. Allan, chief
engr.

engr. Washington atty: Pierson, Ball & Dowd. WBRZ (April 14, 1955) ch 2, power—977 kw visual, 562 kw aural, antenna height—890 feet above average terrain, 954 feet above

NOW...real power for your Baton Rouge lineup!

BATON ROUGE CHANNEL **UISIANA**

goes farther - sells more - in one of the nation's fastest-growing markets

MA F B TV_first in TV in Baton Rouge—is a 9-inning hustler, draws all-time-record attendance of loyal fans And what fans! Annual retail sales (\$270,882,000) 77% above the Louisiana average and 45% above the U S average! Food sales (\$53,187,000) 61% above the state, 19% above the national! Furniture/appliance/household sales (\$17,851,000) 107% above Louisiana, 80% above the U.S.!

Why not have "9" in your lineup right from the start! Call Blair TV Associates for a quick rundown.

Address: P. O. Box 2906. Phone: Dickens 8-1491. TWX BR 01.
Licensee: Louisana Television Broadcasting Corp. (original owner).
Ownership: Baton Rouge Broadcasting Co. (WJBO), 96%; Charles P. Manship Jr.,1%; Douglas L. Manship, less than 1% and others. The Manships own WJBO-AM-FM Baton Rouge and Baton Rouge Advocate and State-Times. Also, see "Newspaper Ownership. Network: ABC-TV (secondary), NBC-TV (primary).
Rep: Hollingbery.
Color facilities: network.
Highest hour rate: \$500.
Video tape: Ampex.
Executives Douglas L Manship, prcs & gen mgr; Jules L. Mayeux, sales mgr; John E. Ferguson, prog mgr & film buyer, Aubrey L. Moore, prod mgr, Frank Hosea, prom mgr; Brooks Read, news dir, J. Patrick Weathersby, chief engr
Washington atty: Cohn & Marks.

chief engr Washington atty: Cohn & Marks. Radio affiliate: WJBO-AM-FM.

BOGALUSA, Washington Parish (ch. 69, 78)

CROWLEY, Acadia Parish (ch. 76)

DE RIDDER, Beauregard Parish (ch. 70)

EUNICE, St. Landry Parish (ch. 64-)

FRANKLIN, St. Mary Parish (ch. 46+)

HAMMOND, Tangipahoa Parish (ch. 57)

HOUMA, Terrebonne Parish (ch. 11, 30+)

KHMA (granted Nov. 25, 1958, not on air, target date unknown): ch 11; power—316kw visual, 158.5 kw aural.

Permitee St. Anthony Ty Corp
Ownership: Frank Conwell, 295%; E. W.
Jemison, 14% (both own WLIQ Mobile, Ala.)

and others.
Washington atty: Howard J. Schellenberg Jr.

JACKSON, East Feliciana Parish (ch. 59)

JENNINGS, Jefferson Davis Parish (ch. 48)

LAFAYETTE, Lafayette Parish (ch. 10, 38-, 67-) **KLFY-TV** (June 3, 1955) ch 10; power—316 w visual, 158 kw aural; antenna height—440 eet above average terrain, 457 feet above round.

feet above average terrain, 457 feet above ground.

Address: P. O. Box 398. Phone. Center 5-9494. TWX LF 88.
Licensee: Camellia Broadcasting Co. (original owner).

Ownership: Paul H. DeClouet, 18.75%; Thomas A DeClouet, 18.75%; Harold J. Delhommer, 18.75%; John W. Mitchell, 18.75%; Roland Fink, 7.89%, C. C. DeGravelles, 411%; G. W. Ducote, 411%; Vincent L Riehl, 2.13%. The DeClouets owns 50% of KEUN Eunice, 50% of KYPI Ville Platte, and 95% of KBCL Bossier City, all Louisiana
Network: ABC-TV (secondary), CBS-TV (primary)

Network. ABC-17 (secondary), CBS-17 (primary)
Rep: Headley-Reed.
Highest hour rate: \$300.
Color facilities network
Executives: Paul H. DeClouet, pres; Guy
Corley, gen mgr.
Washington atty: Cohn & Marks.

LAFAYETTE-LAKE CHARLES, Calcasieu Parish (ch. 3)

LAKE CHARLES, Calcasieu Parish (ch. 7--, *14, 25. 60+

25, 60+)

EPLC-TV (Sept. 1954) ch 7; power—316 kw visual, 158 kw aural; antenna height—440 feet above average terrain, 474 feet above ground. Address: P. O Box 1521. Phone: Hemlock 6-3631. TWX LH 96.

Licensee: Calcasieu Broadcasting Co. (original owner).

Ownership: See T. B. Lanford Stations in "Group Ownership."

Network: ABC-TV** (secondary), NBC-TV** (primary).

"Group Ownership."
Network: ABC-TV (secondary), NBC-TV (primary).
Rep: Weed
Color facilities: network.
Highest hour rate: \$300
Executives: T. B. Lanford, pres; Pelham E.
Mills Jr, gen mgr; Art Reuben, asst mgr & coml mgr; Stanley Hyde, prog dir; Donald Johnson, film buyer; Adele Branette, prom mgr; Frank Holloway, news dir; Ed Barton, chief engr.
Washington atty: Robert M. Booth Jr.
Radio affiliate KPLC
KTAG-TV (Nov. 15, 1953) ch. 25; power—20,4kw visual, 11kw aural; antenna height—330 feet above average terrain, 348 feet above ground.
Address: 645 15th St. Phone. Hemlock 9-9413.
TWX LH 83
Licensee KTAG Assoc
Ownership Estate of Charles W Lamar Jr., 46 2%; J. Warren Berwick, 32.4%, Harold Knox, 10.7%; R. B. McCall Jr, 10.7%. For Lamar interests see Charles W. Lamar Stations in "Group Ownership."
Network: CBS-TV (primary).
Rep Pearson
Highest hour rate: \$150.
Executives: Warren Berwick, pres; Kevin Reilly, vp; Harper L. Clark, mgr; Lawrence Vicknair, chief engr.
Washington atty: McKenna & Wilkinson.



Yes! That's right! Baton Rouge is the 4th largest market in the states of Louisiana, Texas and Mississippi...the area known as the Gulf South. Ranking just below Dallas-Ft. Worth, Houston and New Orleans, the Baton Rouge market served by television station WBRZ has a population of 1,561,000, with retail sales of \$1,285,000,000—too big a market to be overlooked on any list. Call your Hollingbery man.

NBC

ABC

WBRZ Channel 2

TV Stations CONTINUED

LOUISIANA CONTINUED

MINDEN, Webster Parish (ch. 30)

MONROE-WEST MONROE, Quachita Parish (ch. 8+, *13, 43+)

*KLSE (March 9, 1957) ch *13, power—30 kw visual, 15kw aural; antenna height—320 feet above average terrain, 337 feet above ground

Address Forsythe Ave Licensee State Department of Education.

KNOE-TV (Sept 27, 1953) ch 8; power—229 kw visual, 115 kw aural, antenna height—750 feet above average terrain, 774 feet above

ground.
Address P. O Box 1472 Phone Fairfax 2-8155. TWX MB 8731
Licensee KNOE Enterprises Inc (original owner).
Ownership James A. Noe, 100% Mr Noe also owns WNOE New Orleans
Network. ABC-TV (secondary), CBS-TV

Network. ABC-TV (secondary), Cos-1 (primary).
Rep: H-R Television
Color facilities network
Highest hour rate \$450
Executives James A Noe, chmn of board
James A Noe Jr., pres, Paul H Goldman, exec
vp & gen mgr, Hairy Arthur, vp programs,
asst gen mgr, sports dir, film buyer, Raymond
Boyd, vp engineering, Ansel Smith, vp operations, Allen Jones, vp copy & sales service;
Mac Ward, vp, news dir, Robert Powell, vp,
sales.

Washington atty Warren Woods Radio affiliate KNOE

MONROE, Quachital Parish-EL DORADO, Union County, Ark. (ch. 10)

County, Ark. (ch. 10)

KTVE (El Dorado, Ark.) (Dec. 3, 1955) ch. 10; power 316kw visual, 158kw aural, antenna height—1,318 feet above average terrain, 1,347 feet above ground
Address. Penn Hotel, Monroe, La; Box 791, El Dorado, Ark. Phone Monroe—Fairfax 5-5656, El Dorado—Union 2-3488. TWX ED 84 Licensee Home Broadcasting Co. (acquired station July 1960)
Ownership. William H Simons, 100% Sale of 80% to Veteians Broadcasting Co (WVET-AM-TV Rochester, N Y) pending FCC approval

proval Network. ABC-TV (secondary), NBC-TV

Network. ABC-TV (secondary), NBC-TV (primary)
Rep Weed; Clarke Brown Co
Highest hour rate: \$350
Color facilities: network.
Executives: William H Simons, owner; John

B. Soell, gen mgr. Washington atty: James Greeley.

MORGAN CITY, St. Mary Parish (ch. 36+)

NATCHITOCHES, Natchitoches Parish (ch. 17+)

NEW IBERIA, Iberia Parish (ch. 15+)

NEW ORLEANS, Orleans Parish (ch. 4+, 6+, *8, 12, 20-, 26, 32+, 61)

wDSU-TV (Dec 18, 1948) ch. 6; power—100 kw visual, 50 kw aural; antenna height—930 feet above average terrain, 975 feet above

Address 520 Royal St, zone 16 Phone: Tulane 4371, TWX 290 Licensee WDSU Broadcasting Corp. (origi-

Licensee

Licensee WDSU Broadcasting Corp. (original ownership: See WDSU Broadcasting Corp. Stations in "Group Ownership."
Network NBC-TV (primary).
Rep Blair Television
Color facilities network, local film, local live, local slides
Highest hour rate \$1,200
Video tape Ampex
Executives Edgar B Stern Jr, pres, A Louis Read, exec vp & gen mgi, Robert S Schultis, sales mgr, Jerry Romig, prog dir, Stan Cohen, piog planning & prom dir, Bill Monroe, news dir, Lindsey Riddle, chief engr Washington atty Pierson, Ball & Dowd Radio affiliate WDSU-AM-FM.

wvue (Feb 1, 1959) ch. 12 (temporarily operating on ch 13, assigned to Biloxi, Miss); power—110kw visual, 56kw aural, antenna height—210 feet above average terrain, 277 feet above ground Address. 1418 Cleveland Ave, zone 12. Phone Jackson 5-9011 TWX 567.

Licensee New Orleans Television Corp. (original owner)

feet above ground
Addross. 1418 Cleveland Ave, zone 12.
Phone Jackson 5-9011 TWX 567.
Licensee New Orleans Television Corp.
(original owner).
Ownership Coastal Television Corp Stockholders, 60%; Supreme Broadcasting Corp., 40% Coastal owners are Wm. G Aly, Richard J Carrere, Frank B Ellis, George C. Foltz, George E Martin, Joseph A Paretti, Chalin O. Perez, John E. Pottharst, William H. Saunders (6.6% each). Supreme owners are Chester Ff. Owens, 91%, George A. Mayoral, 5%; and others Supreme owns 28% of WORA-TV Mayaguez, PR
Network ABC-TV (primary).
Rep Weed.
Highest hour rate \$800
E\ecutives Joseph A Paretti, pres & gen mgr, John H. Bone, coml mgr, DeAlton G. Neher, program co-ordinator
Washington atty Welch, Mott & Morgan.

WWL-TV (Sept 7, 1957) ch 4. power—100

WWL-TV (Sept 7, 1957) ch 4. power—100 kw visual, 50 kw aural, antenna height—710 feet above average terrain. 750 feet above

ground
Address 1024 N Rampart St, zone 16.
Phone Express 4444 TWX 538
Licensee. Loyola U. of the South (original

vner) Network CBS-TV (primary). Rep Katz Color tacilities network, local film, local

slides.

Highest hour rate: \$1,000.

Video tape Ampex (2)

Executives: Very Rev W. Patrick Donnelly
SJ, pres, Lawrence M. Carino, gen mgr;
Maurice A Guillerman, gen sales mgr; Robert
I Guy, prog dir & film buyer, Robert B Lyte
prom mgr. Nick Gearhart, news dir; J. D
Bloom, chief engr
Washington atty Segal & Marmet.
Radio affiliate WWL

Address: 916 Navarre Ave, zone 24. Phone:

Address: 916 Navarre Ave, zone 24. Phone: Hunter 6-5718
Licensee. Greater New Orleans Educational Television Foundation (original owner).
Video tape Ampex.
Executives Nash C Roberts Jr, pres. board of trustees, Duff Browne, gen mgr; Vernon Cook, prog dir; Walter Ryan, operations mgr; W S. Hart, chief engr.
Washington atty: Krieger & Jorgensen.

OAKDALE, Allen Parish (ch. 54+)

OPELOUSAS, St. Landry Parish (ch. 58)

RUSTON, Lincoln Parish (ch. 20)

SHREVEPORT, Caddo Parish (ch. 3-, 12)

KSLA-TV (Jan 1, 1954) ch. 12; power—316kw visual, 158kw aural; antenna height—1,210 feet above average terrain, 1,195 feet above ground
Address: P. O. Box 92. Phone: 4-8101. TWX

Address: P. O. Box 22. Thoms.

Sh 14
Licensee: KSLA-TV Inc. (acquired station, June 1960).
Ownership Journal Publishing Co. (Shreve-port Journal). Douglas Attaway, 61.37% and others. See "Newspaper Ownership."
Network. ABC-TV (secondary), CBS-TV

Network. ABC-TV (secondary), CBS-TV (primary)
Rep. Harrington, Righter & Parsons.
Highest hour rate \$600.
Color facilities network, local film, local slides

Executives Winston B Linam, station mgr; Deane R Flett, sales mgr, John C Renshaw, prog dir, Don Owen, news dir; Morris C. Barton Jr., chief engr. Washington atty: Weaver & Glassie.

KTBS-TV (Sept. 3, 1955) ch. 3; power—100 kw visual, 60 kw aural, antenna height—1,140 feet above average terrain, 1,151 feet above ground
Address: 312 E Kingshighway. Phone 7-3644 TWX SH-92
Licensee KTBS Inc. (original owner).
Ownership. George D. Wray Sr. and sons, 100%.

100% Network ABC-TV (secondary), NBC-TV

Network ABC-TV (secondary, (primary).

Rep Katz
Color facilities: network.
Highest hour rate. \$600
Executives. E Newton Wray, pres & gen mgr; Pat J White, station mgr & film buyer; Joe B Foster, coml mgr, Don Moore, prog dir; Dick Unterborn, prom mgr, Mauire Wayne, news dir, Claude Scott, chief engr Washington atty. Spearman & Roberson.

THEBODAUX, Lafouche County (ch. 24)

WINNFIELD, Winn County (ch. 22-)

HOW'S THIS FOR SHARE OF AUDIENCE KNOETV



. AM TO MIDNIGHT 7 DAYS A WEEK MARCH 1960 ARB MONROE METRO FOUR WEEK JUST LOOK AT THIS MARKET DATA...

1,520,100 423,600 Population

Households
Consumer Spendable
Income \$1,761,169,000
\$300,486,000
\$40,355,000 Automotive Sales \$299,539,000

General Merchandise \$148,789,000 Total Retail Sales \$1,286,255,000

A James A. Noe Station Represented by H-R Television, Inc.



CHANNEL ====

Monroe, Louisiana



MAINE

"Non-commercial educational.

AUBURN, Androscoggin County (ch. 23+)

AUGUSTA, Kennebec County (ch. 10-, 29+)

WPTT (not on air, granted Nov. 14, 1956; target date unknown) ch. 10.
Address: Park Square, Boston.
Permittee: Pine Tree Telecasting Corp. (acquired station July 1960).
Ownership: Bates College.
Washington atty: McKenna & Wilkinson.

BANGOR, Penobscot County (ch. 2-, 5+, *16-)

WABITV (Jan 25, 1953) ch 5; power—29.5 kw visual, 17.8 kw aural, antenna height—670 feet above average terrain, 120 feet above ground.
Address: 57 State St. Phone: Bangor 2-8255 TWX BG 98.
Licensee: Community Telecasting Service (Original owner)

Address: 37 State St. Think. Dates TWX BG 98.

Licensee: Community Telecasting Service (original owner).

Ownership: See Community Broadcasting Service Stations in "Group Ownership."

Network: ABC-TV (secondary), CBS-TV (primary)

Rep: Hollingbery (New York); Kettell-Carter (Boston).

Color facilities: network.

Highest hour rate \$375

Executives Horace A. Hildreth, pres, Walter L. Dickson, vp & gen mgr; Richard B Bronson, mgr & film buyer; Paul Quigg, coml mgr, George Gonyar, prog dir, William Brady, news dir; Edward Winchester, chief engr.

Washington atty: Fly, Shuebruk, Blume & Gaguine

Gaguine Radio affiliate: WABI.

Radio affiliate: WABI.

WLBZ-TV (September 1954) ch. 2; power—36 3kw visual (CP 51.3kw visual, 25.7kw aural); antenna height—640 feet above average terrain, 99 feet above ground.
Address: P. O. Box 732. TWX BG-95.
Licensee: WLBZ Television Inc. (acquired station June 16, 1958).
Ownership: See Rines Stations in "Group Ownership."
Network: NBC-TV (primary).
Rep: Weed
Highest hour rate' \$375.
Executives: William H. Rines, pres; Elmore B. (Buck) Lyford, exec asst; Rudolph O. Marcoux, gen mgr; James A. Robinson Jr., program dir.
Washington atty. Smith, Hennessey & MacDonald.
Radio affiliate: WLBZ.

Radio affiliate: WLBZ.

BAR HARBOR, Hancock County (ch. 22-)

BATH, Sagadahoc County (ch. 65)

BELFAST, Waldo County (ch. 41-)

BIDDEFORD, York County (ch. 59)

CALAIS, Washington County (ch. 7-, 20-)

DOVER-FOXCROFT, Picataquis County (ch. 18+)

FORT KENT, Aroostook County (ch. 17+)

FOXCROFT (See DOVER)

HOULTON, Aroostook County (ch. 24)

LEWISTON, Androscoggin County (ch. 8-, 17) (also see POLAND SPRING)

MILLINOCKET, Penobscot County (ch. 14+)

ORONO, Penobscot County (ch. *12-)

POLAND SPRING (Lewiston allocation)

WMTW-TV (Aug. 31, 1954) ch. 8, power—105 kw visual, 52.5 kw aural, antenna height—3,850 feet above average terrain, 93 feet above

Address: 477 Congress St., Portland, Me. Phone: Spruce 3-5665. TWX Poland 65
Licensee: Mt. Washington Tv Inc. (original

Phone: Spruce 3-bobs. Twa rotatio of Licensee: Mt. Washington Tv Inc. (original owner).

Ownership: Horace A. Hildreth and family, John Guider and Peter Anderson, each 24%; Oliver Tyrone Corp., 12%; Oliver Broadcasting Corp., 3%; Henry O. Rea, 1%; Kennebec Broadcasting Corp., (WTVL Waterville, Me), 4%. Hildreth and Oliver Tyrone ownership interlock with WABI-AM-TV Bangor, WAGM-AM-TV Presque Isle, Maine. Oliver and Henry O. Rea have minority interest in off-air WENS (TV) Pittsburgh.

Network: ABC-TV (primary).
Rep: Harrington, Righter & Parsons; Andy McDermott (Canada).
Highest hour rate \$550.

Executives: John W. Guider, pres & gen mgr; Robert L. Maynard, asst gen mgr & coml mgr; Robert L. Maynard, asst gen mgr & coml mgr; Charles Tarkinson, news dir; Parker Vincent, chief engr.

chief engr.
Washington atty: Fly, Shuebruk, Blume &

Gaguine. Radio affiliate: WMTW-FM.

PAGE A-52 • 1960 BROADCASTING YEARBOOK

PORTLAND, Cumberland County (ch. 6-, 13+, *47-, 53+)

WCSH-TV (Dec. 1, 1953) ch. 6; power—100kw visual, 70kw aural; antenna height—590 feet above average terrain, 380 feet above ground

Address. 157 High St., zone 3. Phone: Spruce 2-0181. TWX PO86.
Licensee: Maine Radio & Tv Co. (original

owner).
Ownership: See Rines Stations in "Group

Ownership." ABC-TV (secondary), NBC-TV

Network: ABC-TV (secondary), NBC-1v (primary).
Rep: Weed.
Highest hour rate: \$500.
Color facilities: network.
Executives. William H Rines, pres; Elmore
B (Buck) Lyford, exec asst; Jack S. Atwood, station mgr & film buyer; Bruce McGorrill, nati sales mgr, Don Powers, coml sales mgr, Burnell Poole Jr, program dir; Linwood T. Pitman, promotion dir, Larry Geraghty, news dir; Charles R. Brown, technical dir.
Washington atty. Smith, Hennessey & McDonald

Radio affiliate: WCSH.

WCSH-TV Translator: W73AB Littleton, N. H, Littleton Community Tv Assn., c/o W. A. Gross.

WGAN-TV (May 16, 1954) ch. 13; power—292 kw visual, 146 kw aural; antenna height—1,610 feet above average terrain, 1,619 feet above ground.

Address: 390 Congress St. Phone: Spruce 2-4661 TWX PO 196.

Licensee Guy Gannett Broadcasting Services (original owner).

Ownership Guy Gannett Pub. Co (Portland Press Herald and Express, Augusta Kenebec Journal and Waterville Sentinel, all Maine). See "Newspaper Ownership."

Network. CBS-TV (primary).

Rep Avery-Knodel, Foster & Creed (New England).

Color facilities network.

Highest hour rate. \$500.

Executives Mrs. Jean Gannett Williams, pres; Creighton E. Gatchell, vp & gen mgr; Samuel G Henderson Jr, vp in charge of television, Richard E Bates, coml mgr; William G Wadman, prog mgr & film buyer; John M. Havey, prom mgr, Nunzi Casavola, news dir; Roger W. Hodgkins, engineering vp.

Washington atty Dow, Lohnes & Albertson. Radio affiliate: WGAN.

PRESQUE ISLE, Aroostook County (ch. 8, 10+,

WAGM-TV (Oct. 13, 1956) ch. 8; power—27.5 kw visual, antenna height—350 feet above average terrain, 290 feet above ground. Address 489 Main St. Phone: Porter 9-2461. TWX PI 03.

TWX PI 03.

Licensee: Aroostook Broadcasting Corp.
(original owner).
Ownership: See Community Broadcasting
Service Stations in "Group Ownership."
Network: ABC-TV (secondary), CBS-TV
(primary), NBC-TV (secondary)
Rep. Hollingbery; Kettell-Carter (New England)

Rep. Hollingbery; Retten-Carter, Maland).

Highest hour rate \$225
Executives: Horace A Hildreth, pres; Walter L. Dickson, exec vp; Stanley A. Lyons, gen mgr, Robert Gold, natl sales mgr; Keith H. Fowles, tv operations dir; William B. Stevenson, station, sales & prom dir; George Mulherin, news dir; John Richards, chief engr. Washington atty: Fly, Shuebruk, Blume & Gaguine.

Gaguine. Radio affiliate: WAGM.

ROCKLAND, Knox County (ch. 25-)

RUMFORD, Osford County (ch. 55-)

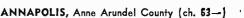
VAN BUREN, Aroostook County (ch. 15-)

WATERVILLE, Kennebec County (ch. 35+)

58 pages of market facts for all counties starts p. F-1

MARYLAND

Non-commercial educational.



BALTIMORE, (Independent City), (ch. 2+, 11-) 13+, 18, *24+, 72-)

WBAL-TV (March 11, 1948) ch 11; power—316 kw visual, 158 kw aural; antenna height—730 feet above average terrain, 729 feet above ground

730 feet above average terrain, 729 feet above ground.

Address: 2610 N. Charles St, zone 18. Phone: Hopkins 7-3000. TWX BA-560.

Licensee Hearst Corp. (original owner).

Ownership: See "Newspaper Ownership" and Hearst Stations in "Group Ownership."

Network: NBC-TV (primary).

Rep. Petry

Color facilities network, local film, local live, local slides

Highest hour rate: \$1,500.

Video tape RCA

Executives Brent O Gunts, vp & station mgr; Willis K Freiert, asst station mgr & sales dir; A. Eugene McCurdy, sales mgr; John P Frankenfield, prog dir, Henry F. Hines, prom mgr; Galen Fromme, news mgr; John T Wilner, engineering dir.

Will. TV (Nov. 2, 1948) ch. 13: power—316

WJZ-TV (Nov. 2, 1948) ch 13; power—316 kw visual, 158 kw aural; antenna height—732 feet above average terrain, 729 feet above ground.

feet above average terrain, 729 feet above ground.

Address: Television Hill, zone 11 Phone: Mohawk 4-7600 TWX BA 53 & BA 386.

Licensee: Westinghouse Broadcasting Co. (acquired station June 27, 1957).

Ownership: See Westinghouse Broadcasting Co Stations in "Group Ownership."

Network. ABC-TV (primary).

Rep' Television Advertising Representatives. Color facilities: network Highest hour rate: \$1,732.

Video tape: Ampex (2).

Executives: Donald H. McGannon, pres; John L McClay, gen mgr; Robert E. Newsham Jr, sales mgr, Joel Chaseman, prog mgr; Harry Zvi Shoubin, asst prog mgr; H. Taylor Vaden, adv-sales prom mgr, Keith McBee, news dir; Ben Wolfe, chief engr; Thomas V. Dukehart, public relations dir; R. Earl Higgins, business mgr.

WMAR-TV (Oct 27, 1947) ch. 2; power—100 kw visual, 50 kw aural; antenna height—730 feet above average terrain, 729 feet above

Address: Baltimore & Charles St., zone 3. none Mulberry 5-5670. TWX BA-167.
Licensee: The A. S. Abell Co. (original own-

slides.

Highest hour rate: \$1,650.

Video tape: RCAy
Executives: Gary Black, chmn of board;

Wm. F Schmick Jr., pres; Ewell K. Jett, vp.
gen mgr; Donald P. Campbell, administrative
asst; Ernest A Lang, coml mgr; Robert B,
Cochrane, prog dir; David V. R. Stickle, film
buyer & news dir; Anton G. Picha, prom dir;
Carlton G. Nopper, chief engr.

Washington atty: Hogan & Hartson.

WTLF (granted Dec. 9, 1953; not on air, target date unknown) ch. 18 power—21 4kw visual, antenna height—480 feet above average terrain, 601 feet above ground.

Address: 912 N. Charles St.
Permittee: United Broadcasting of Eastern Maryland Inc.
Ownership: See United Broadcasting Co. Stations in "Group Ownership."
Washington atty Cohn & Marks.
Radio affiliate: WSID.

CAMBRIDGE, Dorchester County (ch. 22+)

CUMBERLAND, Allegany County (ch. 17+, 30-)

FREDERICK, Frederick County (ch. 62)

HAGERSTOWN, Washington County (ch. 52,



WMAR-TV LEADERSHIP IN BALTIMORE'S 3-STATION MARKET!

MORE
HOMES POTENTIAL
WMAR-TV
856,900
STATION B
757,500
STATION C

768,700

MORE AUDIENCE**

	MONDAY THRU FRIDAY				SUNDAY THRU SATURDAY	
STATIONS	Morning		Alternoon		Night	
	6 AM-9 AM Homes	9 AM-Noon Homes	Noon-3 PM Homes	3 PM-6 PM Homes	6 PM-9 PM Homes	9 PM-Mid. Hames
	.00 -	(00)	- 00 -	.00	.00 -	: 00
STATION A	92	244	218	294	572	618
STATION B	295	205	189	342	659	860
WMAR-TV	135	404	674	447	790	931
AVG.H.U.T.	273	853	1081	1083	2021	2409

* June ARB

THE JUNE 1960 NIELSEN TELEVISION AUDIENCE REPORT AGAIN SHOWS WMAR-TV with Leadership, as the Baltimore station delivering MORE Share Of Metro Audience! MORE Total Homes Reached! (225 Quarter-Hour Firsts in Ratings! 262 Quarter-Hour Firsts in Homes Viewing!)

in Maryland Most People Watch

SUNPAPERS TELEVISION . BALTIMORE 3, MD.

Represented Nationally by THE KATZ AGENCY, INC.



CHANNEL 2

^{*} Below minimum Reporting Standards or not regularly scheduled.

Ty Stations CONTINUED

MARYLAND CONTINUED

SALISBURY, Wicomico County (ch. 16+)

WBOC-TV (July 15, 1954) ch 16, power—15.5 kw visual, 8.9 kw aural, antenna height-620 feet above average terrain, 651 feet above ground

Address Radio-Tv Park Phone Pioneer 9-6131 TWX ZM06
Licensce Peninsula Broadcasting Co (original owner)
Ownership John W. Downing, 12 28%, Lee W. Allen, 9 95%, I L. Benjamin, 11%, Virginia P. Ward, 6% Charles J Truit, 2 5%, Edward Webb, 3% and others
Network ABC-TV (primary), CBS TV (pilmary), NBC-Tv (secondary)
Rep Headley-Reed
Highest hour rate \$225
Executives John W Downing, pies, Charles
J. Truitt, vp, gen mgr, piom mgi & natl coml
mgr, Jack Downing Jr, prog dir & film buyer,
Chuck Truitt Jr, news dir, Jack W. Ward
chief engr.
Washington atty Dow Lohnes & Albertson

Chief engr.

Washington atty Dow, Lohnes & Albertson
Radio affiliate WBOC.

MASSACHUSETTS

*Noncommercial, educational.

ADAMS (See North Adams allocation)

WCDC (Feb. 5, 1954) ch. 19; power—122kw visual, 617kw aural, antenna height—2,000 feet above average terrain, 148 feet above ground.

ground
Address' P O Box 10, Albany 1, N Y Phone
Hobart 3-2225 TWX TROY 373
Licensee Capital Cities Broadcasting Corp
(acquired station Feb 22, 1957)
Ownership. See Capital Cities stations in
"Group Ownership."
Highest Hour Rate Sold as satellite of and
in combination with WTEN (TV) Albany
N. Y, which see for sales data, executives and
other information.
Color facilities network

AMHERST, Hampshire County (ch. *82)



BARNSTABLE, Barnstable County (ch. 25+)

BOSTON, Suffolk County (ch. *2+, 4-, 5-, 7+, 38, 44+, 56

WBZ-TV (June 9, 1918) ch 4, powci—56 26 kw visual, 28 2 kw aural, antenna height—1.180 feet above average teriain, 1199 feet above ground Address 1170 Soldier's Field, zone 34 Phone Algonquin 4-5670 TWX BRTN 1054
Licensee Westinghouse Broadcasting Co (citeinal owner)

Aigonquin 4-56/0 TWX BRTN 1054
Licensee Westinghouse Broadcasting Co
(original owner)
Ownership See Westinghouse Broadcasting
Co Stations in "Group Ownership."
Network NBC-TV (primary).
Rep Television Advertising Representatives
Color facilities network
Highest hour rate \$2,600
Video tape Ampex (2)
Executives Donald H McGannon, pies,
James E, Allen, gen mgr, Kenneth T MacDonald, coml mgr, Heibert Cahan, prog dir &
film buyer, William B Colvin, prom mgi,
Francis E Whitmarsh, news dir, William H
Hauser, chief engr Hauser, chief engr Radio affiliate WBZ-AM-FM

'WGBH-TV (May 2, 1955) ch 2, power— 100 kw visual, 50 kw aural, antenna height— 660 fect above average terrain, 233 feet above ground

Address 84 Massachusetts Ave, Cambridge 39 Phone University 4-6400
Licensee WGBH Educational Foundation

Licensee WGBH Educational Foundation (original owner)
Video tape Ampex
Executives Ralph Lowell, pres, Hartford
N Gunn Jr., gen mgi, Robert L Larsen, prog
dir, Frank Harvey, chief engi, David M Davis
assi gen mgr for tv, Gregory G Harney, tv
piod mgr, Henry Morgenthau III, tv projects
mgi, Norman J Feathei film mgr, Peter
Winn, dir of public relations, John R Hurley,

dir of operations, Jeffrey L Myles, mgr of technical operations. Washington atty, Covington & Burling Radio affiliate: *WGBH-FM.

WHDH-TV (Nov 26, 1957) ch. 5 power—64 6 kw visual, 32 4 kw aural, antenna height—1,140 fcet above average terrain, 1,249 65 feet

Address 50 Morrissey Blvd, zone 25 Phone Avenue 8-5000 TWX Dorchester 1056 Licensee WHDH Inc (original owner). Grant vacaled by FCC, but station permitted to continue operation with special tempolary authority

Ownership Same ownership as Boston Herald-Traveler, Also see "Newspaper Ownership" Network ABC-TV (primary), CBS-TV (sec-

Network ABC-TV (primary), CBS-TV (secondary)

Rep Blait-Tv
Color facilities network, local film, local live local slides
Highest hour rate \$3 000
Video tape RCA & Ampex
Executives Robert B Choate, pres William B McGrath, vp & managing dir, Alexander Tanger, vp & coml mgi, Leslie Arries Ji, television dir, Joseph Levine, film buyer & news dir, Philip K Baldwin, chief engr.
Washington atty Dempsey & Koplovitz Radio affiliate WHDH
WIDW (granted May 12, 1953, not on air,

Radio affiliate WHDH

WJDW (granted May 12, 1953, not on air, target date unknown) ch 44, power—282kw visual, antenna height—580 teet above average terrain, 539 feet above ground Pei mittee J D. Wrather Jr Ownership Mr Wrather is stockholder in Transcontinent Television Corp. (see "Group Ownership" under that listing)

Washington atty Welch, Mott & Morgan.

WNAC-TV (June 21, 1948) ch 7, power—316 kw visual, 158 kw aural, antenna height—480 feet above average terrain, 428 feet above ground

480 feet above average terrain, 428 feet above ground
Address 21 Brookline Avc, zone 15 Phone Commonwealth 6-0800 TWX BS89
Licensee RKO General Inc (original owner).
Exchange for WRCV-AM-TV Philadelphia pending FCC approval
Ownership See RKO General Stations.
Network CBS-TV (primary)
Rep H-R Television
Color facilities network
Highest hour rate \$3 000
Executives Norman Knight, gen mgr,
George Steffy, exec vp, Thomas Bateson, vp,
sales, Proctor Jones, nati sales mgr, John D
Maloy, prog dir, Guy Giampapa, film buyer,
George Hallberg, prom mgr, Leland Bickford,
news dir, Harry Whittemore, chief engr
Washington atty Pierson, Ball & Dowd.
Radio affiliate WNAC, WRKO (FM).

WHAT DO YOU ASK OF A "TV" STATION?

DOMINANCE? No other Station puts a consistent signal in the WBOC-TV \$430,000,000 market area.

AUDIENCE? WBOC-TV programs rate up to 68.6 with 89 to 92 per cent "set-in-use" nightly.

PROGRAM? WBOC-TV carries 21 per cent local-regional live, 19 per cent film and 60 per cent ABC, CBS and NBC Networks. On the average WBOC-TV carries 15 to 17 of the 20 top nationally rated programs.

COMMUNITY SERVICE? WBOC-TV devotes one-half hour of prime time, every weekday to area public service programs; also 1½ hours daily, Monday through Friday, during the school year WBOC-TV, in co-operation with the Delaware-Maryland-Virginia public school systems, telecasts live from its studios to classrooms courses in science, foreign languages, art and music as part of the schools' regular curriculum.

ACCEPTABILITY? WBOC-TV averages 159 national and nearly 200 local-regional advertisers.

CONTACT: a Headley-Reed man, or WBOC-TV, Radio-TV Park, Salisbury, Md. Charles J. Truitt, Gen. Mgr. John W. Downing, Pres.

WXEL (not on air, target date unknown) ch. 38, power—251kw visual antenna height—490 feet above average teirain, 444 feet above ground.

Permittee Ajax Enterprises
Ownership: See Herbert Mayer Stations in "Group Ownership."
Washington atty: Schaifeld & Baron

"Group Ownership." Washington atty: Schaifeld & Baron

BROCKTON, Plymouth County (ch. 62)

CAMBRIDGE (See Boston allocations)

WTAO-TV (not on air, suspended operation but has not turned in construction permit) ch 56; power—215 kw, antenna height—470 feet above average terrain, 289 feet above ground.

Permittee Harvey Radio Laboratories Inc Ownership Frank Lyman Jr, 741% and Harvey Radio Laboratories Inc, Cambridge, 259% (of which Mr. Lyman is principal

Radio affiliate WTAO

EASTHAMPTON, Hampshire County (ch. 61)

FALL RIVER, Bristol County (ch. 46-, 68)

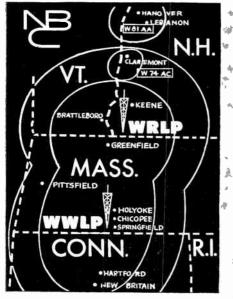
GREENFIELD, Franklin County (ch. 32+, 68-)

WRLP (Keene, N. H; Brattleboro, Vt.)
(July 1, 1957) ch. 32, power—200kw visual,
100kw auial, antenna height—920 feet above
average terrain, 666 feet above ground.
Address P.O. Box 32, Noithfield, Mass
Phone 336 TWX SM 462
Licensee Springfield Television Broadcasting
Corp (original owner)
Ownership See Springfield Tv Broadcasting Co Stations in "Group Ownership"
Highest hour rate Sold as satellite of
WWLP (TV) Springfield, Mass
Washington atty. McKenna & Wilkinson

WRLP Translators: W74AB Athol, Mass, Springfield Television Broadcasting Corp., c/o Wm L Putnam, Box 2210, Spring, Mass, W74AC Claremont, N. H, Springfield Television Broadcasting Corp: W81AA Lebanon and Hanover, N. H, Springfield Television Broadcasting Corp

HOLYOKE (See Springfield)

LAWRENCE, Essex County (ch. 72)



WRLP - Channel 32

ratings audience sales

SEE YOUR HOLLINGBERY REPRESENTATIVE



LOWELL, Middlesex County (ch. 78)

NEW BEDFORD, Bristol County (ch. 6+, 28-,

NORTH ADAMS, Berkshire County (ch. 19, *80+)

PITTSFIELD, Berkshire County (ch. 64+)

SPRINGFIELD, Hampden County-HOLYOKE, Hampden County (ch. 22, 40)

WHYN-TV (April 14, 1953) ch. 40; power—
186kw visual, 93 3kw aural, antenna height—
1,000 feet above average terrain, 144 feet above ground.
Address. 1300 Liberty St. Phone. Republic 4-1126. TWX 566.
Licensee Hampden Hampshire Corp (original owner).

nal owner).

Ownership Republican Television Inc, 50%; William R Dwight and family, 166%. Valley Photo Engraving Coip Holyoke, Mass, 166%, and Charles N. DeRose and family, 166%. Republican Television is owned by Employee's Beneficial Fund of Springfield Union and News. Dwight family owns Valley Photo Engraving Corp and the Holyoke Transcript & Telegram; DeRose family owns Northampton Gazette. Also see "Newspaper Ownership"

Network ABC-TV (primary), CBS-TV (secondary).

ondary).

Rep. Branham.
Color facilities network.
Highest hour rate \$600
Executives: William Dwight Sr., pres;
Charles N DeRose, gen mgr. Zack Land, comi
mgr; Murray Tesser, prog dir & film buyer,
Noah LaMountain, prom mgr; John Deegan,
news dir, Haiold Schumacher, chief engr.
Washington atty Bingham, Collins, Porter &
Kistler.
Radio affiliate WHYN AND THE

Radio affiliate WHYN-AM-FM.

WWLP (March 17, 1953) ch. 22, power—214kw visual, 107kw aural, antenna height—750 feet above average terrain, 403 feet above ground

750 feet above average terrain, 403 feet above ground
Address P. O Box 2210, zone 1 Phone State 5-5311 TWX SM 462.
Licensee Springfield Television Broadcasting Corp (original owner)
Ownership. See Springfield Tv Broadcasting Co. Stations in "Group Ownership"
Network: NBC-TV (primary).
Rep Hollingbery.
Highest hour rate: \$700 Rate includes satellite WRLP (TV) Greenfield, Mass., and translators serving Claremont, Hanover & Lebanon, N. H., and White River Junction, Vt Color facilities network, local slides.
Video tape. Ampex.
Executives: William L. Putnam, pres & gen mgr, George R. Townsend, vp for engineering; James H Feiguson Jr, vp for sales, Paul A Brissette, local sales mgr; Jerome A. Barnes, vp for programing; Wallace Sawyer, film mgr: Francis J. Doherty Jr. promotion mgr, Edward M. Kennedy, news dir, Donald C. Shaw, chief engr.

engr. Washington atty. McKenna & Wilkinson.

WORCESTER, Worcester County (ch. 14, 20)

WWOR-TV (Nov 16, 1953) ch. 14, power—
16 2 kw visual; 8 71 kw aural; antenna height—
810 teet above average teirain, 254 feet above ground Same address, network, rep, and attorney as WWLP (TV) Springfield, Mass.
Licensee Springfield Tv Broadcasting Corp Ownership See Springfield Tv Broadcasting Corp Ownership See Springfield Tv Broadcasting Co Stations in "Group Ownership"
Executives Francis J. Doherty Jr., station mgr. James H McMahon, chief engr. Rest of staff same as WWLP (TV) Springfield, Mass.
Highest hour rate: \$300.

WWOR-TV Translators: W74AF Pittsfield-Adams, Mass, Springfield Television Broad-casting Corp. c/o William L. Putnam, Box 2210, Springfield, Mass.

58 pages of market facts for all counties starts p. F-1

The

"Million

Dollar

Club"*

reads

<u>Broadcasting</u>

most

thoroughly

- ARB Survey

Membership in The Million Dollar Club is restricted to advertising agency executives responsible for allocation of over \$1,000,000 yearly in broadcast advertising. (See page D-61 for Top Advertising Agencies-1952 59)



THE MOST FOR YOUR MONEY IN EASTERN MICHIGAN

MARCH ARB CONFIRMS WNEM-TV'S DOMI-NANCE IN BAY CITY-SAGINAW-FLINT AREA

WNEM-TV is 1st in Eastern Michigan in Homes Reached

*ARB Avg.

Ho	mes Reache
WNEM-TV	59,400
Flint Station A	43,000
Lansing Station A	29,500
Lansing Station B	15,800
Saginaw Station A	9,800

In FLINT . . .

Michigan's second city with an official population of 194,940, all surveys prove WNEM-TV is number one!

In the SAGINAW **BAY CITY**

> Metro Area, WNEM-TV nearly doubles the audience of its closest competition ...

*ARB **SHARE** OF AUDIENCE

(March, 1960) 9:00 am-12 Mid. Sun.-Sat.

> WNEM-TV 52.1

Flint Station A 30.6

Saginaw Station A 11.9

SEE THE MARCH ARB FOR WNEM-TV'S DOMINANCE IN:

- Late Night News
- Syndicated Programming
- Quarter-Hour Leadership

FLINT . SAGINAW . BAY CITY









MICHIGAN

*Non-commercial educational.

ALMA, Gratiot County (ch. 41+)

ALPENA, Alpena County (ch. 9+, *11, 30-) NEW (not on air; granted July 27, 1960) ch 9.

Lake Huron Broadcasting Corp.

ANN ARBOR, Washtenaw County (ch. 20+, *26-)

BAD AXE, Huron County (ch. 46-)

BATTLE CREEK, Calhoun County (ch. 58-, 64-) WILK-TV (See Lansing)

BAY CITY, Bay County (ch. 5-, 63-, *73+)

wnem. Tv (Feb. 16, 1954) ch. 5; power—
100 kw visual, 50 kw aural; antenna height—
1,000 feet above average terrain, 1,056 feet above ground.
Address: 5700 Becker Rd., Saginaw. Phone:
Pleasant 5-8191. TWX SG-76.
Licensee: Gerity Broadcasting Co. (original owner)

owner)
Ownership: James Gerity Jr., 100%.
Network: NBC-TV (primary).

Rep: Petry. Color facilities: network, local film, local

slides.

Highest hour rate: \$800.

Video tape: Ampex.
Executives: James Gerity Jr., pres; Tom
Matthews, gen mgr; Hal Stone, operations
mgr; Vince Collins, prog dir; Tom Matthews,
film buyer; Leo Heisel, chief engr.
Washington atty: Berge & Fox.

BENTON HARBOR, Berrien County (ch. 40+)

BIG RAPIDS, Mecosta County (ch. 39)

CADILLAC, Wexford County (ch. 13-, 45)

WWTV (Jan. 1, 1954) ch. 13, power—316 kw visual, 158 kw aural; antenna height—1,650 feet above average terrain, 1,281 feet above ground.

ground.
Address: 417 N. Mitchell St. Phone: Prospect 5-3478. TWX CA 325.
Licensee: Fetzer Television Inc. (acquired station Sept: 1, 1958).
Ownership: See John E. Fetzer stations in "Group Ownership."
Network: ABC-TV (secondary), CBS-TV (primary)

Network: ABC-TV (primary)
Rep: Avery-Knodel
Color facilities. network
Highest hour rate: \$400
Executives: John E. Fetzer, pres; Gene
Ellerman, vp & gen mgr; Daryl Sebastian, asst
gen mgr; Leonard A Swanson, gen sis mgr;
John Wheat, prog dir; R. Dwight Wheeler,
operations mgr; J. Michael Jones; news dir;
Linda Reese, women's dir, Ron Baker, chief
engr.

engr.
Washington atty: Dow, Lohnes & Albertson.

CALUMET, Houghton County (ch. 5)

CHEBOYGAN, Cheboygan County (ch. 4+, 36+) CHEBOYGAN, Cheboygan County (ch. 4+, 36+)
WTOM-TV (May 16, 1959) ch. 4; power—
100 kw visual; antenna height—620 feet above
average terrain, 590 feet above ground,
Address executive office—Paul Bunyon
Bldg., Traverse City. Studio—Cheboygan.
Phone: Windsor 7-7675, Traverse City. Madison 7-5638, Cheboygan.
Licensee Midwestern Broadcasting Co. (original owner).
Ownership: See Midwestern Broadcasting
Co. Stations in "Group Ownership."
Network: ABC-TV (secondary), NBC-TV
(primary).

Network: ABC-1v (scondary, (primary).
Rep Venard, Rintoul & McConnell.
Highest hour rate: \$320 (with WPBN-TV Traverse City).
Executives: Les Biederman, pres; Robert E. Detwiler, comi mgr; William Kiker, chief engr. Washington atty: Dow, Lohnes & Albertson.

COLDWATER, Branch County (ch. 24-)

DETROIT, Wayne County (ch. 2+, 4, 7-, 50-, *56, 62)

*56, 62)

CKLW-TV (Windsor, Ontario) (Sept. 16, 1954) ch. 9; power—325kw visual, 180kw aural; antenna height—670 feet above average terrain, 652 feet above ground.
Address: 3300 Guardian Bldg., Detroit, zone 26. Phone: Woodward 1-7200. TWX DE4S.
Licensee: Western Ontario Broadcasting Co. (original owner).
Ownership: Controlled by RKO General Inc. (see "Group Ownership").
Network: CBC.
Rep: Young.
Executives: J. E. Campeau, pres & gen mgr; Norm Hawkins, gen sls mgr; S. C. Ritchie, operations mgr & program dir; Art MacColl, film buyer; Art Gloster, promotion mgr; Austin Grant, news dir; Stewart Clark, chief engr.
Radio affiliate: CKLW-AM-TM.
WBID-TV (not on air, granted Nov. 19, 1953;

WBID-TV (not on air, granted Nov. 19, 1953; target date unknown) ch. 50.

Address: 520 Bates St.
Permittee: Woodward Broadcasting Co.
Ownership: See Woodward Broadcasting Co.
Stations in "Group Ownership."

Washington atty: Fly, Shuebruk, Blume & Gaguine.

WJBK-TV (Oct. 24, 1948) ch. 2; power—100 kw visual, 50 kw aural; antenna height—1,000 feet above average terrain, 1,057 feet

above ground.
Address: 7441 Second Blvd., zone 2. Phone:
Trinty 3-7400. TWX DE 891
Lucensee: Storer Broadcasting Co. (original

owner), Ownership: See Storer Broadcasting Co. in "Group Ownership." Also see "Newspaper Own-

Ownership: See Storer Broadcasting Co. in "Group Ownership." Also see "Newspaper Ownership."

Network: CBS-TV (primary).

Rep: Katz Agency.
Color facilities: network, local film, local live, local slides.
Highest hour rate \$2,600.
Video tape: Ampex (2).
Executives. George B Storer, pres; Bill Michaels, vp & managing dir; Keith T McKenney, local sales mgr; Robert S Buchanan, natl sales mgr; Ralph Hansen, prog dir & film buyer; Donn Shelton, audience prom mgr, Dr. John Dempsey, news & public affairs dir; Joseph B. Haigh, chief engr.

Washington atty: Robert F. Jones.
Radio affiliate: WJBK-AM-FM.

*WTVS (Sept. 1955) ch. 56; power—178 kw visual, 100 kw aural; antenna height—540 feet above average terrain, 538.1 feet above ground Address: 18323 James Couzens, zone 35. Phone: University 4-5827
Licensee. Detioit Educational Television Foundation (original owner).

Video tape Ampex
Executives C. Allen Harlan, pres boaid of trustees; Franklin G Bouwsma, exec sec, Joseph Welling, traffic co-ordinator & prog dir; Zona Bollweg, prom mgr; John Browne, chief engr.

Washington atty Krieger & Jorgensen.

INTERESTED IN BUYING OR SELLING ONE OF THE 21 TV 31 FM 103 AM

STATIONS* OPERATING IN

MICHIGAN CONTACT THE NEAREST OFFICE OF-

HAMILTON - LANDIS

& Associates, Inc.—Nationwide Brokers

THE NEAREST OFFICE TO MICHIGAN IS-1714 Tribune Tower, Chicago-DElaware 7-2754 *As of August 1, 1960

WWJ-TV (March 4, 1947) ch. 4; power—
97 7 kw visual, 50.1 kw aural; antenna height—
1,010 feet above average terrain, 1,063 feet
above ground
Address: 622 Lafayette, zone 31. Phone:
Woodward 2-2000. TWX Eastel CD.
Licensee: The Evening News Assn. (original
owner).
Ownership: Licensee publishes Detroit News.
See "Newspaper Ownership."
Network: NBC-TV (primary).
Rep: Peters, Griffin, Woodward; Andy McDermott (Canada).
Color facilities: network, local film, local
live, local slides
Highest hour rate \$2,700.
Video tape: Ampex (2).
Executives: Edwin K. Wheeler, gen mgr;
Don DeGroot, asst gen mgr, James Schiavone,
station mgr & film buyer; Henry C. Rogers,
business mgr, Ray W. Colie, sales mgr, John
A. Wales, natl sales mgr; A. Glenn Kyker, prom
mgr; Ian K. Harrower, prog & prod mgr; James
F. Clark, news editor; Edgar J. Love, gen engrg
mgr.
Washington atty: Pierson, Ball & Dowd.

F. Clark, news call, mgr. Washington atty: Pierson, Ball & Dowd. Radio affiliate. WWJ-AM-FM.

WXYZ-TV (Oct. 9, 1948) ch 7; power—316 kw visual, 158 kw aural; antenna height—1,000 feet above average teirain, 1,073 feet above ground

1,000 feet above average terrain, 1,073 feet above ground Address: 20777 W. Ten Mile Rd., zone 41. Phone. Kenwood 4-7000 TWX SOU MICH 273. Licensee: WXYZ Inc (original owner). Ownership: See ABC Owned Stations in "Group Ownership." Network: ABC-TV (primary) Rep. Blair-Tv (primary) Rep. Blair-Tv (Highest hour rate: \$2,600. Video tape. Ampex (2). Executives. John F. Pival, pres & gen mgr; Ralph Dawson, natl sales mgr, Kent Fredericks, local sales mgr; Peter Strand, prog mgr & film buyer; James Galvin, prom mgr; Richard Femmel, news dir, Charles Kocher, chief engr chief engr Washington atty McKenna & Wilkinson, Radio affiliate: WXYZ-AM-FM.

EAST LANSING, Ingham County (ch. 60+)

EAST TAWAS, losco County (ch. 25-)

ESCANABA, Delta County (ch. 3+, *49) WBEY-TY (not on air, granted July 30, 1959, target date unknown) ch 3: power 100kw visual; antenna height—850 feet above average terrain, 810 feet above ground.

Permittee: Norbertine Fathers.
Note: To operate as satellite of WBAY-TV Green Bay, Wis.

FLINT, Genesee County (ch. 12-, 16-, *22-,

WJRT (Oct. 12, 1958) ch. 12; power—316 kw visual, 158 kw aural, antenna height—940 feet above average terrain, 999 feet above ground. Address. 2303 Lapeer Rd, zone 3. Phone: Cedar 9-6611. TWX FL 51.
Licensee: WJR, The Goodwill Station Inc. (original owner).

Address. 2303 Lapeer Rd, Zone 3. Phone: Cedar 9-6611. TWX FL 51.
Licensee: WJR, The Goodwill Station Inc. (original owner).
Ownership L. R Jackson & Bank of America, tr., u/w of Geo. A Richards, 25.9%; C. Russell Feldmann & L. R Jackson, tr. for G. A. Richards' Life Insurance Trust, 8.2%; Rozene R. Moore, 5.3%; Frances S Parker, 38%; John F. Patt, 2.7% and others.
Network. ABC-TV (primary)
Rep Harrington, Righter & Parsons Color facilities network.
Highest hour rate \$800.
Video tape Ampex
Executives: John F. Patt, chmn of board; Worth Kramer, pres, A Donovan Faust, gen mgr; Robert Mart, sales mgr, Franklin R. Mitchell, prog dir & film buyer; Frank Benesh, news dir, Clarence Jones, chief engr.
Washington atty. Kirkland, Ellis, Hodson, Chaffetz & Masters
Radio affiliate WJR Detroit.

GLADSTONE, Delta County (ch. 40-)

GRAND RAPIDS, Kent County (ch. 8+, *17+,

WMCN (not on air, granted Sept. 2, 1954; target date unknown); ch 23.
Address. 123 Pearl St., N.W.
Permittee: Peninsular Broadcasting Co.
Ownership: H. & E. Balaban Corp., 50%;
John D. Loeks, 33%%; Howard W. Freck, 16%% For Balaban interests see H. & E. Balaban Corp Stations in "Group Ownership."
Washington atty: McKenna & Wilkinson.
WOOD-TV (Aug 15, 1949) ch. 8; power—

WOOD-TY (Aug 15, 1949) ch. 8; power—316 kw visual, 158 kw aural; antenna height—1,000 feet above average terrain, 920 feet above

ground
Address: 120 College Ave SE, zone 3. Phone.
Glendale 9-4125 TWX GR 281.
Licensee: WOOD Broadcasting Inc. (acquired station May 22, 1957).
Ownership See Time Inc. stations in "Group Ownership." Also see "Newspaper Ownership."
Network: ABC-TV (secondary), NBC-TV (Drimary). (primary)

(primary).

Rep: Katz
Color facilities: network.
Highest hour rate. \$1,175.
Executives: Willard Schroeder, pres & gen
mgr; John S. Markward, sales mgr, Peter
Kizer, prog dir; Bob Smith, film buyer; Clark
Grant, prom mgr; Dick Cheverton, news dir,
Charles Robison, chief engr.
Washington atty Pierson, Ball & Dowd.
Radio affiliate: WOOD.

HOUGHTON, Houghton County (ch. 19, *25)

IRON MOUNTAIN, Dickinson County (ch. 8-,

wirm (granted Nov. 12, 1959; not on air, target date unknown) ch. 8; power—120 kw visual, antenna height—1,100 feet above average terrain, 898 feet above ground.
Address, Mason & Roosevelt Sts., Green Bay, Wis.

Permittee: Valley Telecasting Co. (original

owner).
Ownership: See Valley Telecasting Stations in "Group Ownership"
Executives: Jack R Gennaro, gen mgr.
Washington atty McKenna & Wilkinson.

IRON RIVER, Iron County (ch. 33-)

IRONWOOD, Gogebic County (ch. 12+, 31-)

JACKSON, Jackson County (ch. 48) WILK-TV (See Lansing)

KALAMAZOO, Kalamazoo County (ch. 3-, *46,

WKZO-TV (June 1, 1950) ch. 3; power—100 kw visual, 50 kw aural; antenna height—1,000 feet above average terrain, 952 feet above ground

Address: 590 W. Maple St. Phone: Fireside 5-2101, TWX KZ 33, Licensee: Fetzer Broadcasting Co. (original

Ownership: See John E. Fetzer stations in "Group Ownership."
Network: ABC-TV (secondary), CBS-TV

(primary).
Rep: Avery-Knodel.
Color facilities: network, local film, local

Color facilities: network, local him, local shides
Highest hour rate: \$1,300.
Executives: John E. Fetzer, pres; Carl E.
Lee, exec vp & gen mgr, Donald DeSmit, sales
mgr; Charles T. Lynch, prog dir & film buyer;
W. Hunt, prom mgr; Gordon Anderson, news
dir; Arthur Covell, chief engr.
Washington atty Dow, Lohnes & Albertson.
Radio affiliate: WKZO.

LANSING, Ingham County (ch. 6-, 54)

WILK-TV (Onondaga) (March 15, 1959) ch.

10 (share time with *WMSB); power—309 kw
visual, 174 kw aural, antenna height—975 feet
above average terrain, 982 8 feet above ground.
Address: 236 W Michigan Ave, Jackson,
Mich. Station also has studios in Lansing and
Battle Creek. Phone: State 3-2621 (Jackson).
TWX JS 87
Licensee: Television Corp. of Michigan Inc.
(original owner).
Ownership: Edward E. Wilson, 60%; Lansing
Broadcasting Co. (WILS Lansing, Mich.), 40%.
Mr. Wilson owns 35% of WPON Pontiac, Mich.,
and Lansing Broadcasting owns 55% of WPON.
John C. Pomeroy owns 26.9% of Lansing Broadcasting and 10% of WPON.
Network NBC-TV (primary).
Rep Venard, Rintoul & McConnell.
Color facilities: network.
Highest hour rate \$800.
Executives. John C. Pomeroy, pres, gen mgr
& film buyer; Martin Gialmo, gen sales mgr;
Stuart S Hazard, prod supervisor; Lester B.
Fishhaut, prom mgr, George Engle, news dir;
Donald L. Wright, chief engr
Washington atty Leo Resnick.
Radio affiliate WILS

WIMI-TV (May 1, 1950) ch. 6; power—100
kw visual, 50 kw aural, antenna height—

wJIM-TV (May 1, 1950) ch. 6; power—100 kw visual, 50 kw aural, antenna height—1,000 feet above average terrain, 1,023 feet above ground Address: P O Box 1226. Phone: Ivanhoe 2-1333. TWX LG-72.

Licensee: Gross Telecasting Inc. (original cowner).

Licensee: Gross Telecasting Inc. (original (owner).

Ownership' Harold F. Gross, 38.2%; Charlotte Gross, 11%, and their family and others as minority stockholders.

Network: CBS-TV (primary).
Rep Blair-Tv.
Color facilities' network.
Highest hour rate: \$1,000.
Executives. H. F. Gross, pres & gen mgr; Keith Oliver, sales mgr; John Kelin, prog dir; Philip Sherck, film buyer; Don Potter, news dir Carl Onken, chief engr
Washington atty: Fly, Shuebruk, Blume & Gagune.
Radio affiliate: WJIM-AM-FM.

*WMSB (March 15, 1959) ch. *10 (sharetime

*WMSB (March 15, 1959) ch. *10 (sharetime with WILX-TV); power—309kw visual, 174kw aural; antenna height—975 feet above average terrain, 983 feet above ground Address 600 Kalamazoo St., East Lansing, Mich Phone Edgewood 2-1511. TWX 2261. Licensee Michigan State U. (original owner). Video tape Ampex.

Video tape Ampex. Radio affiliate: WKAR-AM-FM.

LUDINGTON, Mason County (ch. 33) MANISTEE, Manistee County (ch. 15-)

MANISTIQUE, Schoolcraft County (ch. 14+)

MARQUETTE, Marquette County (ch. 6-, 13+, 17, *35)

WLUC-TV (March 20, 1956) ch. 6; power—100kw visual, 60 3kw aural; antenna height—790 feet above average terrain, 367 feet above ground.

Address. P. O. Box 546. Phone: Granite 5-4161.

Address. P. O. Box 546. Phone: Granite 5-4161.
Licensee North Central Broadcasting Co. (acquired station July 8, 1959).
Ownership: M & M Broadcasting Co., 52%;
Lake Superior Broadcasting Co., 48%. See Morgan Murphy Stations and Mining Journal Stations in "Group Ownership." See also "Newspaper Ownership"
Network CBS-TV (primary); ABC-TV (secondary); NBC-TV (secondary).
Rep. Hollingbery
Highest hour rate \$175.
Executives Morgan Murphy, pres; John H.
Borgen, gen mgr, coml mgr & film buyer; Kenneth Borst, prog dir; Gloria Smith, prom mgr;
Bruce Turner, news dir; Mike Kirkas, chief engr Washington atty: Scharfeld & Baron.

MIDLAND, Midland County (ch. 19+)

MOUNT PLEASANT, Isabella County (ch. 47-)

MUSKEGON, Muskegon County (ch. 29-, 35+)

PARMA, Jackson County-ONONDAGA, Ingham County (ch. 10) (See Lansing)

PETOSKEY, Emmet County (ch. 31)

PONTIAC, Oakland County (ch. 44+)

PORT HURON, St. Clair (ch. 34+)

WHIS-TV (not on air, granted Nov. 14, 1956; target date unknown): ch. 34. Address: 932 Military St. Permittee: Stevens-Wismer Broadcasting Co. Ownership: See Stevens-Wismer Stations in "Group Ownership."
Washington atty: Kirkland, Ellis, Hodson, Chaffetz & Masters. Radio affiliate: WHLS.

ROGERS CITY, Presque Isle County (ch. 24) 1960 BROADCASTING YEARBOOK . PAGE A-57

MICHIGAN CONTINUED

SAGINAW, Saginaw County (ch. 51-, 57-)

SAGINAW, Saginaw County (ch. 51—, 57—)

WKNX-TV (April 5, 1953) ch 57, power—
174 kw visual, antenna height—450 feet above average terrain, 465 feet above ground.

Address 221 S Washington Ave Phone Pleasant 3-4471, TWX SG 61

Licensee: Lake Huron Broadcasting Corp. (original owner)
Ownership William J, Edwards, Howard H. Wolfe and Rep. Alvin M. Bentley (R-Mich.) each one-third.

Network CBS-TV (primary).
Rep. Gill-Perna
Color facilities network.
Highest hour rate \$375
Executives William J Edwards, pres & gen mgr, Howard H Wolfe, station mgr, Robert M Chandler, coml mgr, Robert A Oliver, prog dir; Rep. Alvin M. Bentley, vp; Jack Newman, prod mgr, Dave McGee, news dir; Max W Thomas, chief engr.

Washington atty. McKenna & Wilkinson Radio affiliate WKNX

WNEM-TV (See Bay City)

WNEM-TV (See Bay City)

SAULTE STE. MARIE, Chippewa County (ch. 8, 10+, 28-, *34)

TRAVERSE CITY, Grand Traverse County (ch. 7+, 20-, *26+)

WPBN-TV (Sept. 13, 1954) ch. 7, power— 53 7 kw visual, 32 4 kw aural, antenna height— 60 feet above average terrain, 462 feet above

Address: Paul Bunyan Bldg Phone Windsor 7-7675.

Licensee Midwestern Broadcasting Co (orig-

Licensee Midwestern Broadcasting Co (original owner)
Ownership. See Midwestern Broadcasting Co stations in "Group Ownership"
Network: ABC-TV (secondary), NBC-TV (primary).
Rep Venard, Rintoul & McConnell Color facilities network
Highest hour rate: \$320. (with WTOM-TV Cheboygan).
Executives Les Biederman, pres; John Anderson, gen mgr; Robert E. Detwiler, coml mgr; William Kiker, chief engr.
Washington atty Dow, Lohnes & Albertson, Radio affiliate WTCM.

WAKEFIELD, Gogebic County (ch. 12+)

WEST BRANCH, Ogemaw County (ch. 21)

MINNESOTA

*Non-commercial educational

ALBERT LEA, Freeborn County (ch. 57-)

ALEXANDRIA, Douglas County (ch. 7, 36)

KCMT (Oct. 8, 1958) ch. 7; power—26 3 kw visual, 13 2 kw aural; antenna height—1,120 feet above average terrain, 1,133 feet above ground.

Address: P. O Box 28. Phone. Rockwell 3-5166.

Licensee Central Minnesota Television Co.

Licensee: Central Minnesota Television Co. (original owner)
Ownership. Thomas A. Barnestuble, 21%;
Julius Hetland, 10%, Earl C. Reineke, 10%;
Harold W. Bangert, 10%; Joseph O Perino,
3.5%; John J. McCarten, 3.5%; Lee H Johnson, 3.5% Kenneth C Bechtel, 3%; Earl W. Russell, 2.1%, Harold Bartz, 2.8%; Sidney E. Carlson, 3.3%, Donald J Kelly, 2.8%; Allen
D. Graves, 2.6%; Kenneth A Tessmer, 1.9%;
Ercel Aga, 1.5%; Everett Q. Walters, 1.5%,
Messrs. Bechtel, Tessmer, Aga and Walters
each own 25% of KXRA Alexandria, Minn.
Network: ABC-TV (secondary), NBC-TV
(primary).

(primary). Rep: Avery-Knodel; Harry Hyett (Minneap-

Rep: Avery-Knouer, Alexander Rep: Olis).
Color facilities network.
Highest hour rate \$200
Executives: Joseph O Perino, pres; Glenn W. Flint, gen mgr & film buyer; Ken Schneider, reg sales mgr; Kenneth Bechtel, prog dir, Russell Cox, prom mgr; John Haaven, news dir.
Washington atty. Segal & Marmet.

AUSTIN, Mower County (ch. 6-, 51+)

AUSTIN, Mower County (ch. 6—, 51+)

KNIMT (August 1953) ch. 6; power—100 kw visual, 50 kw aural, antenna height—350 feet above average terrain, 410 feet above ground. Address: Highway 105 Phone: Hemlock 7-2965. TWX 369 AUS MINN.

Licensee: Minnesota Iowa Television Co. (acquired station Oct. 29, 1958)
Ownership: See Black Hawk Stations in "Group Ownership."
Network: ABC-TV (primary).
Rep: Avery-Knodel.
Highest hour rate: \$350.
Executives: Thomas L. Young, gen mgr; Don Jones, local coml mgr; Stan Stydnicki, operations mgr & prog dir; Jan Adams, prom mgr; Christy Hansen, news dir; Leo Chenier, chief engr.

Washington atty: Roberts & McInnis.

Washington atty: Roberts & McInnis. Radio affiliate: KAUS.

PAGE A-58 • 1960 BROADCASTING YEARBOOK

BEMIDJI, Beltrami County (ch. 9, 24-)

BRAINERD, Crow Wing County (ch. 12-)

CLOQUET, Carlton County (ch. 44)

CROOKSTON, Polk County (ch. 21-)

DETROIT LAKES, Becker County (ch. 18+)

DULUTH, St Louis County-SUPERIOR, Douglas County (ch. 3, 6+, *8, 10+, 32, 38)

Douglas County (ch. 3, 6+, *8, 10+, 32, 38)

RDAL-TV (Duluth) (March 14, 1954) ch. 3; power—100kw visual, 50 kw aural, antenna height—990 feet above average terrain, 816 feet above ground
Addiess 218 Bradley Bldg zone 2. Phone:
Randolph 2-4466. TWX DU 7019.

Licensee Red River Broadcasting Co (oliginal owner) Sale to WGN Inc (WGN-AM-TV-Chicago Tilbune) pending FCC approval.
Ownership Estate of Dalton LeMasurier, 77 77%, Odin S Ramsland, 11 11%, Robert A Dettman, 11 11% Mr Ramsland and Mrs Dorothy LeMasurier (president of licensee but not a stockholder) each own 20% of WECL Eau Claire, Wis, and 16 % of KBIZ Ottumwa, Iowa Also, Mrs LeMasurier and Messrs Ramsland and Dettman own 18 6% each in KWEB Rochester, Minn.

Network CBS-TV (primary).

Rep Avery-Knodel, Harry Hyett (Minneapolis).

Rep Avery-Knodel, Harry Hyett (Minneapolis).
Highest hour rate \$500.
Color facilities. network
Executives. Dorothy LeMasurier, pres, Odin
S Ramsland, gen mgr. John Grandy, sales
mgr; Earl Henten, program dir & film buyer;
Donald LeMasurier, promotion mgr; Dick Anthony, news dir, R. A. Dettman, chief engr.
Washington atty Segal & Marmet.
Radio affiliate KDAL.

KDAL.TY Translators: K72AT Bemidji,

washington atty Segai & Marmet.
Radio affiliate KDAL.

KDAL-TV Translators: K72AT Bemidji,
Minn, Headwaters Television Translator
Corp, Box 83; K78AK Cass Lake, Minn. Headwaters Television Translator Corp, Box 83,
Bemidji; K70BG Deep River, Minn, Headwaters Television Translator Corp., Box 83,
Bemidji, K79AH International Falls, Minn.,
Minneonto Television Inc, c/o John Furuseth,
Chamber of Commerce Bldg, International
Falls, K70BV Kabetogama, Minn. Minneonto
Television Inc, c/o John Furuseth, Chamber of
Commerce Bldg, International Falls; K79AL
Orr, Minn, Minneonto Television Inc, c/o John
Furuseth, Chamber of Commerce Bldg., International
Falls; K72AW Virginia, Minn.,
Minneonto Television Inc, c/o John Furuseth,
Chamber of Commerce Bldg. International
Falls; K72BE Walker, Minn, Leech Lake Tv
Corp.

WDSM-TV (see Superior, Wis.)

WDSM-TV (see Superior, W1s.)

WHYZ-TV (granted May 15, 1958, not on air, target date unknown) ch 10, power—316kw visual; antenna height— 800 feet above average terrain, 816 feet above ground.
Address 2230 N. Farwell Ave, Milwaukee,

Wis.
Permittee WDUL Tv Corp.
Video tape: Ampex.
Ownership: Louis Caster, 50%, L. F. Gran,
25%, and Bruce R. Gran, 25%.
Washington atty Cohn & Marks.

ELY, St. Louis County (ch. 16)

FAIRMONT, Martin County (ch. 40+)

FARIBAULT, Rice County (ch. 20)

FERGUS FALLS, Otter Tail County (ch. 16-)

GRAND RAPIDS, Itasca County (ch. 20-)

HASTINGS, Dakota County (ch. 29+)

HIBBING, St. Louis County (ch. 13-)

WIRT (not on air; target date unknown) ch. 13, power—10.7kw visual; antenna height—460 feet above average terrain, 441 feet

Address: c/o Carl Bloomquist, Eveleth, Minn. Licensee: Carl Bloomquist Ownership: Mr. Bloomquist also owns WEVE Eveleth
Washington atty: A. L Stein.

INTERNATIONAL FALLS, Koochiching County (ch. 11)

LITTLE FALLS, Morrison County (ch. 14+)

MANKATO, Blue Earth County (ch. 12, 15-)

KEYC-TV (not on air, granted June 12, 1958, target date unknown) ch. 12; power—316kw visual; antenna height—1,116 feet above average terrain, 1,100 feet above ground.
Address Mankato.

average terrain, 1,100 feet above ground.

Address Mankato.
Permittee: KEYC-Lee Tv Inc. (acquired station, February 1960).
Ownership: Lee Radio Inc, 52%; KNUJ Inc., 16% and others. For Lee Radio holdings, see Forward Group in "Group Ownership."
Executives Virgil Halligan, sls mgr; Bob Cavanaugh, prog dir; Donald C. Borchert, chief engr.

MARSHALL, Lyon County (ch. 22+)

MINNEAPOLIS, Hennepin County-ST. PAUL, Ramsey County (ch. *2-, 4, 5-, 9+, 11-, 17,

KMSP (Jan. 5, 195b) ch 9, power—316 kw visual, 158 kw aural, antenna height—450 feet above average terrain, 601 feet above ground. Address 180 Foshay Tower, zone 2 Minneapolis Phone. Federal 9-8811. TWX MP 470. Licensee: United Television Inc (acquired station Dec 1, 1959)

Ownership. 20th Century-Fox Film Corp. Rep Young Television
Color facilities network
Highest hour rate \$1,200
Video tape Ampex
Executives Donald Swartz, pres gen mgr & film buyer, Richard Butterfield, coml mgr, Joseph Carney, prog dir & piom mgi, William Ingram, news dir; Gordon Benson, chief engr.

Ingram, news dir; Gordon Benson, chief engr.

KMSP-TV Translators: K79AF Olivia, Minn, Renville County Television Corp. c/o Robert G. Johnson; K80AL Redwood Falls, Minn, Redwood Television Improvement Corp. c/o Otto Smid; K78AM St. James, Minn, Watonwan Tv Improvement Assn, c/o Everett Reiff.

KSTP-TV (April 23, 1948) ch 5, power—100 kw visual, 589 kw aural, antenna height—580 feet above average teriain, 583 feet above ground.

Address: 3415 University Ave. St. Paul Co.

ground.
Address: 3415 University Ave, St Paul or
Minneapolis, zone 14 in both cities. Phone
Midway 5-2724 TWX 140
Licensee KSTP Inc (original owner)
Ownership: See Gold Seal stations in "Group
Ownership"

Ownership. See Gold Seal stations in Group Ownership. Network NBC-TV (primary)
Rep Petry
Color facilities network, local film, local

Color facilities network, local himselfs.

Highest hour rate \$1,650
Video tape: RCA (2).
Executives: Stanley E Hubbard pres & gen mgr, Kenneth M. Hance, exec vp & tieas, Stanley S Hubbard, vp, Marvin L Rosene, vp in charge of sales, James E Blake, natl tv sales mgi, William P. Davey, sales prom & publicity mgr, Harold Meier, tv news dir, Lawrence A. Larson, chief engr, Kenn R Barry, tv prod supervisor

Washington atty Spearman & Roberson Radio affiliate KSTP

Radio affiliate KSTP

KSTP-TV Translators: K71AM Olivia, Minn,
Renville County Television Corp., c/o Robert
G Johnson, K77AI Redwood Falls, Minn., Redwood Television Improvement Corp., c/o Otto
Smid, K72BA St. James, Minn., Watonwan Tv
Improvement Assn. c/o Everett Reiff; K75AR
Granite Falls, Minn., Minnesota Valley Tv Improvement Corp.

HAMILTON-LANDIS

& ASSOCIATES, Inc.
NATIONWIDE MEDIA BROKERS
WASHINGTON, D. C., CHICAGO, DALLAS,
SAN FRANCISCO

SELL MORE

RADIO & TELEVISION STATIONS
IN THE MIDWEST—NEAREST OFFICE IS1714 TRIBUNE TOWER, CHICAGO 11
DELAWARE 7-2754

*KTCA-TV (Sept 1957) ch. 2; power—100 kw visual, 50 kw aural; antenna height—620 feet above average terrain, 562 feet above ground. Address St Paul, zone 8 Phone Midway

5-5665
Licensee Twin City Area Educational Television Corp (original owner)
Color facilities local film, local slides.
Video tape Ampex.
Executives Loring M Staples, pres; Dr.
John C Schwarzwalder, gen mgr. Paul Owen, prog dir, Carole Murphy, film buver, Chris Donaldson, prom mgr, Wayne A Mayer, chief

John C Schwarzwalder, gen mgr. Paul Owen, prog dir, Carole Murphy, film buver, Chiis Donaldson, prom mgr, Wayne A Mayer, chief engr.

**KTCA-TV Translator: K73AI Redwood Falls, Minn Redwood Television Improvement Corp., c/o Otto Smid

**WCCO-TV (July 1, 1949) ch. 4, power—100 kw visual, 50 kw aural; antenna height—540 feet above average terrain, 601 feet above ground

Address: 50 South 9th St., zone 2, Minneapolis Phone: Federal 8-0552. TWX MP2 (sales), MP36 (programs)

Licensee Midwest Radio-Television Inc. (011ginal owner)

Ownership: Mid-Continent Radio-Television Inc, 53%, Minneapolis Star & Tribune Co (Cowles), 47% Mid-Continent is 50% owned by Northwest Publications Inc. (Ridder) and 50% by Minnesota Tribune Co For other interests see Cowles Stations and Ridder stations in "Group Oownership." Also see "Newspaper Ownership."

Network: CBS-TV (primary).


Rep: Peters, Griffin, Woodward Color facilities network, local live Highest hour rate: \$1,700.

Video tape: Ampex.

Executives: William J. McNally, chmn of board, Robert B. Ridder, pres; F. Van Konynenburg, exec vp & gen mgr, H. W. Dornseif, asst treas; Sherman K Headley, asst mgr; R. N. Ekstrum, sales mgr; Don R. Gillies, natl sales mgr; Robert A. Huelster, local sales mgr; Robert R. Hansen, merch dir; John M Sherman, dir of eng; Roger Gardner, prod mgr; Gwen Harvey, prog dir; Rollie Johnson, news, sports & public affairs dir; Arle Haeberle, dir of women's activities; Harry Seils, farm dir; Harry Jones, film dir; Tom Cousins, publicity & prom dir.

Washington atty: Fly, Shuebruk, Blume & Gaguine Radio affiliate: WCCO.

Gaguine Radio affiliate: WCCO.



DULUTH-SUPERIOR IS BOOMING!

It's the IRON ORE CAPITAL of the world! With the billion dollar development of taconite more activity than ever has brought new families — new towns and new payrolls to the immense mining areas served by Duluth-Superior.

GRAIN SHIPPING has skyrocketed with the opening of the St. Lawrence Seaway connecting world ports to the heart of America's Grain Belt.

TOURISTS...LUMBERING...OIL REFINING...FARMING...DAIRY-ING...these and many other activities have made this the NATION'S THIRD BUSI-EST PORT where foreign salt water ships and domestic lake carriers mingle in America's largest natural harbor. Now a Booming inland seaport...a market you can't afford to miss!

A Market you can't cover without Duluth - Superior Television!

Where the Prairie



...Distribution Center for 40 Million People!

DULUTH-SUPERIOR TELEVISION

MINNESOTA CONTINUED

WCCO-TV Translators: K76AO Olivia, Minn., Renville County Television Corp. c/o Robert G. Johnson; K70BB Redwood Falls, Minn., Redwood Television Improvement Corp. c/o Otto Smid; K75AP St. James, Minn., Watonwan Tv Improvement Assn., c/o Everett Reiff; K70BX, Windom, Minn., Windom Area Tv Inc., 737 11th St., Windom, Minn.

WTCN-TV (Sept. 1, 1953) ch. 11; power—316kw visual, 191kw aural; antenna height—470 feet above average terrain, 601 feet above ground.

470 feet above average terrain, 601 feet above ground.

Address: 2925 Dean Blvd, Minneapolis 16. Phone: Walnut 7-8881. TWX MP 994.

Licensee: Twin State Broadcasting Inc. (acquired station June 1, 1957).

Ownership: See Time Inc. stations in "Group Ownership." Also see "Newspaper Ownership." Network: ABC-TV (primary).

Rep: Katz Agency, Highest hour rate: \$1,200.

Video tape: Ampex.

Executives: Weston C. Pullen Jr., vp for broadcasting, Time Inc; Arthur Swift, mgr & dir of sales; Robert C. Fransen, sales mgr; Robert J. Reardon, regional sales mgr; John M. Baldwin, operations mgr; Robert H. Van Roo, prom mgr; Sheldon W. Peterson, news dir; Warren Fritze, chief engr.

Washington atty: Pierson, Ball & Dowd. Radio affiliate. WTCN.

WTCN-TV Translators: K82AH Olivia, Minn,

WTCN-TV Translators: K82AH Olivia, Minn, Renville County Television Corp. c/o Robert G. Johnson; K83AE Redwood Falls, Minn, Redwood Television Improvement Corp. c/o Otto Smid; K81AE St. James, Minn., Watonwan Tv Improvement Assn, c/o Everett Reiff; K81AG Granite Falls, Minn., Minnesota Valley Tv Improvement Corp

MONTEVIDEO, Chippewa County (ch. 19)

NEW ULM, Brown County (ch. 43-)

NORTHFIELD, Rice County (ch. 26)

OWATONNA, Steele County (ch. 45)

RED WING, Goodhue County (ch. 63-)

ROCHESTER, Olmstead County (ch. 10, 55-)

KROC-TV (July 1953) ch. 10; power—240 kw visual; antenna height—630 feet above average terrain, 575 feet above ground. Address: 100 First Ave. Bldg. Phone: Atlas 2-8665.

2-8665.

Licensee: Southern Minnesota Broadcasting Co. (original owner)
Ownership Mrs. G. P Gentling and family. Network: NBC-TV (primary).
Rep. Venard, Rintoul & McConnell.
Highest hour rate: \$350
Executives: Mrs. Gregory P. Gentling, pres; G. David Gentling, gen mgr; Willard Lampman, coml mgr & prom mgr, Donald Perry, prog dir & film buyer; Thomas Aaker, news dir, Robert Cross, chief engr
Washington atty: Loucks & Jansky.
Radio affiliate KROC.

ST. CLOUD, Stearns County (ch. 33)

ST. PAUL (See MINNEAPOLIS)

STILLWATER, Washington County (ch. 39-)

THIEF RIVER FALLS, Pennington County (ch. 15)

VIRGINIA, St. Louis County (ch. 26+)

WADENA, Wadena County (ch. 27+)

WILLMAR, Kandiyohi County (ch. 31+)

WINONA, Winona County (ch. 61)

WORTHINGTON, Nobles County (ch. 32)

MISSISSIPPI

*Non-commercial educational.

BILOXI, Harrison County (ch. 13+, *44+, 50-) WVMI-TV (not on air, granted Aug. 6, 1957; Examiner's ruling pending on petition to reinstate construction permit.) ch 13: power—66.1kw visual; antenna height—220 feet above average terrain; 237.6 feet above ground.

Permittee: Radio Assoc. Inc. (original owner)

owner).
Ownership: Odes E Robinson, 68.4%; James
H. McKee, 25.8%, and others. Mr. Robinson
owns 20% of WKOY Bluefield, W. Va. and
has a minority interest in WPTW Piqua, Ohio.
Washington atty: Barnes & Neilson.

BROOKHAVEN, Lincoln County (ch. 37+)

CANTON, Madison County (ch. 16)

CLARKSDALE, Coahoma County (ch. 32)

COLUMBIA, Marion County (ch. 35+)

PAGE A-60 • 1960 BROADCASTING YEARBOOK

COLUMBUS, Lowndes County (ch. 4-, 28-)

WCBI-TV (July 13, 1956) ch 4, power—20 kw visual, 10 kw aural; antenna height—460 feet above average terrain, 500 feet above

ground.

Address: Highway 12 N. Phone: Fairfax
8-5631. TWX 69.
Licensee. Birney Imes Jr. (original owner).
Ownership See Birney Imes Jr Stations in
"Group Ownership." Also see "Newspaper Ownership."
Network: ABC-TV (secondary), CBS-TV
(primary), NBC-TV (secondary),
Rep: Everett-McKinney; James S. Ayers
Inc. (South).
Highest hour rate: \$180.

Rep: Evereus-Assantian Rep: Evereus-Assantian Rep: Executives: Birney Imes Jr., pres; P. B. Hinman, prog dir & film buyer; W. W. Whitfield, asst mgr & coml mgr; Robert Williams, prod mgr; Barbara Moore, prom mgr, continuity & women's dir; Frank Scheffer, news dir; Tom McFerrin, chief engr.

Washington atty: Berge, Fox & Arent. Radio affiliate. WCBI.

CORINTH, Alcorn County (ch. 41)

GREENVILLE, Washington County (ch. 21-, 27)

GREENWOOD, Leflore County (ch. 6, 24+)

WABG-TV (October 1959) ch. 6; power—28.3 kw visual; antenna height—350 feet above average terrain, 387 feet above ground. Address: P. O. Box 414. Phone: Gladstone 3-4001.

Licensee: Greenwood Broadcasting Co. (orig-

Licensee: Greenwood Broadcasting Co. (original owner).

Ownership: See Cy N. Bahakel Stations in "Group Ownership"

Network: CBS-TV (primary).

Executives: Cy N. Bahakel, pres, Don Neil, coml mgr; Erlene Leach, program dir; Floyd C. Coulter, chief engr.

Washington atty Sam Miller.

Radio affiliate: WABG.

GRENADA, Grenada County (ch. 44)

GULFPORT, Harrison County (ch. 56-)

HATTIESBURG, Forrest County (ch. 17-) WDAM-TV (see Laurel, Miss.)

JACKSON, Hinds County (ch. 3+, 12+, *19+. 25—. 471

25—, 47)

WJTV (Jan. 1953) ch. 12; power—316 kw visual, 158 kw aural, antenna height—700 feet above average terrain, 666 feet above ground. Address P O Box 8187. Phone. Fleetwood 4-2521 TWX JN 598

Licensee Capitol Broadcasting Co. (acquired station July 1, 1955).

Ownership: Mississippi Publishers Corp. (Jackson Clarion Ledger and Daily News), 40%, Standard Life Insurance Co, 32.4%; L. M. Sepaugh, 13 8%; T. B. Lanford, 13.8%, (For Lanford interests see T. B. Lanford Stations in "Group Ownership." Also see "Newspaper Ownership")
Network: ABC-TV (secondary), CBS-TV (primary).

Ownership")
Network: ABC-TV (secondary), CBS-TV (primary).
Rep: Katz
Color facilities: network.
Highost hour rate: \$500.
Executives: L M Sepaugh, exec vp & gen mgr, Owens Alexander, station mgr, natl sales mgr & film buyer; Ken Parks, prog dir; Christine McMillan, prom mgr, Bob Neblett, news dir; C. A. Perkins, chief engr.
Washington atty. Kirkland, Ellis, Hodson, Chaffetz & Masters
Radio affiliate. WSLI.

WLBT (Dec. 28, 1953) ch. 3; power—100 kw visual, 50 kw aural; antenna height—680 feet above average terrain, 589 feet above ground.
(CP for antenna height—1,580 feet above average terrain, 1,529 feet above ground).
Address: P. O. Box 2171, zone 2. Phone: Fleetwood 2-2691. TWX JN 82.
Licensee: Lamar Life Broadcasting Co. (original owner).
Ownership: P. K. Lutken, 40%; W. Calvin Wells III, Maurice Thompson and Fred L. Beard, each 20%
Network: ABC-TV (secondary), NBC-TV (primary).

Network: ABC-TV (secondary), NBC-1v (primary).
Rep: Hollingbery.
Color facilities: network.
Highest hour rate \$450.
Executives: P. K. Lutken, pres; Fred L.
Beard, gen mgr; Frank Gentry, coml mgr;
Maurice Thompson, prog dir; Fred L. Beard, film buyer; Charles H. Allen, prom mgr; Richard R. Sanders, news dir; Robert R. Smathers, chief engr. Washington atty: Spearman & Roberson.
Radio affiliate: WJDX-AM-FM.

KOSCIUSKO, Attala County (ch. 52-)

LAUREL, Jones County (ch. 33—)

LAUREL, Jones County-PACHUTA, Clarke County (ch. 7)

WDAM-TV (1956) ch. 7; power—51.3kw visual, 25.7kw aural; antenna height 490 feet above average terrain, 500 feet above ground. P. O. Box 1649 Hattiesburg, Miss. Phone 4188 (Laurel), Juniper (Hattiesburg).

Licensee: South Mississippi Television Co. Ownership: William S. Smylle, 41 67%; Mrs. William S. Smylle, 33 34%; W. W. Smylle III, 25%.

Networks: NBC-TV (primary), ABC-TV (secondary).

Rep: Weed Television Corp.
Color facilities: network.
Highest hour rate: \$200.
Executives: William S. Smylie, pres; Marvin Reuben, vp, gen mgr & film buyer; Jerry Keith, coml mgr; Dave Waite, prog dir; Terry Emmons, merch & prom dir; Ray Curtis, news dir; C. C. Vogel, chief negr.
Washington atty: McKenna & Wilkinson.

LOUISVILLE, Winston County (ch. 46-)

McCOMB, Pike County (ch. 31-)

MERIDIAN, Lauderdale County (ch. 11-, 30-,

WCOC-TV (not on air, suspended operation but has not turned in construction permit) ch. 30.

but has not turned in construction of the ch. 30.
Address: c/o WCOC Meridian.
Permittee: Mississippi Broadcasting Co.
Ownership: D. W. Gavin and mother, 100%.
The Gavins also own weekles Clarke County
Tribune (Quitman, Miss) and Meridian Record. Also see "Newspaper Ownership."
Radio affiliate: WCOC.
REGION OF THE (Sept. 27, 1953) ch. 11; power—

WTOK-TV (Sept. 27, 1953) ch. 11; power—316kw visual, 162kw aural, antenna height—560 feet above average terrain, 315 feet above

ground.
Address: Southern Bldg. Phone: 48-31441.
TWX Merid 281.
Licensee: Southern Tv Corp. (original

Licensee: Southern Tv Corp. (original owner).
Ownership: Robert F. Wright, 25.5%; W. B. Crooks Jr., 16.5%; Thomas Y. Minniece, 8%; S. A. Rosenbaum, 11.5%; I. A. Rosenbaum, 11.5%; H. M Minniece, 6.5%; James B. Skewes, 6.5% (Meredith Star is part of James H. Skewes estate). See "Newspaper Ownership."
Network: ABC-TV (secondary), NBC-TV (secondary)

Network: ABC-TV (secondary), NBC-TV (secondary).
Rep. Headley-Reed.
Color facilities: network.
Executives: Robert F. Wright, pres, gen mgr & film buyer; W. B. Crooks Jr., vp., coml mgr; George Shannon, prod dir; Cecil Germany, prog mgr; Bob Holland, news dir; Joe Saxon, chief ener.

NATCHEZ, Adams County (ch. 29+)

PACHUTA (See LAUREL-PACHUTA)

PASCAGOULA, Jackson County (ch. 22)

PICAYUNE, Pearl River County (ch. 14-)

STARKVILLE, Oktibbeha County (ch. 34-)

STATE COLLEGE, Oktibbeha County (ch. *2+)

TUPELO, Lee County (ch. 9-, 38)

WTWV (March 18, 1957) ch. 9; power—27 2 kw visual, 13 6 kw aural; antenna height—509.2 feet above average terrain, 540 feet above ground.

ddress: P. O. Box 163. Phone: Vinewood

Address: P. O. Box 163. Phone: Vinewood 2-7620
Licensee WTWV Inc. (original owner).
Ownership: F. K. Spain, 60%; W. D. Spain, 20%; Perrin Purvis, 10%; and Mrs. M. H. Spain, 10%.
Network: NBC-TV (primary).
Rep. Masla
Color facilities: network.
Highest hour rate: \$200.
Executives: Frank K Spain, pres & gen mgr; Charles H. Hicks Jr., film buyer & coml mgr; William B. Landers, prog dir; Robert Parks, news dir; James Stembridge, operations supervisor.

Washington atty: Haley, Wollenberg &

UNIVERSITY, Lafayette County (ch. *20+)

VICKSBURG, Warren County (ch. 41+) WEST POINT, Clay County (ch. 56+)

YAZOO CITY, Yazoo County (ch. 49)

MISSOURI

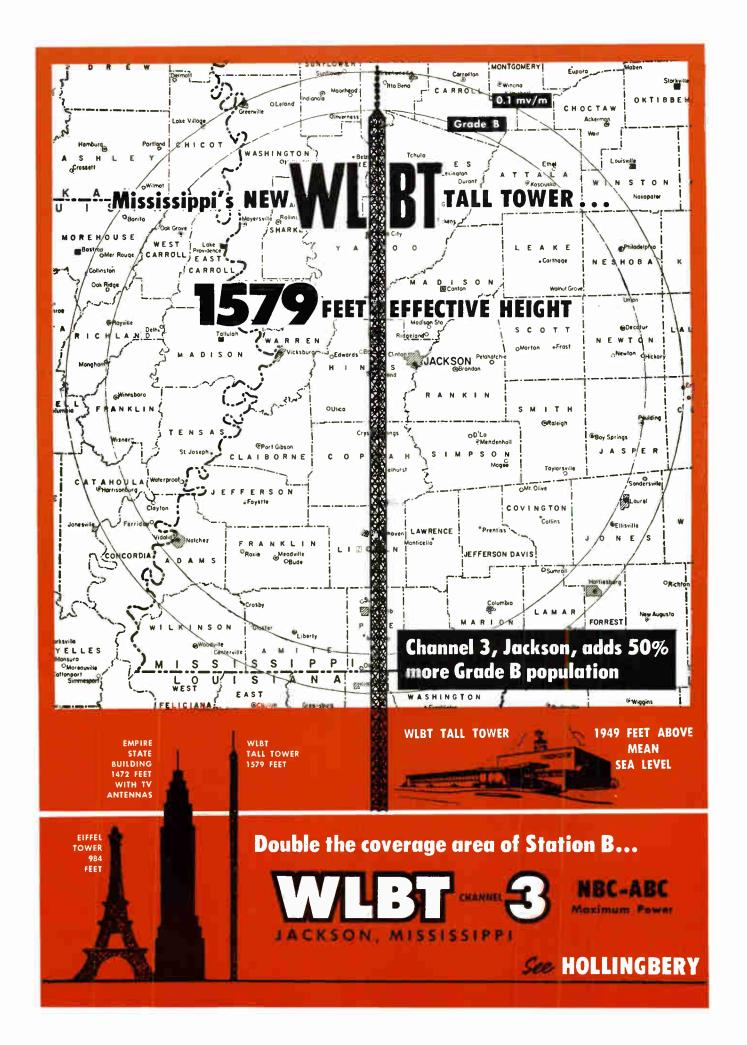
Non-commercial educational.

CAPE GIRARDEAU, Cape Girardeau County (ch. 12, 18+, 69)

KFVS-TV (Oct. 3, 1954) ch. 12; power—316 kw visual, 158 kw aural; antenna height—990 feet above average terrain, 892 feet above ground. (CP for antenna height—2,000 feet above average terrain, 1,677 feet above

above average terrain, 1,577 feet above ground).
Adress: 324 Broadway. Phone: Edgewater 5-5511. TWX Cape 968.
Licensee: Hirsch Broadcasting Co. (original

Licensee: Hirsch Broadcasting Co. (original owner).
Ownership: See Oscar C. Hirsch Stations in "Group Ownership."
Network: CBS-TV (primary).
Rep: Headley Reed Television.
Color facilities: network,
Highest hour rate: \$600.
Executives: Oscar C. Hirsch, pres & gen mgr; Robert O. Hirsch, television mgr; Donald T. McNeely, prog dir.
Washington atty: George O. Sutton.
Radio affiliate: KFVS.



MISSOURI CONTINUED

CARTHAGE, Jasper County (ch. 56--) CARUTHERSVILLE, Pemiscot County (ch. 27-) CHILLICOTHE, Livingston County (ch. 14-) CLINTON, Henry County (ch. 49-)

INTERESTED IN BUYING OR SELLING ONE OF THE 14 FM 81 AM 17 TV

STATIONS* OPERATING IN MISSOURI

CONTACT THE NEAREST OFFICE OF-HAMILTON-LANDIS

& Associates, Inc.-Nationwide Brokers THE NEAREST OFFICE TO MISSOURI IS-1714 Tribune Tower, Chicago-DElaware 7-2754 *As of August 1, 1960

COLUMBIA, Boone County (ch. 8+, 16+, 22-)

KOMU-TV (Dec. 21, 1953) ch. 8; power—251 kw visual, 126 kw aural; antenna height—790 feet above average terrain, 774 feet above

Address: Highway 63 S. Phone: Gibson 2-1122. TWX CLBA 597.
Licensee: U. of Missouri (original owner).
Network: ABC-TV (secondary), NBC-TV

Network: ABC-TV (secondary), NBC-TV (primary)
Rep: H-R Television
Highest hour rate \$330.
Executives: Glenn G Griswold, gen mgr & film buyer; John O. Conwell, comi mgr; Monte S. Gurwit, prog dir; Lois Todd, prom mgr, Philip E. Berk, news dir; William J. Reagan, chief engr.
Washington atty: Fisher, Wayland, Duvall & Southmayd.

FARMINGTON, Saint Francois County (ch. 52)

FESTUS, Jefferson County (ch. 25-)

FULTON, Callaway County (ch. 24+)

HANNIBAL, Marion County (ch. 7-, 27+)

KHQA-TV (Quincy, Ill.) (Sept. 23, 1953) ch. 7; power—269 kw visual; antenna height—890 feet above average terrain, 804 feet above

Address: WCU Bldg Phone Baldwin 2-6200. TWX QCY 7033.
License: Lee Broadcasting Inc. (original owner)

License: Lee Broadcasting Inc. (original owner).

Ownership: See "Newspaper Ownership" and Forward Group in "Group Ownership."

Network: ABC-TV (secondary), CBS-TV (primary)

Rep: Branham.
Color facilities: network.

Highest hour rate \$400

Executives: Lee P. Loomis, pres; Herbert R. Ohrt, exec vp; Walter J. Rothschild, gen mgr & natl sales mgr; Paul Millen & Wayne Cribb, asst natl sales mgrs; Robert W. Eickmeyer, admin asst; Tom Robey, prog mgr; Mrs. Jean Eager, film buyer, Gene Terry, news dir; J. E Gray, chief engr

Washington atty: Pierson, Ball & Dowd. Radio affiliate: WTAD-AM-FM Quincy, Ill

JEFFERSON CITY, Cole County (ch. 13, 33+)

JEFFERSON CITY, Cole County (ch. 13, 33+)

RCG-TV (Feb. 13, 1955) ch. 13; power—
214 kw visual; antenna height—1,010 feet
above average terrain, 929 feet above ground
Address: P O. Box 659. Phone. 6-6188. TWX
JFS CY MO 641

Licensee. Jefferson Television Co. (original
owner).

Ownership: Mrs. William H. Weldon, 82.5%;
Capital Broadcasting Co, 1413%. Capital
Broadcasting to 1413%. Capital
Broadcasting is licensee of KWOS Jefferson
City. See "Newspaper Ownership."

Network: ABC-TV (secondary), CBS-TV
(primary).

Network: ABC-TV (secondary), CBS-TV (primary),
Rep: Blair Television Assoc.
Highest hour rate. \$325.
Executives: William H. Weldon, pres; Mrs William H. Weldon, exec vp; Robert Blosser, gen mgr & film buyer, R. E. Maxwell, sales mgr; Edward J. Schuelein, chief engr.
Washington atty: Fisher, Wayland, Duvall & Southmayd

JOPLIN, Jasper County (ch. 12+, 30+)

KOAM-TV (see Pittsburg, Kan).

KODE-TV (Sept. 1954) ch. 12; power—219 kw visual; antenna height—680 feet above average terrain, 626 feet above ground. Address: 1928 W. 13th St. Phone Mayfair 3-7260. TWX JO 8255.

PAGE A-62 • 1960 BROADCASTING YEARBOOK

Licensee: WSTV Inc. (acquired station Dec. 1956).

Ownership: See Friendly Group Stations in "Group Ownership"
Network: CBS-TV (primary), ABC-TV (sec-

ondary)
Rep: Avery-Knodel; Jack Hetherington (St.

Rep: Avery-Ringer,
Louis).

Color facilities network
Highest hour rate \$300
Executives. Jack Berkman, pres; D. T.
Knight, gen mgr & film buyer; William R.
Hirshey, coml mgr; Ron Robson, prog dir,
William Harned, prom mgr; Ken Crowe, news
dir, Jack Langford, chief engr.
Washington atty: Kirkland, Fleming, Green,
Martin & Ellis
Radio affiliate: KODE

KANSAS CITY, Jackson County (ch. 4, 5+, 9+, *19+, 25+, 65)

KCMO-TV (Sept. 27, 1953) ch. 5, power—100 kw visual, 60 kw aural; antenna height—1,130 feet above average terrain, 1,042 feet above

feet above average terrain, 1,042 feet above ground.

Address 125 E 31st St., Zone 8 Phone: Jefferson 1-6789. TWX KC-165.

Licensee: Mcredith Broadcasting Co. (acquired station Oct. 12, 1953).

Ownership: See Meredith Pub. Co. Stations in "Group Ownership." Also see "Newspaper Ownership."

Network: CBS-TV (primary).

Rep Katz
Color facilities: network, local film, local live, local slides.

Highest hour rate \$1,400
Video tape Ampex (2)
Executives Payson Hall, pres; E K Hartenbower, vp & gen mgr; Sid Tremble, station & comil mgr; Ken Heady, prog dir; T. R Thompson, film buyer, F C. Strawn, prom mgr, Jim Monroe, news dir, Karl Troeglen, chief engr.

Washington atty: Haley, Wollenberg & Bader.
Radio affiliate. KCMO-AM-FM.

KMBC-TV (Aug. 1, 1953) ch. 9; power—316

KMBC-TV (Aug. 1, 1953) ch. 9; power—316 kw visual, 158 kw aural; antenna height—1,071 feet above average terrain, 1,023 feet above ground

feet above average terrain, 1,023 feet above ground
Address 11th & Central Sts., Zone 5 Phone:
Harrison 1-2650 TWX KC 181
Licensee Cook Broadcasting Co. (acquired station June 14, 1954).
Ownership See Cook Broadcasting Stations in "Group Ownership"
Network. ABC-TV (primary)
Rep. Peters, Griffin, Woodward
Color facilities network.
Highest hour rate \$1,300.
Video tape Ampex (2)
Executives. Donald D. Davis, pres; John T.
Schilling, exec vp & gen mgr, George J. Higgins, vp & natl sales mgr; Mori Greiner, station mgr & film buyer, Ed Dennis, vp & local sales mgr, Joe Redmond, prom mgr, Claude Dorsey, news dir, Henry Goldenberg, chief engr.
Washington atty. Dow, Lohnes & Albertson.
Radio affiliate KMBC-KFRM (FM)
WDAF-TV (Oct. 16, 1949) ch. 4; power—100

WDAF-TV (Oct. 16, 1949) ch. 4; power—100 kw visual, 50kw aural; antenna height—750 feet above average teriain, 724 feet above ground.

ground.

Address Signal Hill, zone 8. Phone: Plaza 3-4567. TWX KC 259
Licensee Transcontinent Tv Corp. (acquired station Aug 18, 1960).
Ownership: See Transcontinent Tv Stations in "Group Ownership."
Network NBC-TV
Rep Harrington, Righter & Parsons.
Highest hour rate \$1,400.
Color facilities. network, local film, local slides

Color facilities. network, local film, local shides
Video tape: Ampex.
Executives David C Moore, pres; William
A. Bates, gen mgr; Jay Barrington, administrative asst & film buyer, E Manne Russo, gen sales mgr, Ro Grignon, asst to tv sales mgr (local sales); Bob Wormington, program dir; Jud Woods, promotion mgr. Walt Bodine, news dir, James Schmidt, chief engr
Washington atty Covington & Burling, Radio affiliate. WDAF-AM-FM.

*NEW (granted March 1960, target date not announced) ch. 19, power—17 8kw visual; antenna height—510 feet above average terrain, 475 feet above ground
Address 9th & Locust.
Permittee The School District of Kansas City.

KENNETT, Dunklin County (ch. 21)

KIRKSVILLE, Adair County (ch. 3-, 18)

KTVO (Ottumwa, Iowa) (Nov. 21, 1955) ch. 3, power—100 kw visual, 50 kw aural, antenna height—1,080 feet above average terrain, 1,101 feet above ground.

Address 211 E. 2nd St, Ottumwa, Iowa Phone Murray 2-4535 TWX 463

Licensee KTVO Television Inc. (original owner).

Licensee KTVU Television Inc. (original owner).

Ownership: James J. Conroy, 66%%; Raymond E. Russell, 33%%.

Network CBS-TV (primary), ABC-TV (secondary), NBC-TV (secondary).

Rep Hollingbery
Color facilities: network
Highest hour rate \$300.
Executives James J. Conroy, pres & gen mgr; William Lloyd King, coml mgr; Jim Frost, prog dir; Glen Proeschold, film buyer; Albert Cunningham, prom mgr, Haiold Oyler, news dir; A. E. Mulder, chief engr.

Washington atty: Fisher, Wayland, Duvall & Southmayd.

LEBANON, Laclede County (ch. 23)

MARSHALL, Saline County (ch. 40+)

MARYVILLE, Nodaway County (ch. 26)

MEXICO, Audrain County (ch. 45)

MOBERLY, Randolph County (ch. 35+)

MONETT, Barry County (ch. 14)

NEVADA, Vernon County (ch. 18-)

POPLAR BLUFF, Butler County (ch. 15+)

ROLLA, Phelps County (ch. 46)

ST. JOSEPH, Buchanan County (ch. 2-, 30-, *36)

KFEQ-TV (Sept 27, 1953) ch. 2, power—100 kw visual, 50 kw aural, antenna height—810 feet above average terrain, 750 feet above

feet above average terrain, 750 feet above ground
Address: 40th & Faraon Sts. Phone: Adams
3-2528 TWX ZJ 8396
Licensee: KFEQ Broadcasting Co (acquired station Oct 1957) Sale to Connie B Gay, pending FCC approval
Ownership: Jesse D. Fine, 30%; Oscar K. Fine, 30%; Isadore Fine, 20%; Eugene P. Fine, 125%; Theodore M. Nelson, 5%; Marvin S. Cohen, 25% Mr. Nelson also has interests in WILO Frankfort, Ind and WOHP Bellefontaine, Ohio All the above also own KLIK Jefferson City, Mo
Network CBS-TV (primary), ABC-TV (secondary).
Rep. Blair Television Assoc.
Highest hou late \$500
Executives: Jesse D Fine, pres; Theodore M. Nelson, vp & gen mgr, E Carleton Schirmer, coml mgr, Gene Milsteen, Prog dir, Frank Smith, news dil John Carroll, chief engr.
Washington atti Fly, Shuebruk, Blume & Radio affiliate KFEQ.

Gaguine Radio affiliate KFEQ.

ST. LOUIS (Independent City) (ch. 2, 4-, 5-, *9, II—, 30, 42+)

*KETC (Sept 20, 1954) ch 9, power—27.5 kw visual, antenna height—600 feet above average terrain, 637 feet above ground.
Address 6996 Milbrook Blvd., zone 30 Phone: Volunteer 3-0995
Licensee St Louis Educational Television Commission
Video tape: Ampex.

KMOX-TV (July 8, 1954) ch. 4; power—100 kw visual, 50 kw aural, antenna height—1,110 feet above average terrain, 1,214 feet above ground

feet above average terrain, 1,214 feet above ground
Address 1215 Cole Strect, Zone 6 Phone.
Main 1-9100 TWX SL 281
Licensee Columbia Broadcasting System Inc
(acquired station March 16, 1958).
Ownership: See CBS Owned Stations in
"Group Ownership"
Network CBS-TV (primary).
Rep CBS Television Spot Sales
Color facilities network
Highest hour rate \$1900
Video tape Ampex (2)
Executives Di Frank Stanton, pres, CBS
Inc, Merle S Jones, pres, CBS Television Stations Div, Gene Wilkey, vp & gen mgi, KMOX-TV, Ed Hoerner, admin asst; Chailes McAbee,
gen sales mgr, Don Markley; prog mgr & film
buyer, Fred S Hevwood, dir, information services, Judd Choler, sales prom mgr; Spencer
Allen, news dii, Harry Harvey, technical operations dir, Paiker Wheatley, public affairs dir.
Atty: Rosenman, Goldmark, Colin, Kaye
(New York),
Radio affiliate KMOX.

KPLB-TV (April 28, 1959) ch 11; power—
156 kw visual 155 km average.

RADIO ARMINIATE KMOX.

KPLB-TV (April 28, 1959) ch 11; power—
316 kw visual, 158 kw aural; antenna height—
1,007 feet above average terrain, 1,214 feet above ground
Address: 4935 Lindell Blvd., zone 8. Phone:
Forest 7-7211 TWX SL 1171
Licensee. 220 Television Inc. (original owner)

Licensee. 220 Tclevision Inc. (original owner)
Ownership: 220 N Kingshighway Inc., 100%.
Rep Peters, Griffin, Woodward.
Highest hourly late \$1,000.
Video tape Ampex (2)
Executives Haiold Koplar, pies; James Goldsmith, coml mgr, Elaine Phillips, prog dir; James Annians, film buyer, Arthur Eisenstat, prom mgr, Kenneth Dawst, news dir, Kenneth Hildenbrand, chief engr
Washington atty Koteen & Burt.

KSD-TV (Feb 8, 1947) ch. 5; power—100 kw visual, 60 3 kw aural, antenna height—1,090 feet above avelage terrain, 1,159 feet above ground

feet above average terrain, 1,159 feet above ground
Address: 1111 Olive St., Zone 1. Phone: Main 1-1111 TWX SL 480
Licensee. Pulitzer Pub. Co. (original owner). Ownership: See "Newspaper Ownership." Network NBC-TV (primary).
Rep NBC Spot Sales
Color facilities network, local film, local slides.
Highest hour rate \$1,750.
Video tape: Ampex (2)
Executives Joseph Pulitzer Jr.; pres; Harold Grams, gen mgr, Guy E Yeldell, coml mgr; Keith Gunther, film buyer & prog dir; Fred J. Mueller, prom mgr, Austin Bridgman, news dir, J. E. Risk, chief engr
Washington aity. Segal & Marmet.
Radio affiliate KSD.

when you think of remembe EA POTENTIAL

From the
TALL TOWER
at
Broadcasting
House



Because KCMO Radio and TV cover the ENTIRE area . . . 2,320,499 people . . . blanketing this entire 200-mile-wide market

Reaching 616,940 TV homes¹ and 800,070 radio homes², KCMO-TV and KCMO-Radio command maximum audience loyalty . . . maximum selling power.

No wonder that when the millions of consumers in our **Area Potential** think of buying . . . think of pleasure . . . think of marketing, they naturally think of **K**ansas **City**, **MO**.

1-NCS #3

2-NCS #2

Kansas Gity M® TV-Radio-FM

E. K. HARTENBOWER, V. P. and Gen Mgr., R.W. EVANS, Radio Sta. Mgr., SID TREMBLE, TV Sta. Mgr.

Represented Nationally by Katz Agency

A Meredith Station Affiliated with "Better Homes and Gardens" and "Successful Farming" Magazines.

MISSOURI CONTINUED

RTVI (Aug. 1953) ch. 2; power—100 kw visual, 50 kw aural; antenna height—1,090 feet above average terrain, 1,048 7 feet above ground.

Address 5915 Berthold Ave., Zone 10. Phone. Mission 7-3600. TWX SL 410.

Licensee Signal Hill Telecasting Corp (original owner).

Ownership: Paul E. Peltason and Harry Tenenbaum, each 33.66%; Central Broadcasting Corp. (Newhouse Stations), 22.71%. For Newhouse interests see Newhouse Stations in "Group Ownership" Also see "Newspaper Ownership"

"Group Ownership" Also see "Newspaper ownership"
Network' ABC-TV (primary).
Rep Blair-tv.
Highest hour rate \$1,400.
Video tape Ampex.
Executives Harry Tenenbaum, pres; Paul E
Peltason, exec. vp. J. J. Bernard, vp & gen mgr.
Fran Hunt, operations mgr & film buyer, Fred
Buschmeyer Jr, prog dir; Don B Curran, prom
mgr; Jim Brady, news dir; Richard J Trompeter, chief engr.
Washington atty: Sher, Oppenheimer & Harris.

SEDALIA, Pettis County (ch. 6—, 28+)

RMOS-TV (July 6, 1954) ch. 6; power—16 2
kw visual, 8 4 kw aural; antenna height—360
feet above average terrain, 321 feet above
ground.

Address: 2100 W. Broadway. Phone: Taylor
6-1651

Licensee Cook Broadcasting Co. (acquired
station Jan 1959)

Ownership See Cook Broadcasting Co. Stations in "Group Ownership."

Network ABC-TV** (primary).

Rep Bob Dore Assoc.
Color facilities; network.
Highest hour rate \$150

Executives. Don Davis, pres; John Garner,
gen mgr & film buyer, Harry W. Trotman,
coml mgr; Don Collins, news dir; Bob Klein,
chief engr

Washington atty: Dow, Lohnes & Albertson.

SIKESTON, Scott County (ch. 37)

SPRINGFIELD, Greene County (ch. 3+, 10, *26+,

**KTTS-TV (March 14, 1953) ch. 10; power—240 kw visual; antenna height—710 feet above average terrain, 664 feet above ground Address: P O. Box 1716. Phone: University 2-7474 TWX SO 8581

Licensee: Independent Broadcasting Co (original owner)

Licensee: Independent Broadcasting Co (original owner)
Ownership: J. H. G. Cooper votes over 90% of stock and individually, and with sons has a 69% stock interest.
Network CBS-TV (primary).
Rep Weed Tv.
Color facilities network.
Highest hour rate \$350.
Executives J. H. G. Cooper, pres; G. Pearson Ward, gen mgr & film buyer; Jack Lloyd, sales mgr. Kevin McAndrews, prog dir; E. P. Thomas, prom mgr; Bill Bowers, news dir; W. F. Curry, chief engr.
Washington atty: Dempsey & Koplovitz.
Radio affiliate KTTS-AM-FM.

KYTV (Oct 1, 1953) ch. 3; power—100 kw visual, 50 kw aural, antenna height—520 feet above average terrain, 550 feet above ground Address: 999 W. Sunshine. Phone: University 6-2766 TWX SO 8560
Licensee: Springfield Television Inc. (original owner).
Ownership: Springfield Newspapers Inc. (T. W. Duvail, president, Tams Bixby Jr., vice president), 49.6%; Lester L. Cox, 2496%, and others. Mr Bixby also owns 40% of KBIX Muskogee, Okla (Muskogee Phoenix and Times Democrat.) Also see "Newspaper Ownership."
Network: NBC-TV (primary), ABC-TV (secondary).
Rep: Hollingbery; Eugene F. Gray Co. (Oma-

Network: NBC-TV (primary), ABC-TV (secondary).

Rep: Hollingbery; Eugene F. Gray Co. (Omaha, Kansas City, St. Louis).

Color facilities. network.
Highest hour rate \$375.
Video tape: Ampex.
Executives: Lester L. Cox, pres; Ralph E. Stufflebam, co-mgr & coml mgr; Carl Fox, comgr, prog mgr & film buyer; Fred Rains, prog dir; Jerri Owens, prom mgr; Don Sylvester, news dir; Forest Chumbley, film dir; E. Dennis White, chief engr.

Washington atty: Fisher, Wayland, Duvall & Southmayd.

WEST PLAINS, Howell County (ch. 20-)

MONTANA

*Non-commercial educational.

ANACONDA, Deer Lodge County (ch. 2+)

BILLINGS, Yellowstone County (ch. 2, 8, *11) KGHL-TV (March 15, 1958) ch. 8; power—316 kw visual, 158 kw aural, antenna height—

PAGE A-64 • 1960 BROADCASTING YEARBOOK

750 feet above average terrain, 531 feet above

750 feet above average terrain, 531 feet above ground.

Address. P. O. Box 2512. Phone Alpine 2-4676. TWX FG.
Licensee: Midland Empire Broadcasting Company (original owner).

Ownership P. N. Fortin, 50%; Warren J. Hancock, 25%; Kenneth L. Hancock, 25%.

Network NBC-TV (primarv).

Rep Devney-O'Connell; John Burr (Seattle); John McGuire (Denver).

Color facilities network.

Highest hour rate \$250.

Executives P. N. Fortin, pres; J. L. Robinson, gen mgr & prom mgr; Robert McCann, coml mgr; Gertrude Kilchi, prog dir; Sid Cohen, film buyer, Dean Jansma, studio chief engr.

Washington atty. Hogan & Hartson.

Radio affiliate. KGHL.

KOOK-TV (Nov. 9. 1953) ch. 2; power-100

KOOK-TV (Nov. 9, 1953) ch. 2; power--100 kw visual, 50 kw aural; antenna height--670 feet above average terrain, 383 feet above

address P. O Box 2557. Phone Alpine 2-5611 TWX BL 488. Licensee Montana Network (original owner). Ownership. Joseph S. Sample, 99 72% and

others Network: CBS-TV (primary), ABC-TV (sec-

Network: CBS-TV (primary), ABC-TV (secondary).

Rep Hollingbery; Art Moore & Assoc. (Seattle & Portland)

Highest hour rate \$250

Executives. Joseph S. Sample, pres & gen mgr, John H Conner, coml mgr, Edmund Peiss, prog dir; TV Stations Inc, film buyer; Betty Kelly, prom mgr; Clifford E. Ewing, news dir, Grant French, chief engr
Washington atty: John H. Midlen.

Radio affiliate. KOOK

BOZEMAN, Gallatin County (ch. *9, 22-)

BUTTE, Silver Bow County (ch. 4, 6+, *7-, !5+)

KOPR-TV (not on air; granted Sept. 11, 1957; target date unknown) ch. 6; power—53 lkw visual, 28 8kw aural; antenna height—2,913 feet above average terrain, 142 feet above ground. Address: Finlen Hotel. Phone. 6546. Licensee Copper Broadcasting Co. (original owner)

Licensee: Copper Broadcasting Co. (original owner)
Ownership See Glasmann Stations in "Group Ownership." Also see "Newspaper Ownership."
Executives George C. Hatch, pres.
Washington atty: Haley, Wollenberg & Bader.
Radio affiliate: KOPR.

KXLF-TV (Aug. 14, 1953) ch. 4; power—60 3 kw visual, 32.5kw aural; antenna height—1.890 feet above average terrain, 202 feet above

round Address: Box 1956, Phone 2-9111. Licensee. Television Montana (original own-

er).
Ownership See Z Net stations in "Group

Ownership See Z Net stations in Group, Ownership "Network CBS-TV (primary); ABC-TV (secondary), NBC-TV (secondary), NBC-TV (secondary), Rep Hollingbery.
Highest hour rate 250.
Executives E. B. Craney, pres; Jim Manning, station mgr; Arne Anzjon, coml mgr; Paul Simistez, prog dir & news dir, Vern Totten, chief engr
Washington atty: Wheeler & Wheeler & Fanney Litvin

ney Litvin Radio affiliate: KXLF.

CUT BANK, Glacier County (ch. 20+)

DEER LODGE, Powell County (ch. 25+)

DILLON, Beaverhead County (ch. 20)

GLASGOW, Valley County (ch. 16)

GLENDIVE, Dawson County (ch. 5+, 18-)

KXGN-TV (Nov. 1, 1957) ch. 5, power—5 kw visual, 2.49 kw aural; antenna height—90 feet below average terrain, 125 feet above ground. Address: P. O. Box 200. Phone: Empire 5-3377

Licensee: Glendive Broadcasting Corp. (original extraction)

Licensee' Glendive Broadcasting Corp. (original owner).

Ownership: Lewis Moore (theatre interests) and family, 100%.

Network' CBS-TV (Extended Market Plan).
Highest hour rate. \$125.
Executives' Lewis W. Moore, pres & film buyer; Daniel C. Palen, gen mgr & news dir; Adeline Schmidt, prog dir; Raymond Nicklay, prom mgr, Bart Rockwell, sports sales dir; Donald J Powers, chief engr.

Washington atty: Harry J. Daly.
Radio affiliate: KXGN.

GREAT FALLS, Cascade County (ch. 3+, 5+,

KFBB-TV (March 21, 1954) ch. 5; power---25 1 kw visual, 12 6 kw aural, antenna height---240 feet above average terrain, 440 feet above

Address P O. Box 1139. Phone: Glendale 3-4377 TWX GF 7024 Licensee: KFBB Broadcasting Inc. (acquired station Jan. 27, 1960).

Ownership: David E. Bright, 55%; Daniel T. O'Shea, 25%; Ernest Scanlon, 20%.
Network: ABC-TV (primary), CBS-TV (primary), NBC-TV (primary).
Reps: Hollingbery; Art Moore (Northwest).
Highest hour rate \$250
Executives. J. P. Wilkins, pres & gen mgr;
W. C. Blanchette, coml mgr & film buyer; Joe
Wilkins Jr., prog dir & news dir, A J. Lopuch, chief engr.
Washington atty. Wheeler & Whooler

Washington atty. Wheeler & Wheeler. Radio affiliate KFBB.

KFBB-TV Translators: K73AC, K82AB Havre, Mont Hill County Tv Club c/o Pearl Garceau, 805 Third St., Havre, Mont.; K72AM Shelby, Mont, Shelby Tv Club Inc., c/o Fred Pransmith, 234 Main St., Shelby, Mont.

KRTV (Oct. 5, 1958) ch 3, power—0.6 kw visual, 03 kw aural, antenna height—230 feet above average teriain, 138 feet above ground. Address P. O. Box 1453. Phone: Glendale 3-2133.

3-2133.

Licensee: Snyder & Assoc (original owner).
Ownership Dan Snyder, 53.40%; Forrest
Arthur, 13 09%; eleven minor stockholders.
Network NBC-TV (primary).
Rep Forjoe-Tv
Highest hour rate \$200
Executives Dan Snyder, pres, gen mgr, coml
mgr & film buyer, Don Bradley, asst mgr, prog
dir & prom mgr, Jesse Waymire, chief engr.
Washington atty: Dow, Lohnes & Albertson.

HAMILTON, Ravalli County (ch. 17+)

HARDIN, Big Horn County (ch. 4+)

HAVRE, Hill County (ch. 9+, 11+)

HELENA, Lewis and Clark County (ch. 10+, 12)

KXLJ-TV (Jan. 1, 1958) ch. 12; power—975w visual, 485w aural; antenna height—370 feet below average terrain, 97 feet above ground. Address: Box 797. Phone: Hickory 2-6620. Licensee: Capital City Television Inc. (original owner).

Ownership: See Z Net Stations in "Group Ownership."

Satellite of KXLF-TV Butte, Mont. Radio affiliate KXLJ.

KALISPELL, Flathead County (ch. 9—)

KULR (not on air, suspended operation but has not turned in license) ch. 9.

Address: P. O. Box 439.
Licensee: KGEZ-TV Inc. (original owner).
Ownership: Frank Reardon, 58 30%; Northwest Video Inc. 31.9%; Copper City Radio Co., 9 9% Copper City Radio is the licensee of KBOW Butte, Mont. (owned 89% by Frank Reardon). Northwest Video Inc. operates catv system in Kalispell.

Radio affiliate: KGEZ

Radio affiliate: KGEZ.

LAUREL, Yellowstone County (ch. 14+)

LEWISTOWN, Fergus County (ch. 13)

LIVINGSTON, Park County (ch. 16-)

MILES CITY, Custer County (ch. 3-, *6, 10)

MISSOULA, Missoula County (ch. 8-, *11-, 13-, 21+)

KMSO-TV (July 1, 1954) ch 13; power—191 kw visual, 95.5kw aural; antenna height—2,030 feet above average terrain, 277.5 feet above ground.

Leet above average terrain, 277.5 feet above ground.

Address: Box 1470 Phone: Lincoln 9-4169. Licensee Mosby's Inc. (original owners). Ownership: A J Mosby and family. Network: ABC-TV (secondary), CBS-TV (primary), NBC-TV (secondary).

Rep Forjoe Tv Inc. Highest hour rate. \$250. Color facilities: network. Executives: A. J. Mosby, pres, gen mgr & film buyer; Hugh Bader, local sales mgr; Vi Thomson, prog dir, Don Hayes, natl sales & prom mgr; Gene Minchell, news dir; Sid Tompkins, chief engr.

Washington atty: Fisher, Wayland, Duvall & Southmayd

POLSON, Lake County (ch. 18)

RED LODGE, Carbon County (ch. 18+)

SHELBY, Toole County (ch. 14---)

SIDNEY, Richland County (ch. 14)

WHITEFISH, Flathead County (ch. 16+)

WOLF POINT, Roosevelt County (ch. 20-)
















in St. Louis









NEBRASKA

Non-commercial educational

ALLIANCE, Box Butte County (ch. 13-, 21)

BEATRICE, Gage County (ch. 40)

BROKEN BOW, Custer County (ch. 14-)

COLUMBUS, Platte County (ch. 49+)

FAIRBURY, Jefferson County (ch. 35)

FALLS CITY, Richardson County (ch. 38)

FREMONT, Dodge County (ch. 52)

GRAND ISLAND, Hall County (ch. 11-, 21+) **KGIN-TV** (granted April 13, 1960; not on air, target date unknown) ch 11, power—275 kw visual, antenna height—200 feet above average terrain, 231 feet above ground Permittee Electron Corp.

HASTINGS, Adams County (ch. 5-, 27-)

KHAS-TV (Jan. 1, 1956) ch. 5, power—100 kw visual, 50 kw aural, antenna height—730 feet above average terrain, 767 feet above

Address: P O Box 476. Phone 3-1321 TWX 8-2063.
Licensee Nebiaska Television Corp (original owner)

inal owner)
Ownership' Seaton Pub Co, 517% J M
Donald Jr., 355%; Morris-Quirk Grain Corp
355%; D. H Meves, 4.15%, and approximately
50 others For Seaton holdings, see Seaton
Stations in "Group Ownership." Also see
"Newspaper Ownership"
Network NBC-TV (primary), ABC-TV (sec-

HAY SPRINGS, Sheridan County (ch. 4+)

KDUH-TV (March 5 1958) ch 4, power—100 kw visual, 50 kw aural, antenna height—650 feet above average terrain, 585 feet above ground
Address P O Box 64, Chadionm, Neb Phone Milrose 8-2741
Licensee Duhamel Enterprises Inc. (original owner)

owner)
Ownership See Duhamel Enterprises Stations in "Groun Ownership"
Network CBS-TV (primary), ABC-TV (secondary)
Rep Headley-Reed
Highest hour rate \$100
Executives Helen S Duhamel, pies, John E, Ludwig, gen mgr, Owen Lyon, prog dir & news dir, Robert W Clark, chief engr

HAYES CENTER, Hayes County (ch. 6)

KHPL-TV (Feb. 9, 1956) ch 6, power—100 kw visual, antenna height—710 fect above average terrain, 583 feet above ground Address: 414 East Ave, Holdrege, Neb Licensee Bi-States Co. (original owner). Ownership See Bi-States Stations in "Group Ownership"
Note KHPL-TV operates as satellite of KHOL-TV Kearney, Neb.

HOLDREGE

KHOL-TV (See Kearney)

KEARNEY, Buffalo County (ch. 13, 19)

KHOL-TV (Dec. 24, 1953) ch 13, power—204 w visual, 102 kw aural, antenna height—550 eet above average terrain, 581 feet above

Address 414 East Ave, Holdrege, Neb Phone Wyman 5-5952 TWX AXTELL 8220 Licensee Bi-States Co (original owner) Ownership. See Bi-States Stations in "Group

Ownership. See Bi-States Stations in Group Ownership."
Network CBS-TV (primary), ABC-TV (secondary) ABC-TV (primary) after Feb 1, 1961 Rep Meeker, Soderlund Co (Omaha).
Color facilities network Highest hour rate \$350 Executives Dr. F. Wayne Brewster, pres Harold J Hamilton, gen mgr, Jack Gilbert, station mgr & film buyer; Ed Strassburger, traffic & office mgr Paul Freygang sales mgr, Tom Nuss, prom mgr, Art Eckdahl, news dir, W. M "Dixie" Greely, dir of engineering, Robert Letterle, chief engi, Jerry Granger, sports dir.

dir.
Washington atty. Fisher, Wayland, Duvall &
Southmayd
Radio affiliate. KHOL-FM

LEXINGTON, Dawson County (ch. 23-)

PAGE A-66 • 1960 BROADCASTING YEARBOOK

LINCOLN, Lancaster County (ch. 10+, *12-, 18+, 24

ROLN-TV (Feb 10, 1953) ch 10, power—316 kw visual, 158 kw aural, antenna height—1,000 feet above average teriain, 999 feet above ground

1,000 feet above average terrain, 999 feet above ground
Address: 40th & W. Sts, Zone 4 Phone Ingersoll 6-2367 TWX LI 8134
Licensee Fetzer Broadcasting Co (acquired station Aug 1953)
Ownership: See John E. Fetzer Stations in "Group Ownership"
Network CBS-TV (primary), ABC-TV (secondary)
Rep Avery-Knodel
Highest hour rate \$500
Executives John E Fetzer, pies, A James Ebel, vp & gen mgr, Duane Holman sales mgr, Robert L Johnson prog dir & film buyer, Ken Johnson, prom dir, Byron Krasne, news dir, Ray Taylor, chief engr
Washington atty Dow, Lohnes & Albertson
**KUON-TV (Nov 1, 1954) ch *12; power—26 3kw visual, 13 2kw aural; antenna height—360 feet above a velage terrain, 403 feet above ground.

ground.

ground.
Address: U. of Nebraska, zone 8. Phone 2-7631, Ext 3275.
Video tape: Ampex
Licensee U. of Nebraska (original owner)
Executives Dr Clifford M. Hardin, chan cellor, U. of Nebraska; Jack G. McBride, dir of tv and gen mgr, Robert W. Schlater, piogram dir, Wm Boyd Rooney Jr, film buyer, Elizabeth M. Meisinger, promotion mgr, Adolph R. Dvotak, chief engr
Washington atty: Dow, Lohnes & Albertson

McCOOK, Red Willow County (ch. 8-, 17)

McCOOK, Red Willow County (ch. 8—, 17)

ROMC (Oct 16, 1959) ch 8, power—100 8 kw visual, 50 43 kw aural, antenna height—710 feet above average terrain, 677 feet above ground
Address P O. Box 182, Great Bend, Kan Licensee Cential Kansas Tv Co (original owner)

Ownership See Tri Circle Tv Stations in "Group Ownership"

Vote KOMC operates as satellite of and sold in conjunction with KCKT (TV) Great Bend.

NEBRASKA CITY, Otoe County (ch. 50)



NORFOLK, Morrill County (ch. 33+)

NORTH PLATTE, Lincoln County (ch. 2-, 9+)

KNOP-TV (Dec 15, 1958) ch 2, power—259 kw visual, 13 kw aural antenna height—630 feet above average terrain, 609 feet above

Address P O Box 756 Phone Lenox 2-2222 Licensee Fetzer Broadcasting Co (acquired station Aug 1953).

Ownership Rush C Clarke, Orvil E Kuhlman, George H Larkin, H L Clarke Jr, York Hinman, J. L Keenan, Lloyd Grifflin, Hariy E. Wells and Racheal Shrake, each 3.9%; Edwin and Estelle Burnham cach 469%, and others. Network NBC-TV (primary). Rep Bob Doie Assoc Color facilities network Highest hour rate \$150 Executives York Hinman, pres, Bill Wood, mgr, coml mgr & film buyer, Bob Van Neste, prog dir, Gene Larsen, news dir, John Seide, chief engr

Washington aty Rhyne & Rhyne

OMAHA, Douglas County (ch. 3, 6+, 7, *16, 22,

KETV (Sept 17, 1957) ch 7, power—316 kw visual 158 kw aural, antenna height—630 feet above average terrain, 585 feet above ground Addiess 27th & Douglas Sts, Zone 31 Phone Harney 7777. TWX OMA 154 Licensee Herald Corp (Original owner) Owncrship World Pub. Corp (Omaha World-Herald), 100% Also see "Newspaper Ownership.

Shin

Network ABC-TV (pilmary)
Rep H-R Television
Color facilities network
Highest hour rate \$900
Executives Ben H Cowdery, pres Eugene S
Thomas, vp, gen mgr & film buyer, Robert O
Paxson, sales mgr, Ken James, prog dir, Robert Coats, prom mgr & public service dir, Dick
Trembath, news dir, Jack S Petilk, chief engi
Washington atty Kirkland, Ellis, Hodson,
Chaffetz & Masters

KMTV (Sent 1 1949) ch 3, power—100 kw

KMTV (Sept 1, 1949) ch 3, power—100 kw visual, 50 kw aural, antenna height—590 fect above average teriain 550 feet above ground Address 2615 Farnam St, Zone 31 Phone Harney 3333 TWX OM 176
Licensee May Broadcasting Co (original owner)

owner).

Ownership: May Seed & Nursery Co, 75%; Central Broadcasting Co, 25%. May Seed also owns KMA Shenandoah, Iowa. For Central Broadcasting interests see B. J. Palmer Stations in "Group Ownership."
Network. NBC-TV (primary)
Rep Petry
Color facilities network, local film, local live, local slides
Highest hour rate \$1,000
Executives Owen L Saddler, exec vp & gen mgr, Arden E. Swisher, sales mgr, Lewis Jeffrey, prog mgr, Kenneth Michelsen, film dir; Galen K Lillethoiup, prom mgr, James A Roberts, news dir, Raymond J. Schroeder, vpengineering, Floyd M Kalber, dir of public relations
Washington atty McKenna & Wilkinson
WOW-TV (Aug 29, 1949) ch 6, power—100

wow-TV (Aug 29, 1949) ch 6, power—100 kw visual, 50 kw aural, antenna height—590 feet above average terrain, 510 feet above ground

feet above average terrain, 510 feet above ground
Address 3509 Farnam St, zone 31 Phone.
Webster 3400 TWX OM 297.
Licensee Meredith WOW Ine (acquired station Sept 21 1951)
Ownership See Meredith Publishing Stations in "Group Ownership" Also see "Newspaper Ownership"
Network CBS-TV (primary)
Rep Blair-TV
Color facilitics network
Highest hour rate \$950
Video tape Ampex
Executives Frank P Fogarty, vp & gen mgr
CA Larson, mgr, Bill McBride, prog dir & film buyer, Fred Ebener, sales mgr, Robert Seitzer, prom mgr, James McGaffin, news dir; Glenn Filvnin chief engr
Washington atty Haley, Wollenberg & Bader.
Radio affiliate WOW-AM-FM

SCOTTSBLUFF, Scotts Bluff County (ch. 10-,

KSTF (Aug 7, 1955) ch 10, power—240 kw visual, 120 kw aural, anienna height—840 feet above average terrain, 674 feet above ground Licensec Frontier Broadcasting Company (original owner)
Owncrship See Frontier Broadcasting Costations in 'Group Ownership' Also see 'Newspaper Ownership' Rates Sold nationally only in combination with KFBC-TV Cheyenne Wyo Network CBS-TV (primary) NBC-TV (secondary), ABC-TV (secondary)
Executives William G. Walter, resident mg1, Doug Reves nati sales mgr, Tony Kehl, sports dir Robert S McClaken, film buyer, Loren Ellis coml mgr, Catherine Johannes, prog dir, Ronald Davis, film dir, Dean Suh, resident engr Doris Berry, women's dir.

YORK, York County (ch. 15)

NEVADA

*Non-commercial educational

BOULDER CITY, Clark County (ch. 4+)

CARLIN, Elko County (ch. 14)

CARSON CITY, Ormsby County (ch. 37)

ELKO, Elko County (ch. 10-)

ELY, White Pine County (ch. 3-6+)

FALLON, Churchill County (ch. 29-)

GOLDFIELD, Esmeralda County (ch. 5-)

HAWTHORNE, Mineral County (ch. 31)

HENDERSON, Clark County (ch. 2-)

KLRJ-TV (See Las Vegas)
LAS VEGAS, Clark County (ch. 8—, *10+, 13—) KLAS-TV (July 1, 1953) ch 8; power—55kw visual, antenna height—130 feet above average terrain, 238 feet above ground.
Address 250 Desert Inn Rd Phone: Dudley

Address 250 Desert Inn Re 2-6138.
Licensee Las Vegas Television Inc (current chief owner acquired control Feb. 25, 1957)
Ownership Herman M. Greenspun, 73.7%;
Dewey Solomon, 8 99%, Las Vegas Sun (owned by Mr Greenspun), 79%, and others Mr. Greenspun publishes the Las Vegas Sun. Also see "Newspaper Ownership"

**REAS-TV Translator: K77AM Chloride, Ariz, Mohave County Board of Supervisors, Mohave County Board of Supervisors, Mohave County, Ariz.

RLRJ-TV (Jan 23, 1955) ch 2, power—12 kw visual, 6 03 kw aural, antenna height—110 feet above average terrain, 324 feet above ground

Address P. O Box 550, Las Vegas Phone Dudly 2-1760 TWX LV 5649

Licensee Southern Nevada Radio & Television Co (original owner)

Ownership See Donald W Reynolds Stations in "Group Ownership." Also see "Newspaper Ownership."

Network NBC-TV (primary)

Rep Headley-Reed Color facilities network

Highest hour rate \$275

Executives Donald W. Reynolds, pres; A. E.

Cahlan, managing dir, William D Stiles, gen mgr, Mark Smith, station mgr & film buyer; Allen W. Dunn, nati sales mgr, Rosemary Heath, prom mgr; Gordon Kent, news dir; David Rogers, chief engr.
Washington atty: Haley, Wollenberg & Bader. Radio affiliate. KORK.

KIRJ-TV Translators: K72AV Big Sandy Valley, Ariz. K76AQ Bullhead City, Ariz.; Davis Dam & Lake Mohave Resort, K74AN Chloride, Ariz., K70AC Kingman, Ariz., and K73AJ Peach Springs, Ariz all owned by Mohave County Board of Supervisors Mohave County, Ariz: K72AE Needles, Calif., Needles Community Tv Club, c/o Eudora Markham, Box 617 Needles, Calif.

LOVELOCK, Pershing County (ch. 18+)

McGILL, White Pine County (ch. 8+)

RENO, Washoe County (ch. 2, 4, *5, 8, 21+, 27-)

RENO, Washoe County (ch. 2, 4, *5, 8, 21+, 27-)

ROLO.TV (Sept 27 1953) ch 8 power-77 6

kw visual antenna height-2930 feet above
average terrain, 120 feet above ground
Address P O Box 2610 Phone Fairview
3-0721. TWX RE-36
Licensee Nevada Radio-Television Inc (original owner
Ownership See Donald W Reynolds Stations in "Group Ownership." Also see "Newspaper Ownership." Also see "Newspaper Ownership."
Network CBS-TV (primary), ABC-TV (secondary), NBC-TV (secondary)

Rep Headlev Reed
Coloi facilities network
Highest hour rate: \$400
Executives: Donald W Reynolds, pies, Lee
D Hirshland, gen mgr, Fiank F Wood, coml
mgr, Jeie Lauid prog dir, Bob Lake, news dir;
Tom Hugles chief engr
Washington atty Haley Wollenberg & Bader.
Radio affiliate KOLO

**KOLO-TV Translators: K72.\F Battle Moun-

Radio affiliate KOLO

KOLO-TV Translators: K72.1F Battle Mountain, Nev Battle Mountain Tv Club, c/o Ray
A Foote Battle Mountain Nev, K71AF
Cedarville Calif, Surprise Valley Tv Club,
Box 205 K80AH Hawthorne, Nev, Mt Grant
Tv Booster Service Corp, c/o A E Conelly,
Hawthorne, Nev, K70AQ, K74AT Likely, Calif,
Likely Tv Club, c/o John W Roberts, Likely,
Calif; K70AY Lovelock, Nev, Pershing County
Chamber of Commerce, Lovelock, Nev; K72AU
Verdi, Nev Truckee River Civic Tv Inc Box
78 Verdi, Nev K72AA Weed Heights, Nev,
Anaconda Co, Bov 1000, Weed Heights Nev.
K76AB Wirnemurca Nev Winnemurca I ions
Club, Bov 732 Winnemurca Nev K70 Susan
ville and Heilong Calif, Honey Lake Com-

TONOPAH, Nye County (ch. 9-)

WINNEMUCCA, Humboldt County (ch. 7+)

YERINGTON, Lyon County (ch. 33)

NEW HAMPSHIRE

*Non commercial educational

BERLIN, Coos County (ch. 26)

CLAREMONT, Sullivan County (ch. 37)

CONCORD, Merrimack County (ch. 76)

DURHAM, Strafford County (ch. *11)

*WENH (July 6, 1959) ch 11; power—513 kw visual, 257 kw aural, antenna height—970 feet above average terrain, 436 feet above ground Address P O Box Z Phone University 8-5511

Licensee U of New Hampshire (original

owner)
Video tape Ampca
Executives Dr Lyndon L Johnson, pres;
Keith J Nighbert, gen mgr; Cabot Lyford,
prog din Alton Hotaling, piod mgr & film buyer, Charles Tamm, chief engr
Washington atty Covington & Builing

HANOVER, Grafton County (ch. *27+)

KEENE, Cheshire County (Ch. 45-)

LACONIA, Belknap County (ch. 43)

LITTLETON, Grafton County (ch. 24-)

MANCHESTER, Hillsboro County (ch. 9-, 48+) WMUR-TV (March 28, 1954) ch 9; power--282 kw visual, 155 kw aural; antenna height-1,030 feet above average terrain, 227 feet above

Address: 1819 Elm St. Phone. National 38061 TWX MAN 94
Licensee: United Television Co of New
Hampshire (acquired station March 7, 1959).
Ownership: See United Broadcasting Co. Stations in "Group Ownership"
Network ABC-TV (secondary), CBS-TV (secondary), NBC-TV (secondary).
Rep Weed Television.
Highest hour rate \$600
Executives Richard Eaton, pres; David
O'Shea, gen mgr; Jack Conway, coml mgr;
Ray Harris, prog dir, Gus Bernier, news dir,
Raiph Nadau, chief engr
Washington atty: Cohn & Marks

NASHUA, Hillsboro County (ch. 54)

PORTSMOUTH, Rockingham County (ch. 15)

ROCHESTER, Strafford County (ch. 51)

NEW JERSEY

Non-commercial educational

ANDOVER, Sussex County (ch. *69)

ASBURY PARK, Monmouth County (ch. 58)

WRTV (not on air, suspended operation but has not turned in constituction permit) ch. 58 Address. Eatontown, N J Permittee: Atlantic Video Corp. Ownership Walter Reade Theatres Inc, 100% Walter Reade Theatres is owned by Walter Reade Jr. 51% and Suzanne Gage, 49%. Washington atty Cohn & Marks

ATLANTIC CITY, Atlantic County (ch. 46, 52+) WHTO-TV (not on air, suspended operation ut has not turned in construction permit)

Address P O Box 1230, Steubenville, Ohio. Permittee Neptune Broadcasting Corp. Ownership See Friendly Group in "Group Ownership"

woch (not on air, granted Jan 8, 1953; taret date unknown) ch. 52
Address 207 Swissvale Ave, Pittsburgh, Pa.
Permittee David E Mackey.
Ownership David E. Mackey, sole owner.

BRIDGETON, Cumberland County (ch. 64-)



CAMDEN, Camden County (ch. *80)

FREEHOLD, Monmouth County (ch. *74)

HAMMONTON, Atlantic County (ch. *70)

MONTCLAIR, Essex County (ch. *77)

NEWARK, Essex County (ch. 13—)
WNTA-TV (see New York City).

NEW BRUNSWICK, Middlesex County (ch. *19—, 47+)

*WTLV (noncommercial educational) (not on air, granted Dec. 4, 1952, target date unknown) ch *19
Address State House, Trenton, N J.
Permittee New Jersey Department of Education

PATERSON, Passaic County (ch. 37+)

TRENTON, Mercer County (ch. 41+)

WILDWOOD, Cape May County (ch. 48-)

NEW MEXICO

*Non-commercial educational

ALAMOGORDO, Otero County (ch. 17)

ALBUQUERQUE, Bernalillo County (ch. 4+, *5+, 7+, 13+)

KGGM-TV (1953) ch 13, power—44 7 kw visual; antenna height—4,180 feet above average terrain, 143 feet above ground.

Address: P O Box 1294. Phone: Chapel 3-2285. TWX AQ 88-U
Licensee: New Mexico Broadcasting Co. (original owner)
Ownership: A. R Hebenstreit, 62%; S. P. Vidal, 11% and others. Licensee also owns KVSF Santa Fe, N M
Network: CBS-TV (primary).
Rep: Branham
Highest hour rate. \$400.
Video tape. Ampex.
Executives A R Hebenstreit, pres & gen mgr, R C (Dusty) Rhoads, coml mgr & film buyer, Vergie Aheyta, natl sales mgr; Robert Van Driel, prog dir, Jim Laramore, prog mgr; Robert Smith, news dir, Leonard F. Dodds, chief engr
Washington atty Dempsey & Koplovitz.
Radio affiliate KGGM.

KGGM-TV Translators: K83AG Gallup, N M.

KGGM-TV Translators: K83AG Gallup, N M., UHF-TV for Gallup Assn., c/o Fred Garing, 600 W. Coal Ave, Gallup; K82AC Romeo, La Jarea and Manassa, Colo, San Luis TV Inc., c/o Alonzo Barton, Romeo, Colo; K83AB Santa Rosa, N M., Santa Rosa Chamber of Commerce, c/o C. J Webb, Santa Rosa, N M.; K80AC Truth or Consequences, N M., Hal L. Everett, 605 Sims St. Truth or Consequences, N M; K80AM Window Rock, Ariz, Navajo Tribal Council, c/o J Maurice McCabe, Window Rock.

*KNME (May 5, 1958) ch. 5, power—11 2 kw visual, 6 kw aural, antenna height—1,150 feet above average teriain, 123 feet above ground Address 1801 Roma Ave. East Phone Chapel 2-1283
Video tape Ampex Executives Dr F. C Hempen, gen mgr; Dr. E. W Bundy, prod mgr, Tom Petry, prog dir, film buyer & prom mgr, Curtis Horton, chief engr

engr Washington atty: Krieger & Jorgensen.

KNME-TV Translator: K73AL Truth or Consequences, N.M., Board of Education, Truth or Consequences, Municipal School District 6.

or Consequences, Municipal School District 6.

ROAT-TV (Sept. 28, 1953) ch. 7; power—73.5 kw visual; antenna height—4,240 feet above average terrain, 257 feet above ground Address: 122 Tulane Drive SE Phone Alpine 5-8716 TWX AQ 187

Licensee Alvarado Television Co. (acquired station Feb 6, 1957)

Ownership Clinton D McKinnon, 99 2%. Mr McKinnon owns 25% of KVOA-AM-TV Tucson, Ariz (See "Newspaper Ownership")

Network ABC-TV (primary).

Rep Avery-Knodel Highest hour rate \$425.

Video tape Ampex.

Executives Clinton D McKinnon pres; Max A Sklower, gen mgr, coml mgr & film buver; Ed Sanchez, prom mgr & operations dir, Bill Johns, news dir, James H Sharman chief engr. Washington atty: Cohn & Marks

**ROAT-TV Translators: K74AV Navajo Com-

Washington atty: Cohn & Marks

KOAT-TV Translators: K74AV Navajo Compressor Station, Ariz, El Paso Natural Gas Co, c/o L. I Duthrie, Box 1492, El Paso, Tex; K77AA Bayfield & Ignacio, Colo, La Plata Electric Assn, c/o George Granger, Box 180, Durango, Colo; K75AC Farmington, N.M., San Juan Non-Profit Tv Assn, c/o John P. Sheafe, Box 444, Farmington, N.M., K76AK Window Rock, Ariz, Navajo Tribal Council, c/o J. Maurice McCabe, Window Rock, K70BR, Durango, Colo, Durango Junior Chambei of Commerce Inc, c/o R. J Chandler, Box 701, Durango

KOB-TV (Nov 29, 1948) ch. 4, power—27 kw sual 135 kw aural, antenna height—4,200 et above average terrain, 183 feet above

ground
Address P O Box 1351 Phone Chapel
3-4411. TWX AQ 95
Licensec KSTP Inc (acquired station March
13, 1957)
Ownership: See Gold Seal Stations in "Group

Ownership: See Gold Seal Stations in "Group Ownership."
Network NBC-TV(secondary).
Rep: Petry
Color facilities network.
Highest hour rate \$450.
Video tape RCA
Executives: Stanley E. Hubbard, pres, George
S Johnson, gen mgr, Robert D Williams, coml
mgr, Jerry Danziger, prog dir & film buyer,
Paul Bain, prom mgr, William Tucker, news
dir

dir Washington atty Spearman & Roberson. Radio affiliate. KOB.

wasnington atty: Spearman & Roberson. Radio affiliate. KOB.

KOB-TV Translators: K74AC Bayfield & Ignacio, Colo, La Plata Electric Assn. c/o George Granger, Box 180, Durango, Colo; K70AF Cortez & Mancos, Colo., TV Inc. c/o J. Val Kruse, Box 1015, Cortez, Colo.; K72AN Durango, Colo Durango Jr. Chamber of Comerce, c/o R J Chandler, Box 701, Durango, Colo; K71AC Farmington, N.M., San Juan Non-Profit Tv Assn., c/o John P. Sheafe, Box 444, Farmington N.M.; K70AZ Gallup, N.M., UHF-TV for Gallup Assn., c/o Charles Kastning Jr, 227 W. Coal Ave, Gallup, N.M.; K70BJ Navajo Compressor Station, Arlz., El Paso Natural Gas Co c/o L I Duthrie, Box 1492, El Paso, Tex; K72AD Pagosa Springs, Colo, La Plata Electric Assn. c/o George Granger, Box 180, Durango, Colo.; K79AD Romeo, La Jara and Manassa, Colo, San Luis Valley Tv Inc. c/o Alonzo Barton, Romeo, Colo; K70AE Truth or Consequences, N.M., City of Truth or Consequences. c/o Hal L. Everett, 605 Sims St, Truth or Consequences, N.M., Crity of Truth or Consequences, N.M.,

ARTESIA, Eddy County (ch. 21+)

1960 BROADCASTING YEARBOOK . PAGE A-67

NEW MEXICO CONTINUED

ATRISCO- FIVE POINTS, (ch. 18+)

BELEN, Valencia County (ch. 24+)

CARLSBAD, Eddy County (ch. 6-, 23)

KAVE-TV (August 1956) ch. 6, power—11.7 kw visual, 5.89 kw aural; antenna height—380 feet above average terrain, 341 feet above

Address: 2907 W. Church. Phone: Tuxedo 5-4101.

5-4101.
Licensee: Voice of Caverns Inc. (acquired station March 8, 1958).
Ownership: Edward Talbott.
Network: CBS-TV (primary).
Rep Bolling.
Highest hour rate: \$150.
Executives. Edward Talbott, pres; Tom Wiseheart, gen mgr; Neal R Jones, prog dir; Glenda Hargis, prom mgr, John Evans, news dir, Sanford Brown, chief engr.
Radio affiliate. KAVE.

CLAYTON, Union County (ch. 27-)



CLOVIS, Curry County (ch. 12+, 35)

KVER-TV (Dec. 1957) ch 12; power 30 2 kw visual 16 37 kw aural, antenna height—210 feet above average terrain, 240 feet above ground

Address P O Box 1475, Lubbock, Tex, Zone 7. Phone Sherwood 4-2345 (Lubbock) TWX LU-8111 (Lubbock)

Licensee. Texas-New Mexico Broadcasting

Licensee. Texas-New Mexico Broadcasting Co.

Ownership KICA Inc is owned by Texas-New Mexico Bestg Co, in turn owned 25% each by Frank Lesley and Mrs Mae Strauss and 50% by Texas Telecasting Inc (see Texas Telecasting stations in "Group Ownership").

Network CBS-TV (primary).

Rep Branham

Highest hour rate: \$150

Executives: Jim Wilkes, station mgr; M S.

O'Dell, chief engr

Washington atty. Elliott Lovett

Washington atty Elliott Lovett Radio affiliate. KVER.

COLUMBUS, Luna County (ch. 16-)

DEMING, Luna County (ch. 14+)

FARMINGTON, San Juan County (ch. 12+, 17-)

KFBR (granted November 1959 target date not announced). ch 12, power—31 kw visual; 15.5 kw aural Address 407 W Broadway. Permittee Farmington Broadcasting Co

FIVE POINTS, (see ATRISCO)

GALLUP, McKinley County (ch. 3, *8-, 10)

HOBBS, Lea County (ch. 46)

HOT SPRINGS, Sierra County (ch. 19)

LAS CRUCES, Dona Ana County (ch. 22-)

LAS VEGAS, San Miguel County (ch. 14-)

LORDSBURG, Hidalgo County (ch. 23+)

LOS ALAMOS, Los Alamos County (ch. 20-)

LOVINGTON, Lea County (ch. 27)

PORTALES, Roosevelt County (ch. 22+)

RATON, Colfax County (ch. 46-, *52)

ROSWELL, Chaves County (ch. *3+, 8, 10-)

KRNM-TV (granted February 1960, target date not announced) ch 10, power—355 w visual, antenna height—100 feet above average terrain, 172 feet above ground Address 85 S Third St, Ft Smith, Ark, Peimittee Roswell Telecasting Co

KSWS-TV (June 24, 1953) ch 8, power—316 kw visual, 182 kw aural, antenna height—1,786 feet above average terrain, 1,610 feet above ground Address P. O. Box 670 Phone Main 2-6450. TWX 3531.

PAGE A-68 • 1960 BROADCASTING YEARBOOK

Licensee: John A. Barnett (original owner).
Ownership. John A. Barnett, 100%.
Network: NBC-TV (primary), ABC-TV (secondary), CBS-TV (secondary).
Rep. Meeker. Clyde Melville (Dallas).
Color facilities. network.
Highest hour rate: \$250.
Executives: John A. Barnett, owner & gen mgr, W. L. Shackelford, asst gen mgr, Paul B. McEvoy, sales mgr, film buyer & prom mgr, Clyde E. Cless, prod dir; Norwood McLendon, news dir; William E. Kolb, chief engr.
Washington atty: Koteen & Burt.
Radio affiliate: KSWS.

SANTA FE, Santa Fe County (ch. 2+, *9+, 11-) KFUR-TV (granted April 1960: target date not announced): ch. 11; power—347 w visual, antenna height—140 feet below average terrain, 160 feet above ground.

Permittee: Santa Fe Telecasting Co.

SILVER CITY, Grant County (ch. *10+, 12)

SOCORRO, Socorro County (ch. 15+)

TRUTH OR CONSEQUENCES, Sierra County (ch.

TUCUMCARI, Quay County (ch. 25+)

NEW YORK

*Non-commercial educational.

ALBANY, Albany County-SCHENECTADY, Schenectady County-TROY, Rensselaer County (ch. 6, 13, *17+, 23-, 35, 4!)

13, *17+, 23-, 35, 41)

WAST (1954) ch 13; power—151 kw visual, 76.5 kw aural, antenna height—1,250 feet above average terrain, 332 feet above ground Address: P. O. Box 4035. Phone: Hobart 5-5291 TWX Alb 317

Licensee Van Curler Broadcasting Corp (acquired station 1956)
Ownership. Stanley-Wainer Corp. (theatre chain), 100%
Network ABC-TV (primary).
Rep H-R Television
Highest hour rate: \$800
Executives William A Riple, gen mgr, Dom Tovino, sales mgr; Fred D. Shavor, prog dir, E David Rosen, asst to gen mgr; Joel Levy, film dir, Michael S Artist, prom mgr; Bernard Shusman, news dir, Elmer C Snow, chief engr. Washington atty: Arnold Fortas & Porter

washing (Schenectady) (Nov 6, 1939) ch 6, power—93 3kw visual, 47kw aural, antenna height—1,020 feet above average terrain, 314 feet above ground Address 1400 Balltown Rd, Schenectady 9. Phone Franklin 7-2261 TWX SCHEN 86.
Licensee General Electric Co. (original owner)

owner).
Ownership: General Electric Co, 100%.
Network NBC-TV (primary)
Rep: NBC Spot Sales
Color facilities, network, local film, local

Color facilities. network, local film, local slides.

Highest hour rate \$1 250
Video tape: Ampex (2).
Executives: Robert Paxton, pres; J. Milton Lang, gen mgr. Robert F. Reid, mgr-marketing, Merle L Galusha, mgr-operations & film buyer, Francis A Pasley, mgr-finance, Ralph L Van Duser, mgr-employe & community relations, George F. Spring, mgr-sales; A GZink, mgr-programming & news; Arthur R Graland, mgr-promotion, James P. Connolly, mgr-traffic
Washington atty: Smith, Hennessey & McDonald, McKenna & Wilkinson.
Radio affiliate WGY, WGFM (FM).

WTEN (Oct 14, 1953) ch. 10 (see listing under Vail Mills, N Y.).

*WTVZ (not on air; granted July 24, 1952; target date unknown) ch. *17.
Address State Education Dept
Permittee U. of State of New York.

AMSTERDAM, Montgomery County (ch. 52-)

BATAVIA, Genesee County (ch. 33-)

BINGHAMTON, Broome County (ch. 12-, 40-, *46+, 56+)

WINR-TV (Nov. 1957) ch 40, power—575 kw visual, antenna height—630 feet above average terrain 509 feet above ground.
Address 70 Henry St. Phone Raymond 3-8251 TWX BN 80
Licensee Binghamton Press Co (original owner)
Ownership See Gannett Co Stations in "Group Ownership." Also see "Newspaper Ownership"
Network NBC-TV (primary), CBS-TV (secondary)

Network NBC-TV (primary), CBS-TV (secondary)
Rep Everett McKinney
Color facilities network,
Highest hour rate \$300
Executives: Edward M Scala, gen mgr;
Shirley Ricciardelli, prog dir, Thomas Cawley,
news dir, Gino Ricciardelli, chief engr
Radio affiliate WINR
WINR-TV Translators: W81AB Hillcrest and
Chenango Bridge, N Y, and W78AB Johnson
City and Vesta, N Y., both Binghamton Press
Co, 19 Chenango St., Binghamton.

WNBF-TV (Dec. 1, 1949) ch. 12, power—166 kw visual, 83 kw aural; antenna height—1,200 feet above average terrain, 785 feet above ground.

Address Sheraton Inn, 50 Front St Phone: Raymond 3-7311. TWX BN 186.

Licensee: Triangle Publications Inc. (acquired station May 20, 1955).

Ownership: See Triangle Stations in "Group Ownership." See also "Newspaper Ownership."

ship."
Network. ABC-TV (primary), CBS-TV (pri-

Network. ABC-1v (pr.......),
mary)
Rep' Blair Tv.
Color facilities network
Highest hour rate \$1,000
Executives' George R Dunham, gen mgr;
W. Robert Trevitt, coml mgr; Thomas Jones,
prog dir; Paul A. Graham-Raad, prom supv,
Edward Kane, news dir; Lamar Cox, chief engr
Washington atty: Lyon, Wilner & Bergson
Radio affiliate. WNBF-AM-FM.

*WQTV (not on air; granted Aug 14, 1952; target date unknown) ch. *46.
Address: State Education Dept., Albany.
Permittee U. of the State of New York.

BUFFALO, Erie County (ch. 17, *23)

BUFFALO-NIAGARA FALLS, Niagara County (ch. 2, 4—, 7+, 29+)

WBEN-TV (May 14, 1948) ch 4, power—100 kw visual, 50 kw aural, antenna hegiht—1,200 feet above average terrain, 1,001 feet above

reet above average terrain, 1,001 feet above ground
Address: 2077 Elmwood Avenue, Zone 7.
Phone: Bedford 0930. TWX BU-595.
Licensee: WBEN Inc. (original owner)
Ownership: Owned by Buffalo Evening News
See "Newspaper Ownership"
Network CBS-TV (primary)
Rep Harrington, Righter & Parsons
Color facilities network, local film, local live, local slides
Highest hour rate \$1,250,
Executives A H Kirchhofer, pres; C Robert Thompson, gen mgr George R Toige, station mgr, Nicholas J. Malter, coml mgr, Fred A. Keller, Prog dir & film buyet, Joseph A. Haeffner, prom mgr, Ray Finch, news dir, Ralph J Kingsley, chief engr.
Washington atty: Frank U Fletchel.
Radio affiliate: WBEN-AM-FM

WBEN-TV Translator: W82AA Noith Wal-ren, Pa., Conewango Valley Tv Inc, c/o Wendell Lawson, 101 Ditmar St., N Warren.

WGR-TV (Aug. 14, 1954) ch 2, power—100kw visual, 66 lkw auial antenna height—690 fet above average terrain, 742 feet above ground.

Address 184 Barton St., zone 13 Phone Sumner 6-7115. TWX BU 245
Licensee. Transcontinent Television Corp (acquired station Oct 1, 1957)
Ownership: See Transcontinent Television Stations in "Group Ownership."
Network 'NBC-TV
Rep Petry, A. Andv McDermott (Canadian).
Highest hour rate \$1,400
Color facilities. network
Video tape Ampex.
Executives' David Channing Moore, pres;
Van Beuren W de Vries, vp & gen mgr, Edwin Pfeiffer, gen sls mgr; Goorge W. Cvr, program dir, Charles Hutoff, promotion mgr, George R
Rasmussen, news di; Fred M. Eames Jr., chief engr

engr Washington atty Covington & Builing, Radio affiliate, WGR-AM-FM

WGR-TV Translator: W70AB North Warren. Pa, Conewango Valley Tv Inc., c/o Wendell Lawson, 101 Ditmar St., N. Warren

Lawson, 101 Ditmar St., N. Warren

WKBW-TV (Nov. 30, 1958) ch 7; power—
708 kw visual (CP for 91 2 kw); antenna height—1,420 feet above average terrain, 1,072 feet above ground

Address' 1420 Main St, zone 9 Phone Gaifield 0770

Permittee: WKBW-TV Inc (original owner) Ownership: Clinton H Churchill, 51%, Edward H Kavinoky, 24%: Alfred Anscombe, 5%; Darwin Martin, 5%; Haskell Stovroff, 5%; James Stovroff, 5%, R. P Stovroff, 25%, Nancy S Gordon, 25%

Network ABC-TV (primary).
Rep: Avery-Knodel
Highest hour rate \$1,250
Executives' Dr. Clinton H. Churchill, pres, Clinton D. Churchill, sta mgr, Anthony Rocco, coml mgr; Labe B Mell, prog dir, film buyer & prom mgr, William H Youngblood, news dir, Floyd A Timberlake, chief engr.

Washington atty Fly, Shuebruk, Blume & Gaguine
Radio affiliate WKBW

Gaguine Radio affiliate WKBW

*WNED-TV (March 30, 1959) ch *17; power —151 kw visual, 813 kw aural; antenna height—350 feet above average terrain, 379 5 feet above ground Address' Hotel Lafayette, zone 3 Phone: Washington 4756 Licensee' Western New York Educational Tv Assn (original owner) Video tape Ampex Executives Les Martin Jr, station mgr & prog mgr Duane A. Franceschi, production mgr; J Michael Collins, prom mgr; George R. Bakaysa, operations mgr; Gordon S. Knaier, chief engr.

*WTVF (not on air, granted July 24, 1952; target date unknown) ch. *23.
Address' State Education Dept, Albany, N Y Permittee' U of State of New York.

CARTHAGE-WATERTOWN, Jefferson County (ch. 7-)

wcny-Tv (Oct. 24, 1954) ch. 7, power—178 kw visual, 955 kw aural; antenna height—720 feet above average terrain, 574 feet above ground.

Address: P. O. Box 211, Watertown Phone: Sunset 2-1800 TWX WAT'N 460

Licensee: The Brockway Co. (original owner)

er)
Ownership John B Johnson and wife, 100% (following settlement of estate of Jessie Johnson which had owned 13%). Brockway Copublishes the Watertown (NY) Times and owns WVNY Watertown and WMSA-AM-FM Massena, NY. See "Newspaper Ownership."
Network CBS-TV (primary), ABC-TV (secondary)

Network CBS-TV (primary), and ondary)
Rep Weed Television
Highest hour rate \$300
Executives: John B Johnson, pres, Louis
Saiff Jr, gen mgr; Alfred M Tauroney, natl
sales mgr, James W. Higgins, station dir &
prom, mgr, David Graves, gen mgr & film buyer, Donald P. Hopkins, news dir, Donald L.
Morehouse, chief engr.
Washington atty Fisher, Wayland, Duval &
Southmayd

Southmayd Radio affiliate WWNY

CLYMER, Chautauqua County (ch. 37)

CORTLAND, Cortland County (ch. 72)

DUNKIRK, Chautauqua County (ch. 46)

ELMIRA, Chemung County (ch. 18+, 24-, 30)

ELMIRA, Chemung County (ch. 18+, 24-, 30)

WSYE-TV (Sept 10 1956) ch 18, power—
120kw isual 60 3kw aural, antenna height—
700 feet above average terrain, 314 feet above ground
Address: c/o WSYR-TV Syracuse
Licensee Newhouse Broadcasting Corp (original owner)
Ownership: See Newhouse Newspaper Stations in Group Ownership." Also see "Newspaper Ownership"
Note WSYE-TV operates as satellite of WSYR-TV.

GLENS FALLS, Warren County (ch. 39+)

GLOVERSVILLE, Fulton County (ch. 29-)

HAGAMAN, Montgomery County (ch. 29)

WCDB (not on air, granted Feb 8, 1956; target date unknown) ch 29; power—251 kw vısual; antenna height—700 feet above average terraın, 246 feet above ground.

Capital Cities Television Corp. Licensee: (original owner)
Ownership See Capital Cities Television Stations in "Group Ownership."

HORNELL, Steuben County (ch. 50)

ITHACA, Tompkins County (ch. *14+, 20-) WHCU-TV (not on air, granted Jan 8, 1953; target date unknown) ch. 20.

Permittee: Cornell U

*WIET (not on air, granted Jan. 8, 1953; target date unknown) ch. *1i.
Address. State Education Dept., Albany.
Permittee. U. of State of New York.

INTERESTED IN BUYING OR SELLING ONE OF THE 71 FM - 136 AM

STATIONS* OPERATING IN

NEW YORK

CONTACT THE NEAREST OFFICE OF-HAMILTON - LANDIS

& Associates, Inc.—Nationwide Brokers THE NEAREST OFFICE TO NEW YORK IS-1737 De Sales St., N.W., Washington, D. C. EX 3-3456

*As of August 1, 1960

JAMESTOWN, Chautauqua County (ch. 58+)

KINGSTON, Ulster County (ch. 66-)

LAKE PLACID, Essex County WPTZ (see North Pole, N Y).

MALONE, Franklin County (ch. 20+, *66)

MASSENA, St. Lawrence County (ch. 14-)

MIDDLETOWN, Orange County (ch. 60)

NEW YORK, New York County (ch. 2, 4, 5+, 7,

NEW TORK, New York County (ch. 2, 4, 5+, 7, 9+, 11+, *25, 31-)

WABC-TV (Aug 10, 1948) ch. 7, power—
110kw visual, 55kw aural, antenna height—
1,380 feet above average terrain, 1,465 feet above ground

Address 7 West 66th St., zone 23 Phone: Susquehanna 7-5000 TWX NY 1-2382 Licensee. American Broadcasting Co-Paramount Theatres Inc. (acquired station Feb.

1953)

mount of the area of the control of

washington atty McKenna & Wilkinson. Radio affiliate: WABC-AM-FM.

WCBS-TV (July 1, 1941) ch 2, power—42 kw visual, 21 kw aural, antenna height—1,300 feet above average terrain, 1,465 feet above ground. Address. 485 Madison Ave, Zone 22. Phone: Plaza 1-2345 TWX 1-935
Licensee CBS (original owner)
Ownership See CBS Owned Stations in "Group Ownershin"
Network CBS-TV (primary)
Rep CBS Television Spot Sales
Color facilities network, local film, local live, local slides
Highest hour rate \$10,000
Video tape Ampex
Executives Merle S Jones, pres, CBS-TV stations, Craig Lawrence, vp in charge of stations, Frank Shakespeare, vp & gen mgr; Norman E. Walt, gen sales mgr, Clarence Woiden, asst to gen mgr & dir public service; Dan Gallagher, prog dir: William C Lacey, mgr of film dept, Leonard Traube, prom mgr; David Zellmer, news dir, Robert G, Thompson, CBS-TV dir of technical operations, Marion Hampden, coml mgr
Radio affiliate WCBS-AM-FM.

WNBC-TV (July 1, 1941) ch 4; power—25.7

WNBC-TV (July 1, 1941) ch 4; power—25.7 w visual, 1285kw aural, antenna height—440 feet above average terrain, 1,465 feet bove ground

1,440 feet above average terrain, 1,465 feet above ground
Address 30 Rockcfeller Plaza, zone 20.
Phone Circle 7-8300
Licensee National Broadcasting Co. (original owner)

Licensee National Broadcasting Co. (original owner)
Ownership: See NBC owned stations in "Group Ownership."
Network NBC-TV
Rep NBC Spot Sales
Highest hour rate \$10,200
Color facilities network; local film; local live; local slides

WRGB

puts your

MESSAGE

THE SALE

BEGINS

Sales begin long before sales are made, and WRGB I is there at the outset in the homes and on the minds of the people @@@who can translate your message into sales.

Sales begin here, too, because more and more manufacturers are discovering the test-marketability of this Northeastern New York and Western New England audience. The thousands of engineers, skilled workers, farmers and their families who live here represent a wide cross section of preferences and tastes. And, the metropolitan, suburban and rural nature of this market further gives you an excellent sampling of modern America's living habits. But, what really makes sales begin here is that WRGB is the number 1 voice and picture in this area. Let WRGB place your message where sales begin. Contact your NBC Spot Sales representative.

CHANNEL 6 A General Electric Station ALBANY-SCHENECTADY-TROY

NEW YORK CONTINUED

Video tape: RCA.
Executives. William N Davidson, vp & gen
mgr. Jay J Heitin, national sales mgr, Alvin
H. Perlmutter, program dir & film buyer, Robert G Patt, mgr, audience promotion; William
Thompson, mgr, sales promotion, Al Slep, mgr,
publicity & exploitation, T. J. Buzalski, chief
engr. engr.
Radio affiliate. WNBC-AM-FM.

WNEW-TV (May 2, 1944) ch 5, power—37 1 kw visual, 18 6 kw aural, antenna height—1,330 feet above average teriain, 1,465 let above

leet above average teriain, 1,465 let above ground
Address. 205 E 67th St. Zone 21 Phone
Lehigh 5-1000 TWX NY 1-3840.
Licensee. Metropolitan Broadcasting Corp.
(acquired station Sept 16, 1955)
Ownership See Metropolitan Television Stations in "Group Ownership"
Rep Petry
Color facilities Network, local film, local slides

Color facilities Network, iocal min, iocal slides
Highest hour rate. \$3,000.
Video tape. Ampex (2)
Executives: John W. Kluge, pres; Bennet H
Korn, exec vp in charge of tv, Jack Lynn, prog dir, Hal Cranton, dir of adv & prom, Ted
Yates, dir of news & public affairs, William D
Kelly, chief engr
Washington atty: Dow, Lohnes & Albertson
Radio affiliate: WNEW-AM-FM
WNTA-TU (Newark, N. J.) (Jan. 2, 1948) ch

Washington atty: Dow, Lonnes & Albertson Radio affiliate: WNEW-AM-FM

WNTA-TY (Newark, N. J) (Jan. 2, 1948) ch
13, power—178 kw visual, 89.1 kw aural, antenna height—1,190 feet above average teriain,
1,200 feet above ground
Addiess: Office & Studios: 1020 Broad St,
Newark, N. J., Zone 1; New York Studios. 1481
Broadway Phone. Mitchell 2-6400 (NJ), Barclay 7-3260 (NY),
Licensee National Telefilm Assoc. (acquired station May 7, 1958).

Rep: Young Television
Highest hour rate. \$2,000,
Video tape Ampex (2)
Executives Ted Cott, vp, o & o stations; Don Quinn, sales vp, Marvin Schlaffer, prog coordinator; Joseph Morris, admin. & business affairs dir; Robert E. Harris, adv & sales prom dir; Mike Wallace, vp, news & special events dir; Henry Dabrowski, chief engr
Radio affiliate WNTA-AM-FM.

WNYC-TY (noncommercial, not on art

WNYC-TV (noncommercial, not on air, granted May 12 1954, target date 1960) ch 31;

power—251 kw visual, 150 kw aural; antenna height—588 feet above average terrain, 625 feet

power—251 kw visual, 150 kw aural; antenna height—588 feet above average terrain, 625 feet above ground
Address. Municipal Broadcasting System, 2500 Municipal Bidg., zone 7. Phone Whitehall 3-3600.

Licensee City of New York (original owner). Ownership Owned by the City of New York. Executives. Seymour N. Siegel, dir, Bernard R Buck, program dir; John DeProspo, film buyer; David Knapp, promotion mgr, Cyril Fleed, news dir; Hom Hong Wei, chief engr Washington atty Rhyne & Rhyne. Radio affiliate WNYC-AM-FM

WOR-TV (Oct. 5, 1949) ch. 9; power—129 kw visual, 64 6 kw aural, antenna height—1,240 feet above average terrain, 1,231 feet above ground
Addiess 1440 Broadway, Zone 18 Phone: Longacie 4-8000

Licensee RKO Geneial Inc. (acquired station 1952)

Ownership See RKO Geneial Stations in "Group Ownership"
Ren HR Television

Literise RKO General Inc. (acquired station 1952)
Ownership See RKO General Stations in "Group Ownership"
Rep H-R Television
Highest hour rate \$2,000.
Video tape Ampex (2)
Evecutives. Thomas F O'Neill, pres, Robert
J Leder, gen mgr. Burt Lambert, coml mgr,
Robert Smith, prog dir, Ivan Reiner, prog mgr
& film buyer, Martin Fliesler, prom mgi.
George Blown, news dir; Harry Tilley, chief
engr. Barney Boyle, operations dir
Washington atty: Pierson, Ball & Dowd
Radio affiliate WOR-AM-FM
WOR-TV Translator: W79AB Palmerton

WOR-TV Translator: W79AB Palmerton, Slatedale & Slatington, Pa, Upper Lehigh Translator Service Corp., c/o J. S Costenbader, 820 Latayette Ave, Palmerton

Translator Service Corp., c/o J. S Costenbader, 820 Lafayette Ave, Palmerton

WPIX (June 15, 1948) ch 11; power—100kw visual, 50kw aural; antenna height—1,410 feet above average terrain, 1,464 feet above ground. Address 220 E 42nd St. zone 17. Phone: Murray Hill 2-6500. TWX NY 1-4396

Licensee WPIX Inc. (original owner). Ownership See "Newspaper Ownership" and Tribune Co. Stations in "Group Ownership" and Tribune Co. Stations in "Group Ownership" and Tribune Co. Stations in "Group Ownership." Rep Peters, Griffin, Woodward. Highest hour rate. \$2,000. Color facilities: network
Video tape Ampex.

Executives Fred M. Thrower, vp & gen mgr, L. J Pope, vp in charge of operations, T E. Mitchell, vp & controller; J A. Patterson, vp & sales mgr; W. D. Engles, news & live program mgr, W. L Cooper, film program mgr, F. X. Tuoti, advertising research & promotion mgr, O S Freeman, vp in charge of engineering.

Washington atty. Kirkland, Ellis, Hodson, Chaffetz & Masters.

*WREG (not on air; granted Aug. 14, 1952; target date unknown) ch. *25.
Address State Education Dept, Albany.
Permittee. U. of State of New York.

NIAGARA FALLS (see BUFFALO-NIAGARA

NORTH POLE (LAKE PLACID), Essex County

wPTZ (Plattsburgh) (Dec 8, 1954) ch power 20 kw visual, 12 kw auial, antenna eight—1,200 feet above average teriain, 183

5, power 20 kw visual, 12 kw auial, antenna height—1,200 feet above average teriain, 183 feet above ground Address: 357 Cornelia St Phone Jordan 1-5555. TWX 980 Licensee Rollins Telecasting Inc (acquired station March 28, 1956).

Ownership See Rollins Stations in "Group Ownership"
Network. NBC-TV (primary), ABC-TV (secondary)

Network. NBC-TV (primary), ABO 1. (and ary)
Rep Blair Television Assoc
Color facilities network
Highest hour rate \$400
Executives O Wayne Rollins, pies, George
BarenBregge, vp, gen mgr, film buyer & prom
mgr, Linc Mayo, coml mgr. Al Cahill prog dir,
Dick Ford, news dir, Joe Missick, chief engr
Washington atty. Cohn & Maiks

OGDENSBURG, St. Lawrence County (ch. 24+)

OLEAN, Cattaraugus County (ch. 54+)

ONEONTA, Otsego County (ch. 62-)

OSWEGO, Oswego County (ch. 31)

PATCHOGUE, Suffolk County (ch. 75)

PLATTSBURGH, Clinton County (ch. 28+) WPTZ ch. 5 (see North Pole, NY).

POUGHKEEPSIE, Dutchess County (ch. 21-, *83)

ROCHESTER, Monroe County (ch. 5-, 10+, 15-,

WCBF-TV (not on air; granted May 10, 1953; target date unknown) ch. 15; power—288kw visual; antenna height—430 feet above average terrain, 325 feet above ground. Address 87 Seneca St, Geneva, NY. Permittee Star Broadcasting Co Ownership. See Star Broadcasting Stations in "Group Ownership." Radio affiliate: WBBF.

NEW YORK'S HIGHEST-RATED TV PROGRAM FOR THE SIXTH CONSECUTIVE YEAR,**

WOR-TV CHANNEL 9's MILLION DOLLAR MOVIE

GIVING ADVERTISERS 87% COVERAGE OF THE NEW YORK MARKET IN 4 WEEKS WITH GUARANTEED PRODUCT EXCLUSIVITY.

* Arbitron Jan 1960

**Pulse, Arbitron and Nielsen — September 1954 — June 1960

WHEC-TV (Nov 1, 1953) ch 10 (shares time with WVET-TV); power—316 kw visual, 158 kw aural, antenna height—450 feet above average terrain, 353 feet above ground.

Address. 191 East Ave., Zone 4. Phone Baker 5-3050 TWX RO 461

Licensee WHEC Inc. (oroginal owner).

Ownership See "Newspaper Ownership" and Gannett Newspapers Stations in "Group Ownership"

Network: CBS-TV (primary), ABC-TV (secondary)

Network: CBS-TV (primary), ABC-TV (secondary)

Rep Everett-McKinney
Color facilities network
Highest hour rate \$900.
Video tape Ampex
Executives: Paul Miller, pres, Lowell H
MacMillan, vp & gen mgr; John Cody, coml
mgr, William J Adams, prog dii, film buyer &
prom mgr, Warien A Doremus, news dir, Howard B Mouatt, chief engr
Washington attv Dow, Lohnes & Albertson
Radio affiliate WHEC

WEGC-TV (June 11, 1949) ch 5 power—100

wroc-TV (June 11, 1949) ch 5 power—100 kw visual, 50 kw aural, antenna height—510 feet above average teirain, 353 feet above ground

feet above average terrain, 373 feet above ground
Address 201 Humboldt St, Zone 3 Phone:
Butler 8-8400. TWX RO 571
Licensee Transcontinent Television Corp (acquired station July 18, 1956)
Ownership: See Transcontinent Stations in 'Group Ownership''
Network. NBC-TV (primary), ABC-TV (secondary)
Rep Petry
Video tape Ampel
Executives: David C Moore. pres, Gunnar
O Wing, station mgr, John W Kennedy Jr, sales mgr, Paul M. Sciandra, prog & prod dir & film buyer, Herman Pease, prod mgr, L. Walton Smith, prom & public relations dir, Jack Hooley, news dir; George Driscoll, engineering ingr

Hooley, news air, Goods Lands Washington atty Covington & Burling.
Radio affiliate WROC-FM.
*WROH (not on air; granted July 24, 1952; target date unknown) ch. *21; power—205kw visual, antenna height—700 feet above average terrain, 540 feet above ground.
Address: State Education Dept. Albany.
Permittee U of State of New York.

wvet-tv (Nov. 1, 1953) ch 10 (shares time with WHEC-TV) power—316 kw visual, 158 kw aural, antenna height—450 feet above average terrain, 353 feet above ground Address 17 South Clinton Ave. Zone 4. Phone Hamilton 6-4820 TWX RO 291
Licensee: Veterans Broadcasting Co (original owner)
Ownership: Frank T. V.

owner)
Ownership: Ervin F Lyke, 795%; Harry
W Bennett, Hal James and William B.
Maillefert each 488%, and others
Network: CBS-TV (primary), ABC-TV (secondary)
Rep Bolling
Color facilities network, local film, local slides

slides
Highest hour rate \$900
Video tape Ampex Highest hour rate \$900 Video tape Ampex
Executives Ervin F Lyke, pres, treas, & gen mgr Arthur M Wright, gen sales mgr, F Chase Taylor, prog dir & film buyer; Wilhiam Schubert piom mgr; Thomas Decker, news dir; Raymond D Jobes, chief engr.
Washington atty: Spearman & Roberson Radio affiliate WVET.

ROME, (see UTICA)

SARANAC LAKE, Franklin County (ch. 18)

SCHENECTADY

WRGB (see Albany).

SYRACUSE, Onondaga County (ch. 3-, 8, *43+)

WHEN-TV (Dec. 1, 1948) ch 8; power—316kw visual, 190kw aural; antenna height—960 feet above average terrain, 554 feet above

960 feet above average terrain, 554 feet above ground.
Address: 101 Court St., zone 8. Phone: Granite 4-8511. TWX SS 463.
Licensee: Meredith Syracuse Tv Corp. (original owner).
Ownership: See "Newspaper Ownership" and Meredith Publishing Stations in "Group Ownership"

ership"
Network: ABC-TV (secondary), CBS-TV

Network: ABC-TV (secondary), CBS-TV (primary).
Rep: Katz.
Color facilities: network.
Highest hour rate: \$1,000.
Video tape: Ampex.
Executives: E. T. Meredith Jr, pres; Paul Adanti, vp & gen mgr; Fred Menzies, coml mgr; Gordon Alderman, program dir & film buyer: Thomas Kavanaugh, coml service mgr; Bob Peel, promotion mgr; Ray Owens, news dir; Albert H. Chismark, chief engr.
Washington atty: Haley, Wollenberg & Bader.

Bader. Radio affiliate: WHEN.

Radio affiliate: WHEN.

*WHTV (not on air; granted Sept 18, 1952; target date unknown) ch. *43, power 200 kw visual; antenna height—560 feet above average terrain, 532 feet above ground Address: State Education Dept., Albany. Permittee: U. of State of New York.

WSXR-TV (Feb. 15, 1950) ch. 3; power—100kw visual, 50kw aural; antenna height—1,000 feet above average terrain, 590 feet above ground.

Address: 1030 James St., zone 3. Phone: Granite 4-3911

Licensee: Newhouse Broadcasting Corp. (original owner).

Ownership. See "Newspaper Ownership" and Newhouse Newspaper Stations in "Group Ownership." Network: NBC-TV (primary) Rep Harrington, Righter Parsons Highest hour rate \$1,100. Color facilities: network, local film, local

Nides.
Video tape Ampex
Executives E R. Vadeboncouer, pres & gen
mgr, W Alford Ji, dir of sales, Fred I Leiger,
sales mgr
Washington atty: Dow, Lohnes & Albertson.
Radio affiliate. WSYR-AM-FM

TROY (see ALBANY)

UTICA, Oneida County-ROME, Oneida County (ch. 2—, *25+, 54—)

(ch. 2—, *25+, 54—)

WKTV (Dec. 1, 1949) (h. 2 power—26.3 kw visual antenna height—1,380 feet above average terrain 1,065 feet above ground Address P. O. Box. 386, Utica. Phone Redwood. 3-0404 TWX UT 80.34

Licensee Mid-New York Broadcasting Corp. (acquired station Feb. 20. 1959)

Ownership Paul Harron, 52.8%, Gordon Grav, 10%, Lawrence Biele, 5½%, and others Network NBC-TV (primary), ABC-TV (secondary)

Rep. H-R Television.

Color facilities network

Highest hour rate. \$550

Executives Gordon Gray, pres gen mgr & coml mgr, Daniel German, prog. dir. & film buyer, David D. Kuyk, local sales mgr, Ruth Schlanger, publicity mgr, film buyer, Stephen Purcell, merchandising mgr, Jack Durant, newseditor, DeForest T. Layton Jr, chief engr.

Washington atty: Hogan & Hartson.

Radio affiliate: WKAL Rome

WTMV (not on air; granted March. 13, 1958;

WTMV (not on air; granted March 13, 1958; target date unknown) ch 54; power—25.7kw visual; antenna height—170 feet below average terrain, 227 feet above ground.
Address. P. O Box 2853, Memphis, Tenn. Permittee: Malco Theatres Inc.
Ownership: See Malco Theatres Stations in "Group Ownership"

VAIL MILLS, Albany County (ch. 10)

VAIL MILLS, Albany County (ch. 10)

WTEN (Albany) (Oct 14, 1953) ch. 10;
power—144kw visual, 72 4kw aural; antenna
height—1,270 feet above average terrain, 1,356
feet above ground
Address' P. O. Box 10, Albany 1 Phone
Hobart 3-2225 TWX Troy 373
Licensee, Capital Cities Broadcasting Corp.
(acquired Nov. 3, 1954)
Ownership See Capital Cities Stations in
"Group Ownership"
Network: CBS-TV (primary)
Rep: Blair-TV.
Highest hour rate: \$900.
Executives Frank M Smith, pres & managing dir, Thomas S Murphy, gen mgr, William
J. Lewis, sales mgr; Charles G. Pogan, dir of operations & film buyer; Phil Beuth, prom
mgr, Daniel H Smith, vp & dir of engr,
Leonard Lavendol, chief engi.
Washington atty Hogan & Hartson.
Radio affiliate WROW Albany

WATERTOWN, Jefferson County (ch. 48) WCNY-TV (see Carthage).

NORTH CAROLINA

*Non-commercial educational.

AHOSKIE, Hertford County (ch. 53)

ALBEMARLE, Stanly County (ch. 53)

ASHEVILLE, Buncombe County (ch. 13-, *56-, 62+, 78)

WISE-TV (July 5, 1953) ch 62; power—24.1 kw visual, 12 kw aural; antenna height—417 feet above average terrain, 137.5 feet above ground.

Address. 92 Haywood St. Phone. Alpine 4-4448.
Licensee: WCOG Inc (acquired station Nov. 5, 1959)
Ownership: See Harold H. Thoms Stations in "Group Ownership."
Network: NBC-TV (primary), CBS-TV (secondary)

Network: NBC-1v (primary), ondary) Rep. Broadcast Time Sales. Highest hour rate: \$150 Executives: Harold H. Thoms, pres; Hugh McMillan, admin asst; John Randolph, chief

engr Washington atty Krieger & Jorgensen, Radio affiliate: WISE.

WLOS-TV (Sept. 18, 1954) ch. 13; power—
170 kw vsiual, 85 2 kw aural, antenna height—
2,850 feet above average terrain, 340 feet above ground
Address B. C. T. C. T.

Address P. O Box 2150 Phone Alpine 44321. TWX AV 80.
Licensee: Skyway Broadcasting Corp. (acquired station Aug. 21, 1958).
Ownership: See Wometco Enterprises Stations in "Group Ownership."
Network ABC-TV (primary)
Rep. Peters, Griffin, Woodward; James S.
Ayers (Southeast)
Color facilities network.
Highest hour rate. \$700
Video tape Ampex (2).
Executives Mitchell Wolfson, pres; Louis

Wolfson III, vp. Theodore A Eiland vp. gen mgr & film buyer, Saul Rozenweig vp & gen sales mgr, Mort Cohn, prog-prod mgr Julia Stamberger, bus mgr; Don Shepherd, prom dir; Leo Willette, news dir, George Spiague, chief engr, Russ Severin, mgr Greenville studios, Tom Burkhart, regional sales coordinatoi Washington attv Cohn & Marks Radio affiliate WLOS-AM-FM

BURLINGTON, Alamance County (ch. 63)

BURNSVILLE, Yancey County (ch. 18)

CHAPEL HILL, Orange County (ch. *4+)

*WUNC-TV (Jan. 8, 1955) ch. *4, power— 100kw visual, 60.3kw aural; antenna height— 990 feet above average terrain, 799 feet above

300 feet above average terrain, 799 feet above ground
Address U of North Carolina Phone.
Chapel Hill 8423.
Licensee Consolidated University of North Carolina (original owner).
Video tape Ampex.
Executives: William C Friday, pres, Consolidated U of North Carolina, Donald B Anderson, provost; William D Caimi hael Jr, vp and finance officer, Roy J Johnston, chairman, directorate of television and director of television, Raleigh John Young director of television, Chapel Hill; E W Young Ji director of television, Greensboro John R B Hawes Jr, prod mgr; Alan B MacIntyle, chiefengr

engr Radio affiliate: WUNC (FM).

CHARLOTTE, Mecklenburg County (ch. 3, 9+, 36+, *42+)

WBTV (July 15, 1949) ch 3 power—100 kw visual, 603 kw aural, antenna height—1090 feet above average terrain, 562 f et above

feet above average terrain, 562 f at above ground.

Address 1 Julian Price Place, Zone \ Phone: Edison 3-8833 TWX CE 295.

Licensee: Jefferson Standard Broadcasting Co (original owner)

Ownership See Jefferson Standard Life Insurance Co Stations in "Group Ownership" Also see "Newspaper Ownership"

Network CBS-TV (primary), ABC-TV (secondary)

ondary)

Network CBS-TV (primary), ABC-TV (secondary)
Rep CBS-Television Spot Sales.
Color facilities. network local film limit live, local slides
Highest hour rate: \$1,250
Video tape RCA (2)
Executives: Joseph M Bryan, pies Charles
H. Crutchfield, exec vp & gen mgr, J Robert
Covington, vp, research & prom, Kenneth I
Tredwell Jr. vp & managing dir; Thomas E.
Howard, vp engineering & general services;
Wallace Jorgenson, asst managing dir in chaige
of sales; Rosert L Rierson, prog operations
mgr, Nathan Tucker, asst prog operations mgr
& film buyer; John P Dillon, prom mgi Nelson
Benton, news mgr, Jack Burney, research mgi,
Frank Bateman, tech operations mgr
Washington atty: Kirkland, Ellis Hodson,
Chaffetz & Masters
Radio affiliate. WBT

WSOC-TV (April 28, 1957) ch 9 power—

Radio affiliate. WBT

WSOC-TV (April 28, 1957) ch 9 power—
316kw visual, 158kw aural; antenna height—
1,180 feet above average terrain, 1,973 feet above ground.
Address P. O Box 2536, zone 1 Phone:
Franklin 6-3401 TWX 483

Licensee Carolina Broadcasting Co (acquired station June 1, 1959).
Ownership: See Cox Stations in "Group Ownership." Also see "Newspaper Ownership."

Ownership." Also see "Newspaper Ownership."
Network ABC-TV (secondary), CBS-TV (secondary), NBC-TV (primary).
Reps: H-R Reps.
Highest hour rate: \$900.
Color facilities: network.
Executives Leonard Reinsch, pres Larry Walker, exec vp & gen mgr, C George Henderson, gen sales mgr, Robert N Provence prog dir & film huyer; William M. Scruggs Ji, prom mgr, Carroll McGaughey, news dir, L L. Caudle Jr., chief engr
Washington atty: Dow, Lohnes & Albertson.
Radio affiliate: WSOC-AM-FM.
WUTT (not on air. suspended operation but

wutv (not on air, suspended operation but has not turned in construction permit) ch. 36. Address: 329 South Blvd.
Permittee: Century Advertising Co
Ownership: Hugh A. Deadwyler, 49 54%;
Frank P. Larson Jr., 49.505%; Cecil J Hawes, 991%.

DURHAM, Durham County (ch. 11+, *40-, 46+.

WTVD (Sept 2, 1954) ch. 11; power—316 kw visual, 170 kw aural. antenna height—1,490 feet above average terrain, 1,502 feet above

ground
Address P. O. Box 2009 Phone 2-2111 TWX
Dham 5098
Licensee. Capital Cities Broadcasting Corp.
(acquired station April 1 1957)
Ownership: See Capital Cities Stations in
"Group Ownership"
Network: CBS-TV (primary), ABC-TV (sec-

Network CBS-TV (primary), ABC-1, condary)
Rep Petry
Color facilities network
Highest hour rate \$750
Executives Frank M Smith, pres, Harmon
L Duncan and Floyd Fletcher, co-gen mgrs;
Mike Thompson, coml mgr; Ernie Greup, film
buyer & prog dir; David Murray, prom mgr;
Jack Williams, news dir, Roy Fullen chief engr. Washington attv. Hogan & Hartson

Among Major

Southern TV Markets...

BRISTOL

JOHNSON CITY

KINGSPORT

is served "on a platter"

A Tri-City Sales Complex . . . Hub of a 37-county tv market encompassing:

- Population—1,257,100
- Income—\$1,209,699,000
- Sales—\$850,594,000

SRDS Consumer Market Data, July '60

WCYB-TV Offers

Twice as many average quarter-hour "homes reached" . . . 59% more net weekly circulation (ARB, 3/60) than the other competing station. See our Ad under Bristol, Va.-Tenn., and compare CPM

NBC

WCYB-TV

Channel 5 Bristol, Va.-Tenn.

Represented by: Headley-Reed

TV Stations CONTINUED

NORTH CAROLINA CONTINUED

ELIZABETH CITY, Pasquotank County (ch. 31+)

FAYETTEVILLE, Cumberland County (ch. 18-,

GASTONIA, Gaston County (ch. 48)

WTVX (not on air, granted April 7, 1954, target date unknown) ch 48.
Permittee: Air Pix Corp.

GOLDSBORO, Wayne County (ch. 34, 72)

GREENSBORO, Guilford County (ch. 2-., *51-, 57-; ch. 8 assigned July 30, 1958 on hyphenated basis to Winston Salem-High Point- Greensboro)

WFMY-TV (Sept 22, 1949) ch. 2; power—
100kw visual, 50kw aural; antenna height—
720 feet above average terrain, 759 feet above

720 feet above average terrain, 759 feet above ground.

Address: P O Drawer A Phone Broadway 4-0114 TWX 347.

Licensee Greensboro News Co (original owner)
Ownership Licensee publishes Greensboro News and Record (see "Newspaper Ownership"). Jefferson Standard Life Insurance Co. owns 16 66% of licensee (see Jefferson Standard Life Insurance Co. Ownership").
Network ABC-TV (secondary), CBS-TV (primary)
Rep Harrington Righter & Parsons Highest hour rate \$900.
Video tape Ampex Color facilities network.
Executives E B Jeffress, pres; Gaines Kelley, gen mgr, Richard W Holloway, coml mgr, T J Markham, prog dir & film buyer; Leo Derrick, prom mgr, Scott Jarrett, news dir, Doyle D Thompson, chief engr
Washington atty. Dow, Lohnes & Albertson.

WSJS-TV (See Winston-Salem, N. C.)

WSJS-TV (See Winston-Salem, N. C.)

GREENVILLE, Pitt County (ch. 9-)

GREENVILLE, Pitt County [ch. 9-]

WNCT (Dec 22, 1953) ch 9, power—316kw visual, 158kw aural, antenna height—860 feet above average terrain 873 feet above ground. Address P O Box 898 Phone Plaza 2-6181. TWX Greenville 8701

Licensee Carolina Broadcasting System (original owner)
Ownership See Carolina Broadcasting Stations in "Group Ownership" See also "Newspaper Ownership"
Network ABC-TV (secondary), CBS-TV (primary)

Network ABC-TV (secondary), CBS-TV (primary)
Ren Hollingbery
Highest hour rate \$450.
Video tape: Ampex
Color facilities network
Executives: Earl Westbrook, pres; A Hartwell Campbell, gen mgr & film buyer; Hank
Tribley, prog dir, John E. Clark Jr., coml mgr;
Bill Norwood, prog dir, Dave Mosier, news dir
& prom mgr, Heber Adams, chief engr.
Washington atty: Lyon Wilner & Bergson

HENDERSON, Vance County (ch. 52-)

HENDERSONVILLE, Henderson County (ch. 27) HICKORY, Catawba County (ch. 30-)

HIGH POINT, Guilford County (ch. 15+; for ch. 8, see Greensboro note)

JACKSONVILLE, Onslow County (ch. 16)

KANNAPOLIS, Cabarrus County (ch. 59+)

KINSTON, Lenoir County (ch. 45)

LAURINBURG, Scotland County (ch. 41-)

LUMBERTON, Robeson County (ch. 21+)

MOUNT AIRY, Surry County (ch. 55)

NEW BERN, Craven County (ch. 12+)

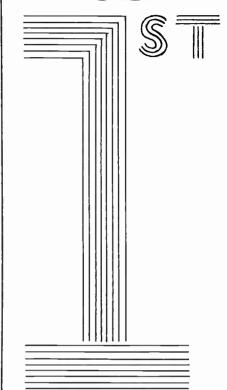
WNBE-TV (not on air; granted Feb 2, 1955; target date unknown) ch 13 (FCC show cause order pending to shift to ch 12).

Permittee Nathan Frank.

RALEIGH, Wake County (ch. 5, *22-, 28-)

WNAO-TV (ceased operation Dec. 31, 1957, but has not turned in construction peimit) (h 28 Address 2128 Western Blvd Permittee Sir Walter Tv Co Ownership: 14% owned by Raleigh News & Observer, and 125% by principals associated in ownership of WSEE-AM-TV Erie, Pa. (Erie News and Times). See "Newspaper Ownership."





AND BEST BUY IN THE RALEIGH-DURHAM MARKET IS

and ARB COVERAGE SURVEY **AUGUST 1960** SHOWS YOU WHY

WRAL-TV dominates North Carolina's second largest market daytime, nighttime, sign-on to sign-off.

WRAL-TV Weekly Total
Station "B" Weekly Total
WRAL-TV Daily Total
Station "B" Daily Total

240,100 228,000 169,800 156,700

Number of counties covered -WRAL-TV 48, Station "B" 42

channel 5 NBC Raleigh, North Carolina REPRESENTED BY: H-R TELEVISION, Inc.

WRAL-TV (Dec 1b, 195b) cn b; powel—
100 kw visual, 50 kw aural; antenna height—
1170 feet above average terrain, 1,156 feet
above ground
Address P. O. Box 9583. Phone: Vance 82511. TWX 5041
Licensee. Capitol Broadcasting Co. (original owner).

owner).
Ownership A. J. Fletcher, 765%; Fred
Fletcher, 125% and others
Network NBC-TV (primary), ABC-TV (sec-

nep: H-R Television Inc.
Color facilities. network, local film, local

Color facilities. network, local min, slides.
Highest hour rate. \$750.
Video tape: Ampex.
Executives: A J. Fletcher, pres; Fred Fletcher, vp & gen mgr; Fletcher Turner, coml mgr; George Hall, prog dir; Jim Riddle, film buyer; David Witherspoon, prom mgr; Bill Armstrong, news dir; Virgil Duncan, chief engr.
Washington atty. Spearman & Roberson.
Radio affiliate: WRAL-AM-FM.

ROANOKE RAPIDS, Halifax County (ch. 30+) ROCKY MOUNT, Edgecomb County (ch. 50+)

SALISBURY, Rowan County (ch. 80)

SANFORD, Lee County (ch. 38)

INTERESTED IN BUYING OR SELLING ONE OF THE 17 TV 46 FM 147 AM STATIONS* OPERATING IN NORTH CAROLINA CONTACT THE NEAREST OFFICE OF-HAMILTON - LANDIS

& Associates, Inc.—Nationwide Brokers THE NEAREST OFFICE TO NORTH CAROLINA

1737 De Sales St., N.W., Washington, D. C. EX 3-3456

As of August 1, 1960

SHELBY, Cleveland County (ch. 39)

SOUTHERN PINES, Moore County (ch. 49)

STATESVILLE, Iredell County (ch. 64-)

WASHINGTON, Beaufort County (ch. 7)

WITN (Sept. 28, 1955) ch. 7, power—316kw visual, 160kw aural, antenna height—860 feet above average terrain, 921 3 feet above ground Address' P. O Box 468. Phone. Whitney 6-3131. TWX WASH 8708
Licensee North Carolina Television Inc

Address: P. O Box 468. Phone. Whitney 6-3131. TWX WASH 8708
Licensee North Carolina Television Inc (original owner)
Ownership' W. R. Roberson Jr. and family, 64%; William S Page, 25%; William E. Barnes, 10%, and others. Mr. Page owns 80% of WELS Kinston, N C, the licensee of which owns WGOL Goldsboro, N C.
Network' NBC-TV (primary)
Rep. Headley-Reed; Ayres (south).
Highest hour rate \$400.
Color facilities network
Executives' W. R. Roberson Jr, pres & gen mgr. T H Patterson, executive vp, G. Earl Broome, comi mgr; Hal Wilson, operations dir; Clint Faris, news dir; Harvey Mason, chief engr; Bob McCoy, prod mgr; Verla K. Clark, sales prom mgr.
Washington atty: Roberts & McInnis.
Radio affiliate WRRF.

WILMINGTON, New Hanover County (ch. 3-, 6, 29-, *35+)

6, 29—, *35+)

WECT (April 9, 1954) ch. 6; power—100 kw visual, 62 kw aural; antenna height—940 feet above average terrain, 997 feet above ground Address: 205 W. Shipyard Blvd. Phone: Roger 3-4666. TWX WM 81.

Licensee. Atlantic Telecasting Corp. (acquired station Oct 1957)

Ownership Carolina Broadcasting System Inc., 30% (licensee of WNCT[TV] Greenville, N. C.), Dan D Cameron, trustee for MacMillan and Cameron Co., 30%; J W Jackson, 10%, J S Brody. 15 02%, and Leo Brody, 14 98%. (The Brodys own WGNI Wilmington). (See Carolina Broadcasting Stations in "Group Ownership." Also see "Newspaper Ownership.)

Ownership." Also see "Newspaper Ownership.)
Network' NBC-TV (primary), ABC-TV (secondary), CBS-TV (secondary)
Rep: Weed Television; James S Ayres Co. (Southeast)
Color facilities network.
Highest hour rate \$425
Video tape: Ampex
Executives' Dan D. Cameron, pres; Claud O'Shields, gen mgr & natl sales mgr; C D Martin Jr., local sales mgr, Wayne Jackson, prog dir & film buyer; Ben McDonald, news dir; E. I. Herring Jr, chief engr
Washington atty. Lyon, Wilner & Bergson.

WILSON, Wilson County (ch. 56)

WINSTON-SALEM, Forsyth County (ch. 12, 26+, *32-; for ch. 8, see Greensboro note)

WSJS-TV (Sept. 30, 1953) ch. 12; power—316 kw visual, 195 kw aural, antenna height—2,000 feet above average terrain, 692 feet above ground.

feet above average terrain, 692 feet above ground.

Address P. O Box 3018. Phone Park 5-2311

TWX W Sal 370

Licensee Triangle Broadcasting Coip (original owner).

Ownership: Piedmont Publishing Co., 100%. Picdmont publishes Winston-Salem Jouinal and Twin City Sentinel, is controlled by Gordon Gray, assistant to President Eisenhower. Also see "Newspaper Ownership."

Network NBC-TV (pilmary)

Rep: Peters, Griffin, Woodward.

Color facilities network

Highest hour rate \$750

Executives. Harold Essex, pres & gen mgr, Harry B. Shaw, vp for sales, Phil Hedrick, vp for operations, John Comas, exec prog dir, Carl Wiegold, film mgr, F. O Carver, dir news & public affairs; Richard Bairon, asst to gen mgr Washington atty. Fly, Shuebruk, Blume & Gaguine.

Padio affairate WSIS-AM-FM

Gaguine.
Radio affiliate: WSJS-AM-FM.

wtob-tv (suspended operation May 1957, but has not returned construction permit) ch 26.
Address P O Box 5176, Ardmore Station. Permittee. Winston-Salem Broadcasting Co. Ownership See Winston-Salem Broadcasting Co stations in "Group Ownership"

NORTH DAKOTA

*Non-commercial educational

BISMARCK, Burleigh County (ch. 5, 12-, 18, *241

KBMB-TV (Nov. 19, 1955) ch. 12, power—89 lkw visual, 44 7kw aural, antenna height—400 feet above average terrain, 213 teet above ground

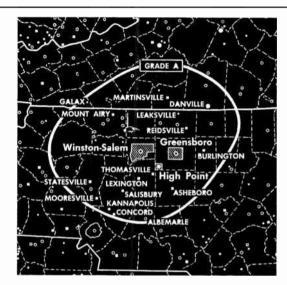
Address P O Box 358, 15th St N Phone: Capitol 3-9197
Licensee. North Dakota Broadcasting Co. (original owner).
Ownership. See North Dakota Broadcasting Co Stations in "Group Ownership"
Network ABC-TV. Rcp Weed
Highest hour rate \$150. Sold in combination with KXJB-TV Valley City, N. D.
Color facilities network
Executives John W. Boler, pies, Howard
Morris, resident mgr
Washington atty Plince, Taylor & Crampton

KFYR-TV (Dec 19 1953) ch 5 power—
100kw visual, 50kw aural, antenna height—
500 feet above average teriain, 667 feet above
ground
Address Broadway at Fourth Phone:
Capitol 3-0900 TWX BM 8115
Licensee Meyer Broadcasting Co (original owner)

owner)
Ownership See Meyer Broadcasting Co. Stations in "Gloup Ownership"

SPEND YOUR

more profitably in North Carolina



where WSJS Television has more GRADE A COVERAGE for the biggest market

IN NORTH CAROLINA'S TOP METROPOLITAN MARKET -

FACT: WSJS-Television's Grade A Coverage serves more people (1,410,700) than any other

FACT: WSJS-Television's Grade A Coverage serves a greater retail sales area (\$1,396,079,-000) than any other station.

FACT: WSJS-Television's Grade A Coverage reaches more consumer income (\$1,827,286,000) than any other station.

FACT: WSJS-Television's City Grade Coverage serves more large cities (14 over 6000 population) than any other station.





Channel 12

VA

N C.

Winston-Salem / Greensboro

PETERS, GRIFFIN, WOODWARD, INC.—Reps.

NORTH DAKOTA CONTINUED

Network: ABC-TV (secondary), NBC-TV

Network: ABC-TV (secondary), NBC-TV (primary).
Rep. Blair Television Assoc.; Harry S. Hyett & Co. (Minneapolis)
Highest hour rate \$350 (with satellites).
Color facilities: network
Executives: William A. Ekberg, pres & gen mgr, A. L. Anderson, gen sales mgr, Cal Culver, station mgr, C. Wayne Turner, production dir & prom mgr; Larry Mills, news dir; Ivar Nelson, chief engr
Washington alty Hogan & Hartson
Radio affiliate: KFYR.

BOTTINEAU, Bottineau County (ch. 16+)

CARRINGTON, Foster County (ch. 26-)

DEVILS LAKE, Ramsey County (ch. 8+, 14-)

DICKINSON, Stark County (ch. 2+, 4, *17)

KDIX-TV (Oct 15, 1956) ch 2; power—26 3kw visual, 13kw aural, antenna height—840 fect above average terrain, 621 feet above ground Addless: Box 1152, Phone: 224-5133, TWX 8153

Licensee Dickinson Radio Assn (original

owner)
Ownership Dr P J Weir 1105%, F P
Whitney 1163%, W O Rabe 1163%, W K
Johnson 1066%, P. J Baseflug, 585%, and
O F Burda, 469%
Network CBS-TV (primary)
Rep Hal Holman Co, William Hurley
(Minneapolis)
Highest hour rate \$175

(Mindeanons)

Highest hour rate \$175

Executives Dr. P J Weir, pres, Stanley
Deck, gen mgr

Washington atty Eugenc L Burke
Radio affiliate KDIX

FARGO, Cass County (ch. 6, 11+, *13, *34-, 40)

FARGO, Cass County (ch. 6, 11+, *13, *34-, 40)

WDAY-TV (June 1, 1953) ch 6, power—
100 kw visual; antenna height—1,150 feet above average terrain, 1,206 feet above ground.
Addiess: 207 N 5th St. Phone: Adams 2-3371. TWX FG 182

Licensee: WDAY Inc. (original owner)
Ownership: N D. Black Jr. and family. Mr Black is president-publisher of the Fargo Forum and Moorehead (Minn.) News Also see "Newspapei Ownership"
Network NBC-TV (primary).
Rep: Peters, Griffin, Woodward Highest hour rate \$600 Color facilities. nctwork Executives Tom Barnes, gen mgr; Jack Lester coml mgr Ken Kennedy, prog dir & film buver, Roy Pedcisen, prom mgr, Normand Schiader news dir, Julius Hetland, technical dir Washington atty Segal & Marmet. Schlader hers condition of the Marmet washington atty Segal & Marmet. Radio affiliate WDAY

Radio affiliate. WDAY

RXGO-TV (Oct. 11, 1959) ch 11; power—29 05 kw visual, 14 55 kw aural, antenna height—392 feet above average terrain, 416 feet above ground.

Addics 400 W. Main St Phone Adams 5-4461 TWX 260.

Licensee: North Dakota Broadcasting Co. Ownership See North Dakota Broadcasting Co. Ownership See North Dakota Broadcasting Co. Stations in "Group Ownership."

Network: ABC-TV** (primary).

Rep Weed.

Evecutives: John Boler, pres & gen mgr; Connie Blackstead, prog dir, film buyer & prom mgr, Arv Johnson, news dir; Ozzie Oren, Washington atty: Plince, Taylor & Crampton

Radio affiliate KXGO

GRAFTON, Walsh County (ch. 17)

GRAND FORKS, Grand Forks County (ch. *2, 10)

KNOX-TV (Dec 11, 1955) ch 10, power—28 2 kw visual 141 kw aural; antenna height—220 feet above average terrain, 252 feet above ground

feet above average terrain, 252 feet above ground
Address P O. Box 1110. Phone: 4-4611,
Licensee Community Television Corp. (acquired station Oct. 4, 1957).
Ownership Controlled by Community Radio Corp. (KNOX Grand Forks), which is owned by Donald Schroeder (administrator estate of Elroy H Schroeder), 25.1%; Harry Rice, 7.6% individually and 42 2% as administrator, estate of Adolph Lund; Arthur Tweet, 24 3%; Robert C. Lukkason, 0 4%, and Lorraine Lund, 0 4%. (See Community Radio Stations in "Group Ownership.")
Network NBC-TV (primary)
Rep Meeker; Wayne Evans (Minneapolis).
Color facilities: network
Highest hour rate \$200
Executives: Harry Rice, pres; Robert C. Lukkason, gen mgr & film buyer; Jack French, coml mgr, Charles K Bundle, operations dir;

PAGE A-74 • 1960 BROADCASTING YEARBOOK

Edward Agre, prom mgr; Boyd Christenson, news dir; David Chumley, chief engr.
Washington atty: Lyon, Wilner & Bergson.
Radio affiliate: KNOX.

HARVEY, Wells County (ch. 22+)

JAMESTOWN, Stutsman County (ch. 7-, 42)

LISBON, Ransom County (ch. 23)

MINOT, Ward County (ch. *6+, 10-, 13-)

KMOT (Jan. 21, 1958) ch 10, power—29 5kw visual, 14 8kw aural, antenna height—450 feet above average terrain, 438 feet above ground Address. Broadway at Fourth, Bismarck, N. D. Phone: Capitol 3-0900. TWX BM 8115. Licensee. Meyer Broadcasting Co. (original owner).

Ownership See Meyer Broadcasting Co. Stations in 'Group Ownership.''
Network: ABC-TV (secondary), NBC-TV

Network: ABC-1v (Secondary), (primary).
Rep. Blair Television Assoc.; Harry S. Hyett & Co. (Minneapolis)
Highest hour rate Sold in combination with parent station, KFYR-TV Bismarck, N. D Executives. Curt Sorbo, resident mgr; Mert Johnsrud, prog dir, Ole Orson, station engi Washington atty Hogan & Hartson

Washington atty Hogan & Hartson

R*MC-TV (April 1, 1953) ch 13, power—
245 kw visual, 120 kw aural, antenna height—
1,118 feet above average teriain, 1053 feet
above ground.
Address P O. Box 1712. Phone Temple 82104. TWX 8205

Licensee KXMC-TV Inc (acquired station
Dec 1, 1959).
Ownership Chester Reiten, 21%, Lloyd R.
Amoo, 15 75%, W. L. Hurley, 15 75%, North
Dakota Bestg Co, 47 5%. (See North Dakota
Bestg Co stations in "Group Ownership")
Network. CBS-TV (primary), ABC-TV (secondary)
Rep Weed Television, Wm Huiles (Minneapolis), Andy McDermott (Toronto).
Highest hour rate \$250
Executives Chester Reiten, pres, gen mgr & film buyer, Henry Beuchler, coml mgr, Rodney
Romine, piog dir, John Williams, news dir,
Henry Haeusler, chief engi
Washington atty Prince, Taylor & Crampton

NEW ROCKFORD, Eddy County (ch. 20+)

PEMBINA, Pembina County (ch. 12)

KCND-TV (not on air, granted July 18, 1956; target date unknown) ch 12, power—23 kw visual, antenna height—1,400 feet above average terrain, 1,438 feet above ground.

Permittee Community Radio Corp. (See Community Radio Stations in "Group Ownershin")

RUGBY, Pierce County (ch. 38-)

VALLEY CITY, Barnes County (ch. 4-, 32-)

KXJB-TV (July 12, 1954) ch 4; power—100kw visual, 57.5kw aural, antenna height—1,090 feet above average terrain, 1,085 feet above ground Address 4000 W Main Ave, Fargo, N. D. Phone Adams 5-4461 TWX 260 Licensee North Dakota Broadcasting Co. (original owner).

Address 4000 W Main Ave, Fargo, N. D. Phone Adams 5-4461 TWX 260
Licensee North Dakota Broadcasting Co. (original owner).
Ownership See North Dakota Broadcasting Co Stations in "Group Ownership"
Network: CBS-TV (primary).
Rep Weed.
Highest hour rate \$625
Color facilities: network, local film, local slides
Video tape: Ampex
Executives John W Boler, pres & gen mgr, Jim McGuire, coml mgr, Connie Blackstead, prog dir, film buyer & prom mgr; Jim Rohn, news dir, Robert Ridgeway, chief engr.

WAHPETON, Richland County (ch. 45+)

WILLISTON, Williams County (ch. 8-, 11-, *34+)

KUMV-TV (Feb 11, 1957) ch 8, power—93 3 kw visual, 51.3kw aural; antenna height—1,060 feet above average terrain, 874 feet above ground

Address: Broadway at Fourth, Bismarck, N. D. Phone Capitol 3-0900, TWX BM 8115
Licensee, Meyer Broadcasting Co. (original

Ownership: See Meyer Broadcasting Co. (original owner)
Ownership: See Meyer Broadcasting Co Stations in "Group Ownership."
Network: ABC-TV (secondary), CBS-TV (secondary), NBC-TV (primary).
Rep: Blair Television Assoc.; Harry S Hyett & Co. (Minneapolis).
Highest hour rate: Sold in combination with parent station KFYR-TV Bismarck, N. D.
Executives: Les Kleven, station mgr; Oscar Halvorson, station engr.
Washington atty: Hogan & Hartson.

OHIO

*Non-commercial educational.

AKRON, Summit County (ch. 49+, *55-, 61+)

WAKR-TV (July 19, 1953) ch 49; power—
110 kw visual; antenna height—370 feet above average terrain, 488 feet above ground.
Address 853 Copley Rd, Zone 20. Phone:
Portage 2-8811 TWX AK 484
Licensee Summit Radio Corp. (original owner).

er).
Ownership' Viola G Berk and family, 55%;
Beacon Journal Publishing Co. (Akron BeaconJournal), 45% John S Knight owns Akron
Beacon-Journal (See "Newspaper Ownership"
and John S Knight Stations in "Group Ownership.")
Network ABC-TV (primary)

and John S Knight Stations ...
ship.")
Network ABC-TV (primary).
Rep: McGavren Tv
Highest hour rate: \$300.
Executives: S. Bernard Berk, pres; Roger G.
Berk, vp, gen mgr & film buyer, Kenneth M.
Keegan, vp sales; Robert I. Bostian, prog &
prod mgr; Harold Hageman, news dir, Irwin L
Knopp, chief engr.
Washington atty: Kirkland, Ellis, Hodson,
Chaffetz & Masters
Radio affiliate WAKR-AM-FM

ASHTABULA, Ashtabula County (ch. 15)

WICA-TV (not on air, suspended operation ut has not turned in construction permit)

but has not turned in constitution of the ch. 15.

Address P O Box 372

Permittee WICA Inc
Ownership: D C. Rowley, 52%; Olive D.
Rowley and family, 48% Also see "Newspaper Ownership."

Radio affiliate: WICA-AM-FM

ATHENS, Athens County (ch. 62-)

BELLEFONTAINE, Logan County (ch. 63)

BOWLING GREEN, Wood County (ch. *70)

CAMBRIDGE, Guernsey County (ch. 26)

CANTON, Stark County (ch. 29)
WTLC (not on air granted March 22, 1956;
target date unknown) ch 29
Address 324 Market Ave. S
Permittee Tri-Cities Telecasting Inc. See
"Newspaper Ownership"

CHILLICOTHE, Ross County (ch. 56+)

CINCINNATI, Hamilton County (ch. 5--, 9, 12, *48—, 54—, 74—)

*WCET (July 1954) ch 48, power—151 kw visual, 813 kw aural; antenna Height—490 feet above average terrain, 583 feet above ground Address 2222 Chickasaw St, Zone 19. Phone Dunbar 1-4033.

Dunbar 1-4033.

Licensee Greater Cincinnati Television Educational Foundation (original owner)

Video tape Ampex
Executives Uberto T Neely, gen mgr;
Charles Vaughan, prog dir; John Morris, prod dir, Fred Thomas, community relations & public relations dir; James R. Leonard, chief engr.

WCIN-TV (not on air, granted May 14, 1953, target date unknown) ch. 54.
Address 3301 Beekman St
Permittee Robert W Rounavsille.
Ownership See Robert W Rounavsille stations in "Group Ownership"

WCPO-TV (July 26, 1949) ch. 9, power—309kw visual, 158kw aural; antenna height—660 feet above average terrain, 545 feet above ground.

Address: 2345 Symmes St., zone 6. Phone: University 1-9000. TWX CI 327
Licensee: Scripps-Howard Radio Inc. (original owner)
Ownership See "Newspaper Ownership" and Sciipps-Howard Stations in "Group Ownership"
Network: ABC-TV (primary)
Rep Blair-Ty
Color facilities network
Highest hour rate \$1,400
Executives Jack R Howard, pres; M. C.
Watters, vp & gen mgi Earl Corbett, comi mgr, Marion Finney, natl sales mgr, John Clark prog dir, Glenn C. Miller, film buyer; Vera Schulte, prom mgr; Paul Adams, chief engr

engr Washington atty: Dempsey & Koplovitz. Radio affiliate WCPO-AM-FM.

WKRC-TV (April 4, 1949) ch 12, power—316 kw visual, 158 kw aural; antenna height—590 feet above average terrain, 523 feet above

590 feet above average terrain, 523 feet above ground
Address 1906 Highland Ave, Zone 19. Phone: Garfield 1-1750. TWX CI 554.
Licensee: Taft Broadcasting Co. (acquired station July 1, 1959).
Ownership: See Taft Stations in "Group Ownership."
Network CBS-TV (primary).
Rep: Katz.
Color facilities network.
Highest hour rate; \$1,300.
Executives: Hulbert Taft Jr., pres; Joseph W. McGough, gen mgr & film buyer; Charles P. Dwyer, asst gen mgr; Paul Shumate, prog dir; Shirley Dunham, prom mgr; Fitz P. Boisseau, news dir; Hugh LaCross, Chief engr.
Washington atty: Bernard Koteen.
Radio affiliate WKRC-AM-FM



Every important food chain uses WDAY-TV, Fargo!

These four big food chains make approximately 75% of ALL the retail food sales in the big WDAY-TV area—and that 75% equals nearly \$116,000,000 per year!

Advertising isn't the whole answer, of course, because the Fargo area is a fabulous one. But it is significant that the four important food chains in the area all use WDAY-TV on a year-'round basis.

Certainly you can be sure that the biggest merchants in North Dakota know a lot about the best media values! Ask PGW for all the facts!

WDAY-TV

FARGO, N. D. ● CHANNEL 6



Affiliated with NBC

PETERS, GRIFFIN, WOODWARD, Inc. Exclusive National Representatives



Jane Johnston speaks for Red Owl on the Red Owl Theatre on WDAY-TV



Bill Weaver speaks for Super Valu in their very heavy spot schedule on WDAY-TV



Carol Olson speaks for Fairway-Super Fair in the Phil Silvers Show on WDAY-TV



Glen Hanson speaks for Piggly Wiggly on "Bold Venture" on WDAY-TV

OHIO CONTINUED

WLWT (Fcb 9, 1948) ch 5 power—100 kw visual 50 kw aural, antenna height—680 feet above average terrain, 583 fect above ground Addiess 140 W Ninth St., Zone 2 Phone Cherry 1-1822 TWX CI 376
Licenset Crosley Broadcasting Corp (original owner)

Crosley Broadcasting Corp (original owner)

Ownership See Crosley stations in "Group Ownership"

Network NBC-TV (primary)

Rep WLW Sales (New York, Chicago, Cleveland), Bomar Lowrance & Assoc. (Atlanta, Dallas) NBC Spot Sales (Detroit, San Francisco Los Angeles)

Color facilities network and local live. Highest hour rate \$1500

Video tape Ampex (color)

Executives James D Shouse, chmn of board, R E Dunville, pres and gen mgr, John T Murphy, vpt. K T Murphy, vp & treas Steve Crane sales mgr, Al Bland, vp prog, Abe Cowan prog dir, Jack Frazier sales prom dir, Tom Storev film buyer, Matjorie Kemme, prom mgr, Richard Fischer, news dir, R J Rockwell, vp-dir of eng, Howard Lepple, tv tech adm

Washington atty Hogan & Hartson. Radio affiliate WLW

WNOP-TV (See Newport, Ky)

CLEVELAND, Cuyahoga County (ch. 3, 5+, 8, 19, *25+, 65+)

KYW-TV (1948) ch 3, power—100kw visual. 50kw aural antenna height—1 000 feet above average terrain, 906 feet above ground Address 1403 E 6th St NE, zone 14. Phone Cherry 1-0942 TWA CV 52 Licensee Westinghouse Broadcasting Co Ownership See Westinghouse Stations in "Group Ownership" Network NBC-TV Rep Tv Advertising Representatives Highest hour rate \$2,200. Viceo tape Ampex

Highest hour rate \$2,200.
Video tape Ampex
Executives Donald H McGannon, pres
Frank Tooke vp., George H Mathiesen gen
mgi Albert P Krivin, sales mgr, Virgil Wolff,
asst sales mgi Chet Collier, prog mgr, Gene
Godt, adv & prom mgr, S V Stadig, chief engi Radio affiliate KYW-AM-FM

WERE-TV (not on air, target date unknown)

WERE-TV (not on air, target date unknown) ch. 65.
Address 1501 Euclid Ave, zone 15 Phone Superior 1-9600 TWX CV 718
License Cleveland Broadcasting Inc (original owner)
Ownership Ray T Miller and family, 376%, Herbeit Gleitz 7% Donald W Hornbeck 776%, Hugh M O'Neill 4%, Marian Jean Kendall 35% Anna Maud Saddlington, 35%, l'aul (Aiken 325% and otners
Evecutives Ray T Miller Jr, pres Richard M Klaus, gen mgr, Guy Hairis program du, Harry Dennis, chief engr
Washington atty Spearman & Roberson Radio affiliate WERE-AM-PM

WEWS (Dec 17, 1947) ch 5, power—933 kw sual 603 kw aural, antenna height—1,020 et above average teriain, 851 feet above

feet above average teriain, 851 feet above ground
Address 3001 Euclid Ave, Zone 15 Phone Hendelson 2-1500. TWX CV 11
Licensee Scripps-Howard Radio Inc (original owner)

inal owner)
Ownership See "Newspaper Ownership" and Scripps-Howard Stations in Group Owner-

Scripps-Howard Stations in Group Ship'
Network ABC-TV (primary)
Rep Blair TV
Color facilities network
Highest hour rate \$1,900
Video tape Ampex (2)
Executives Jack R Howard pres James C
Haniahan, gen mgr, Donald L Perris, asst gen
mgr, Jav S Kerekes, natl adv mgr, Peter
Hinka, Ohio adv sales mgr, Ernest E Sindelar,
operations dir, John J Richards, film buyer,
Jack M Perkins, news editor, J B Epperson,
engineering vp, James E Bloyd, chief engr
Washington atty Dempsey & Koplovitz

WJW-TV (Dec. 19, 1949) ch 8, power—302 kw visual 182 kw aural, antenna height—1,000 feet above average terrain, 775 feet above ground

feet above average terrain, 775 feet above ground
Address 1630 Euclid Ave, Zone 15. Phone Towei 1-6060 TWX CV 207
Licensee Storer Broadcasting Co (acquired station Nov 15, 1954)
Ownership See Storer Broadcasting Co. Stations in 'Gioup Ownership' Also see "Newspaper Ownership"
Network CBS-TV (primary).
Rep Katz
Color ficilities network
Highest hour rate \$2,200
Video tape Ampex (2).
Executives George Storer, pres, Ben Wickham, managing dir, Frank Barron, gen sales mgr, John Kelly, nati sales mgr, Robert Marshall, prog dir & film buyer, Joseph Mertens, prom mgr. Ted Anthony, sales prom dir, Kenneth Aimstrong, news dir, Harold Brinkman, chief engi
Washington atty Jones & Zwicky.
Radio affiliate: WJW-AM-FM.

PAGE A-76 • 1960 BROADCASTING YEARBOOK

PAGE A-76 • 1960 BROADCASTING YEARBOOK

COLUMBUS, Franklin County (ch. 4-, 6+, 10+, *34, 40--)

WBNS-TV (Oct 5, 1949) ch 10; power—316 kw visual, 191 kw aural, antenna height—710 feet above average terrain, 839 feet above

Address. 33 N High St, Zone 15. Phone: Capitol 8-4501 TWX CL 342 Licensee. Dispatch Printing Co (original

Ownership Owned by the Wolfe family. Dispatch Printing Co publishes Ohio State Journal and Columbus Dispatch Also see "Newspaper (Iwnership)"

and Columbus Dispatch Also see "Newspaper Ownership"
Network CBS-TV (primary)
Rep Blair Tv
Color facilities network
Highest hour rate \$1,200
Executives H Preston Wolfe, pres; Richard
A Borel, dir of tv, Robert D Thomas, sales
dir, John A Haldi, prog dir, Betty Dixon, film
buyer Jack Dorr, prom mgr, Richard Howell,
news dir, Lester H Nafzger, chief engr
Washington atty Dow, Lohnes & Albertson
Radio affiliate WBNS-AM-FM
WILWC (April 3 1949) ch 4 power—100 kw

Washington alty Dow, Lonnes & Albertson Radio affiliate WBNS-AM-FM

WLWC (April 3, 1949) ch 4, power—100 kw visual, 50 kw aural, antenna height—440 feet above average terrain 756 feet above ground Addiess 3165 Olentangy River Rd. Phone Amherst 3-5441. TWX CL 397

Licensee Crosley Broadcasting Corp (original owner)
Ownership: See Crosley Broadcasting Corp. Stations in "Group Ownership"
Rep WLW Sales (New York, Chicago, Cleveland, Cincinnati) Bomar Lowrance & Assoc (Atlanta and Dallas), NBC Spot Sales (Detioit, Los Angeles, San Francisco)
Color facilities network
Highest hour rate \$1,100
Executives Walter E Bartlett, gen mgr; Richaid E Reed, sls mgr, Bud Gillis, prog dir & film buyer, Mervin A Durea, prom mgr; Hugh DeMoss, news dir, Charles B. Sloan, chief engr

washington atty Hogan & Hartson.

*WOSU-TV (Feb 20, 1956) ch 34; power—
219kw visual, 115kw aural, antenna height—
560 fcet above average terrain, 593 feet above

560 fcet above average terrain, 593 feet above ground
Address 2470 North Star Road, zone 21.
Phone Cypress 3-1641
Licensee Ohio State U (original owner).
Video tape Ampex
Executives Novice G Fawcett, pres, Richard B Hull, dir radio & television broadcasting; William H. Ewing, assoc dir for programming; Harold Gorsueh, tv technical supervisor, David Avers prod & prog mgr
Radio affiliate WOSU-AM-FM
WTVN-TV (Aug. 30, 1949) ch 6, power—100 kw visual, 50 kw aural, antenna height—570 feet above average terrain, 613 feet above ground
Address 753 Haimon Ave, zone 23 Phone: Capital 8-5801. TWX CL 87
Licensee Taft Broadcasting Co (acquired station Feb 25, 1953)
Ownership See Taft stations in "Group Ownership" Network ABC-TV (primary).

Ownership See Taft stations in "Group Ownership"
Network ABC-TV (primary).
Rep Katz Agency
Highest houi rate \$1,200
Executives Hulbert Taft Jr, pres; Sam T
Johnson, gen mgr & film buyer, Fred von Stode, natl coml mgr, Bill Zimmerman, local coml mgr; Joseph A Jenkins, prog dir, Harry Mohr, prom mgr, Earl Green, news dir; Raymond E. Owen, chief engr
Radio affiliate WTVN-AM-FM

COSHOCTON, Coshocton County (ch. 20)

INTERESTED IN BUYING OR SELLING ONE OF THE 72 FM 94 AM

STATIONS* OPERATING IN

OHIO

CONTACT THE NEAREST OFFICE OF-HAMILTON-LANDIS

& Associates, Inc.—Nationwide Brokers

THE NEAREST OFFICE TO OHIO IS-

1714 Tribune Tower, Chicago—DElaware 7-2754 As of August 1, 1960

DAYTON, Montgomery County (ch. 2, 7+, *16+,

22+)

WHIO-TV (Jan. 26, 1949) ch. 7; power—
200 kw visual, antenna height—1,140 feet above average terrain, 1,096 feet above ground.
Address. 1414 Wilmington Ave, zone 1.
Phone: Clearwater 4-5311. TWX DY 116.
Licensee Miami Valley Broadcasting Corp. (original owner)
Ownership See James M. Cox stations in "Group Ownership" Also see "Newspaper Ownership"
Nctwork CBS-TV (primary).
Rep Hollingbery.
Color facilities network.
Executives James M. Cox Jr., pres, J.
Leonard Reinsch, executive director; Robert H Moody, exec vp & gen mgr, Stan Mouse,

coml mgr; Chuck Gay, prog dir, film buyer & piom mgr, Tom Frawley, news dii; Ernest L. Adams, chief engr.
Washington atty Dow, Lohnes & Albertson.
Radio affiliate. WHIO-AM-FM.

WLWD (March 15, 1949) ch. 2; power—100 kw visual, 50 kw aural; antenna height—510 feet above average terrain, 459 feet above ground

ground
Address' Zone 1. Phone. Axminster 3-2101.
TWX DY118.
Licensee Crosley Broadcasting Corp (original owner)
Ownership' See Crosley Broadcasting Corp.
Stations in "Group Ownership."
Network ABC-TV (primary), NBC-TV (primary)

Network ABC-TV (primary), ABC and mary)
Rep WLW Sales (New York, Chicago, Cleveland, Cincinnati); Bomar Lowrance & Assoc Color facilities, network,
Highest hour rate \$1,200.
Executives Robert E Dunville, pres, George J Gray gen mgr & film buyer, Dale A Smith, coml mgr, Paul Law, program dir, Doiothy A Sanders, promotion mgr, Ed Hamlyn, news dir; Robert Wehiman, chief engr
Washington atty. Hogan & Hartson

WONE-TV (not on air, target date unknown)

ch 22
Address 380 W First St., zone 2 Phone:
Baldwin 4-6501.
Licensee Skyland Broadcasting Corp
Ownership. Ronald B. Woodyard, 29 1%;
Loren M. Berry, 16 71%; Gustav Hirsch 16 71%;
Fred L Krumholtz, 4 55%, William E Stocklein, 5 33% and others. Mr Berry owns 21 21% of WEOL-AM-FM-TV Elyria, Ohio, and 11 5% of WKO-AM-FM Columbus, Ohio, Mr.
Hirsch owns 7.9% of WEOL stations and 17 5% of WVKO stations
Radio affiliate WONE

DEFIANCE, Defiance County (ch. 43)

FINDLAY, Hancock County (ch. 53)

FREMONT, Sandusky County (ch. 59+)

GALLIPOLIS, Gallia County (ch. 72)

HAMILTON-MIDDLETOWN, Butler County (ch.

LANCASTER, Fairfield County (ch. 28-)

LIMA, Allen County (ch. 35-, 73)

WIMA-TV (March 1953) ch. 35, power—218 8 kw visual, 119 kw aural, antenna height—340 feet above average terrain, 348 feet above

ground
Address 1421 Rice Ave. Phone: Capital
5-3010 TWX 195
Licensee WLOK Inc. (original owner).
Ownership Parent firm is Northwestern
Ohio Bestg. Corp. (licensee of WIMA-AM-FM
Lima) which is owned by George E. Hamilton,
45 5%; Suzanne Hamilton Stewart, 4 5%; R. W.
Mack and family, 43%; Franklin Mack, 7%.
Network ABC-TV (secondary), NBC-TV
(primary)

Network ABC-TV (Secondary), (primary)
Rep McGavren.
Color facilities network.
Highest hour rate \$200
Executives G E Hamilton, pres, R W.
Mack, gen mgr, Jack Spring, coml mgr & film
buyer, Sam Fitzsimmons, prog dir, Gene Rockwell, news dir, M J Lamb, chief engr
Washington atty Bingham, Collins, Porter &
Kistler. Kistler. Radio affiliate WIMA-AM-FM

LORAIN, Lorain County (ch. 31-)

MANSFIELD, Richland County (ch. 36+)

WTAP-TV (see Parkersburg, W. Va).

MARIETTA, County

MARION, Marion County (ch. 17-)

MASSILLON, Stark County (ch. 23+) MIDDLETOWN (See Hamilton)

MOUNT VERNON, Knox County (ch. 58)

NEWARK, Licking County (ch. 60-)

OXFORD, Butler County (ch. *14+)

*WMUB-TV (Oct. 14, 1959) ch. 14, power— 5 kw visual, 27 kw aural; antenna height— 315 feet above average terrain, 337 feet above

ground.

Address Miami U. Broadcasting Service.
Phone 32161, Ext 323.
Licensee Miami U. (original owner).
Video tape. Ampex
Executives Dr Stephen C Hathaway, gen
mgr; Paul G. Yeazell, asst mgr, William L.
Utter, prog dir & film buyer; Charles A. Myers,
news dir; Andrew F. Bruck, chief engr.
Radio affiliate: WMUB (FM).

PIQUA, Miami County (ch. 44-)

PORTSMOUTH, Scioto County (ch. 30)

SANDUSKY, Erie County (ch. 42+)



Interview: Elizabeth Black

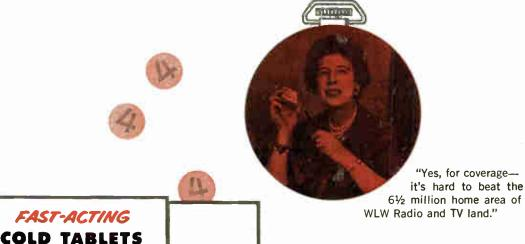
Director of Broadcast Media for Cohen & Aleshire Advertising Agency, New York, explains why she selects WLW Radio and TV Stations for 4-WAY Cold Tablets.



"The 6 Crosley Stations provide extensive coverage in important markets thru 9 states."



"This tremendous audience reach makes WLW Radio and WLW TV Stations one of the best buys on the media map!"



Call your WLW Stations' Representative . . . you'll be glad you did! The dynamic WLW stations . . .













Crosley Broadcasting Corporation, a division of Avco

OHIO CONTINUED

SPRINGFIELD, Clark County (ch. 52-, 76) STEUBENVILLE (See Wheeling, W. Va.)

WSTV-TV (Dec. 10, 1953) ch 9; power—4 kw visual, 117 kw aural, antenna height—0 teet above average terrain, 881 feet above

950 feet above average terrain, 881 feet above ground
Address: 428 Market St Phone: Atlantic 2-6265 TWX 60
Licensee WSTV Inc (original owner).
Ownership See Friendly Group in "Group Ownership"
Network ABC-TV (sccondary), CBS-TV (primary)
Rep Avery-Knodel
Color facilities network
Highest hour rate. \$550
Executives John J Laux, evec vp & gen mgr, Joseph M Troesch, asst gen mgr & film buyer, Tom Arim, prod mgr, Clyde Higgins, prod mgr. Lee Gaynor, nati sales mgr, C H McFarland, regional sales mgr, Charles Shepherd, tech dir, William Chesnes, chief engr
Washington atty. Kirkland, Ellis, Hodson, Chaffetz & Masters
Radio affiliate WSTV-AM-FM

TIFFIN, Seneca County (ch. 47+)

TOLEDO, Lucas County (ch. 11-, 13, *30+, 79)

*WGTE-TV (target date Summer 1960) ch.
30 power—0296 kw visual, antenna height—
190 feet above average terrain, 200 feet above ground
Addiess 2801 W. Bancroft St, zone 6. Phone Jefferson 1-1451
Licensee Greater Toledo Educational Television Foundation Inc (original owner).
Executives Dr. William S Carlson, pres A R Bitter, evec mgr & engineering dir, Harry D Lamb prog dir
Washington atti Krieger & Jorgensen

WSPD-TV (July 21 1948) ch. 13 power—

WSPD-TV (July 21, 1948) ch. 13, power—
181 kw visual, antenna height—1,000 feet above average terrain, 1049 feet above ground Addiess 136 Huron St., zone 4. Phone Cherry 8-6201 TWX TO 194.
Licensee Storer Broadcasting Co (original

Ownership See Storer Broadcasting Co sta-tions in Group Ownership" Also see "News-paper Ownership" Network ABC-TV (primary); NBC-TV (sec-

Network ABČ-TV (primary); NBC-TV (secondar)
Rep Katz
Coloi facilities network
Highest hour rate. \$1,000
Video tape Ampex (2).
Executives George B Storer pres; Peter
Storei gen mgr & film buyer, Floyde Beaston,
coml mgr Ralph Rust, prog dir, Pat Kenny,
piom mgr Bill Raden, news dir, George Fulop,
chief engi
Washington atty Jones & Zwicky
Radio affiliate WSPD-AM-FM

WTOH-TV (not on air, granted October 20, 1954, target date unknown) ch. 79
Address 520 Bates St, Detroit, Mich
Permittee. Woodward Broadcasting Co
Ownership' See Woodward Stations in
"Group Ownership."

"Group Ownership."

WTOL-TV (Dec. 5, 1958) ch. 11; power—
316 kw usual, 191 kw aural, antenna height—
1000 feet above average terrain, 1,045.55 feet
above ground
Address 604 Jackson St. Phone: Cherry
4-7411 TWX TO 146.
Licensee Community Broadcasting Co. (oiiginal owner).
Ownership: Frazier Reams, 60%; Thomas S.
Bretherton, 15%; Morton Neipp, 15%; Dr. Glenn
Reams, 10%
Network: CBS-TV (primary), NBC-TV (secondary)

Network CBS-TV (primary), NBC-1v (secondary)
Rep H-R Television
Color facilities: network
Highest half-hour rate: \$700
Executives Frazier Reams, pres, Thomas S
Bretherton, gen mgr; George J Kapel, gen
sales mgr; Harley West, local sales mgr;
Robert Krieghoff, prog dir; Arthur C. Michaud,
film buyer; Steve Fayer, prod mgr; Jim
Lynagh, prod mgr; Oscar Huff, news dir, Hal
Holmes, chief engr
Washington atty. Pierson, Ball & Dowd
Radio affiliate: WTOL-AM-FM.

WARREN, Trumbull County (ch. 67+)

YOUNGSTOWN, Mahoning County (ch. 21-, 27, 33, 73-1

YOUNGSTOWN, Ohio, Mahoning County-NEW CASTLE, Pa., Lawrence County (ch. 45-)

WFMJ-TV (March 8, 1953) ch 21; power—94kw visual, 47kw aural; antenna height—960 feet above average terrain, 1,015 feet above

ground.

Address: 101 W. Boardman St. Phone Riverside 4-8611

Licensee: Vindicator Printing Co. (original owner)

PAGE A-78 • 1960 BROADCASTING YEARBOOK

Ownership: Licensee publishes Youngstown Vindicator Also see "Newspaper Ownership." Radio affiliate WFMJ.

Radio affiliate WFMJ.

WKBN-TV (Jan. 6, 1953) ch. 27; power—202 kw visual; antenna height—637 feet above terrain, 663 feet above ground.

Address: 3930 Sunset Blvd., zone 1 Phone Sterling 2-1145 TWX Y0-081 U.

Licensee: WKBN Broadcasting Corp (original owner).

Ownership: Warren P. Williamson, Jr., 985%.

Network: CBS-TV (primary).

Rep Raymer

Color facilities network.

Highest hour rate \$450

Video tape. Ampex.

Executives. W P. Williamson Jr., pres & gen mgr; David V. Stewart, coml mgr, Norman Berger, prog dir & film buyer, W. P. Williamson III, public relations dir & prom mgr; James Mullins, news dir, B T Wilkens, chief engr

Washington atty, Loucks & Jansky

washington atty Loucks & Jansky Radio affiliate WKBN-AM-FM.

WKST-TV (Oct 30, 1957) ch 33, power—209 kw visual, 119 kw auial, antenna height—580 feet above average terrain, 646 feet above

ground
Address 3800 Shady Run Rd Phone Sterling
8-2424 TWX YO 002 U
Licensee WKST Inc (original owner)
Ownership S W Townsend and wife, 81 2%;
Lawrence & Co (as trustee), 18 8%.
Network ABC-TV (primary)
Rep' Weed Television
Highest hour rate \$400
Executives Sam W Townsend, pres & gen
mgr, Robert C Harnack, coml mgr & film
buyer, Jack Mulvain, prom mgr, Ernest Rety,
chief engr
Washington atty Spearman & Roberson.
Radio affiliate WKST New Castle, Pa.

wxtv (target date Sept 15, 1959) ch 45; power—8 71kw visual, antenna height—330 feet above average terrain, 341 feet above ground. Address. P O Box 150, Farrell, Pa Licensee: Community Telecasting Co. (original owner) Ownership: Sanford A Schafitz, 50%, and Guy W Gully, 50%. Mr. Schafitz also owns WFAR Farrell, Pa., and 55% of WWIZ Lorian, Ohio

Highest hour rate \$200 Executive Sanford Schafitz, pres. Washington atty. Smith & Pepper.

ZANESVILLE, Muskingum County (ch. 18-, 50+)

WHIZ-TV (May 23, 1953) ch. 18, power— 14 8 kw visual, 813 kw aural, antenna height— 540 feet above average terrain, 508 feet above

148 RW Visual, 813 RW aural, antenna height—
540 feet above average terrain, 508 feet above ground
Address: Downerd Rd. Phone: Gladstone 3-0361 TWX Zan 67
Licensee: Southeastern Ohio Television System (original owner).
Ownership: See Zanesville Publishing Co stations in "Group Ownership." Also see "Newspaper Ownership"
Network: ABC-TV (secondary), CBS-TV (secondary), NBC-TV (primary)
Rep Pearson-Tv
Color facilities: network
Highest hour rate \$150
Executives Clay Littick, pres, Allan Land, gen mgr & film buyer, Nate Milder, coml mgr, Reed K Mellon, prog dir; Naom Lorton, prom mgr; Tom Clark, news dir; W. A Hunt Sr, chief engr
Washington atty Jones & Zwicky.

Washington atty Jones & Zwicky. Radio affiliate WHIZ

WHIZ-TV Translators: W80AA Cambridge Ohio, Southeastern Ohio Tv System, Downard Road, Zanesville, Ohio; W71AB Coshocton, Ohio, Southeastern Ohio Tv System, Downard Road, Zanesville

OKLAHOMA

*Non-commercial educational.

ADA, Pontotoc County (ch. 10+, 50+)

ADA, Pontotoc County (ch. 10+, 50+)

**TEN (May 3, 1954) ch. 10; power—251kw visual, 141kw aural; antenna height—760 feet above average terrain, 725 feet above ground.

Address: P. O. Box 10. Phone: Federal 2-2211.

TWX 288.

Licensee: Eastern Oklahoma Television Co. (original owner).

Ownership: Bill Hoover, 36 3%; Brown Morris, 36.3%; Don and Virginia High, 8 92%; Roy Judge, 2.62%, and others. Principals own KADA Ada and KWSH Wewoka, both Oklahoma.

Network: ABC-TV (primary), CBS-TV (secondary), NBC-TV (secondary).

Rep: Venard, Rintoul & McConnell; Clarke Brown Co

Highest hour rate: \$250.

Color facilities: network.

Video tape: Ampex

Executives: Bill Hoover, pres, gen mgr & coml mgr; Brown Morris, vp & station mgr; Carol Thrash, prom mgr; Fred Smith, chief engr

Washington atty: Spearman & Roberson.

engr Washington atty Spearman & Roberson. Radio affiliate KADA.

ALTUS, Jackson County (ch. 36)

ALVA, Woods County (ch. 30)

ANADARKO, Caddo County (ch. 58-)

ARDMORE, Carter County (ch. 12-, 55-)

KXII (TV) (1956) ch. 12; power—91 4kw usual, 45.7 kw aural, antenna height—1030 eet above average terrain, 978 feet above

ground
Address' 114 N. Washington. Phone 946.
Licensee: Texoma Broadcasters Inc.
Ownership: KWTX Broadcasting Co. See
KWTX Stations in "Group Ownership"
Network: NBC.
Rep' Venard, Rintoul & McConnell.
Highest hour rate. \$200.
Executives: M N Bostick, pres; C. L. Hinkle,
gen mgr, Amory Johnston, natl sales mgr,
Chuck Balding, prog dir, Glenn Farmer, film
buyer; Jim Mitchell, news dir, Russell Trevillian, chief engi. lian, chief engi.

BARTLESVILLE, Washington County (ch. 62-)

BLACKWELL, Kay County (ch. 51-)

CHICKASHA, Grady County (ch. 64)

CLAREMORE, Rogers County (ch. 15)

CLINTON, Custer County (ch. 32-)

DUNCAN, Stephens County (ch. 39-) DURANT, Bryan County (ch. 27-1)

ELK CITY, Beckham County (ch. 8+, 15+, 26+)

KSWB (not on air, granted November 1957, target date unknown) ch. 8
Address: c/o KASA Elk City.
Permittee Southwest Broadcasting Co.
Ownership: Lonnie J Preston, 60%; Alice
Howenstine Preston, 40%. Prestons also own
KWOE Clinton, Okla.
Washington atty: Berge, Fox & Arendt.
Radio affiliate: KASA.

EL RENO, Canadian County (ch. 56+)

ENID, Garfield County (ch. 5, 21, *27+) KOCO-TV (see Oklahoma City).

FREDERICK, Tillman County (ch. 44)

GUTHRIE, Logan County (ch. 48)

GUYMON, Texas County (ch. 20+)

INTERESTED IN BUYING OR SELLING ONE OF THE 9 FM 55 AM 13 TV

STATIONS' OPERATING IN

OKLAHUMA

CONTACT THE NEAREST OFFICE OF-HAMILTON-LANDIS

& Associates, Inc.—Nationwide Brokers

THE NEAREST OFFICE TO OKLAHOMA IS-1511 Bryan Street., Dallas — Riverside 8-1175 'As of August 1, 1960

HOBART, Kiowa County (ch. 23+)

HOLDENVILLE, Hughes County (ch. 14-)

HUGO, Choctaw County (ch. 21+)

LAWTON, Comanche County (ch. 7+, *28+, 34---

RSWO-TV (March 8, 1953) ch 7; power—316 kw visual, antenna height—540 feet above average terrain, 520 feet above ground. (CP for power—316 kw visual, antenna height—1,051 feet above average terrain, 1,059 feet above ground)

Address. P. O. Box 699. Phone: Elgin 5-7000. TWX 472.

Licensee: Oklahoma Quality Broadcasting Co. (original owner).

Ownership. See R. H. Drewry Stations in "Group Ownership."

Network: ABC-TV (primary)

Rep McGavren; Clarke Brown Co (Southwest)

Color facilities: network. Highest hour rate. \$280.

Executives: R. H. Drewry, pres; Paul N. Goode, film buyer & comptroller, Robert Scott, coml mgr; Tom Reddell, prog dir, Marian Levine, prom mgr, Ronnie Stone, news dir; Jim Lockerd, chief engr.

Washington atty: Lyon, Wilner & Bergson, Radio affiliate. KSWO.

McALESTER, Pittsburg County (ch. 47)

MIAMI, Ottawa County (ch. 58+)

MUSKOGEE, Muskogee County (ch. *45+, 66+)

NORMAN, Cleveland County (ch. 31-, *37-)

IN FIVE FABULOUS MARKETS



YOUR PRODUCT'S BEST FRIEND IS

FRIENDLY GROUP

TELEVISION STATIONS



EXECUTIVE OFFICES:

Exchange Realty Building Steubenville, Ohia Jahn J. Laux, AT 2-6265 IN NEW YORK:

Lee Gaynar, OX 7-0306

Nothing equals the impact of a warm, neighborly TV station on a Community. And when your product is presented in this warm, neighborly climate it's just like a friend's recommendation. That's why the emphasis at all Five FRIENDLY Stations is local—local personalities...local news...local sports...local weather! Then too, a FRIENDLY Station always gives you that big "Baker's Dozen"—an extra bonus in merchandising and promotion that walks your products off the shelves. Yes, neighbors... your product's best friend is a FRIENDLY Station.

WSTV-TV

CHANNEL 9

The lowest cost television bridge to the Upper Ohio Valley's Five Billion Dollar retail market. The best of CBS and ABC. Plus Shopper Topper Merchandising.

John J. Laux. Exec. V-P. — AT 2-6265 Represented by avery-knodel, inc.

STEUBENVILLE-WHEELING

KODE-TV

CHANNEL 12

28% taller and 29% more powerful Tells and sells 152,000 TV homes who spend 750 million annually The best of CBS and ABC Plus Shopper Topper Merchandising.

D. T. Knight, General Manager — MA 3-7260 Represented by Avery-Knodel Inc

JOPLIN, MISSOURI

WRGP-TV

CHANNEL 3

More to see on Channel 3 with NBC. Dominates the key corners of Tennessee, Georgia and Alabama where over a million people spend 800 million dollars.

Harry Burke, General Manager — 0X 8-1505 Represented by M-R

CHATTANOOGA, TENNESSEE

WRDW-TV

CHANNEL 12

Newest member of the FRIENDLY Group serving over a million people with 721 million dollars to spend. The best of CBS and ABC Networks.

Robert E. Metcalfe, Managing Dir.—TA 4-5432 Represented by Avery-Knodel, Inc.

AUGUSTA, GEORGIA


WBOY-TV

CHANNEL 12

A captive audience of 150,000 TV homes with a spendable consumer income of almost One Billion Oollars. The best of NBC and CBS. Plus Shopper Topper Merchandising.

Roger Garrett, General Manager—MAin 4-7573
Represented by Avery-Knodel, Inc.

CLARKSBURG, WEST VIRGINIA



Stratified Test Families *

A NEW SERVICE AVAILABLE TO ADVERTISERS & AGENCIES FOR TESTING COMMERCIALS AND PROGRAMS.

FOR DETAILS, CONTACT ...



*Sampling of 500 families including income, age, education, etc., distribution data.



Ty Stations CONTINUED

OKLAHOMA CONTINUED

OKLAHOMA CITY, Oklahoma County (ch. 4—, 9—, *13, 19+, 25—)

*KETA-TV (April 13, 1956) ch. 13°; power—74 1kw visual, 44.7kw aural; antenna height—1,450 feet above average terrain, 1,572 feet above ground
Address P. O. Box 2005, Norman, Okla, Phone: Jefferson 6-0900
Licensee Oklahoma Educational Television Authority (original owner).
Video tape Ampex.
Executives Dr C. F. Spencer, pres; John W. Dunn, gen mgr; Marcus W. Fuller, program dir, Ted Neptune, news dir, Keith E. Stagg. chief engr
Washington atty Cohn & Marks.

Washington atty Cohn & Marks.

KMPT-TV (not on air granted April 1958, target date unknown) ch. 19
Addiess P O Box 2853, Memphis, Tenn.
Permittee Malco Theatres Inc.
Ownership See Malco Theatres Stations in "Group Ownership."

ROCO-TV (Enid) (July 15, 1954) ch. 5, power —100 kw visual, 50 kw aural; antenna height—1,390 feet above average teriain, 1,356 feet above ground.

Address Box 7641, Lakeside Station, Okla-

1,390 feet above average teriain, 1,356 feet above ground.

Address Box 7641, Lakeside Station, Oklahoma City. Phone Victor 2-6633 TWX OC 525

Licensee Cimarron Television Corp. (acquired station Jan 21, 1958)

Ownership: Caster-Robison Television Corp. (estate of Louis E. Caster, 41.5%, Ashley L Robison, 25%, and others). Caster estate also owns 19 1% of WREX-TV Rockford, Ill. Mr Robison owns 75% of KOVO Provo, Utah.

Network ABC-TV (primary)
Rep Blair Television Assoc
Highest hour rate \$800

Video tape RCA
Executives L. E. Caster, pres, Ben K West, gen mgr, Alex Kolensky, coml mgr, J. B. Chase, prog dir, Earl Hickerson, operations mgr; Kay Herrmann, prom mgr, Blaine Smith, news dir, Glenn Danely, chief engr.

Washington atty Cohn & Marks

*KOKH-TV (noncommercial) (Jan 26, 1959)

KOKH-TV (noncommercial) (Jan 26, 1959) ch. 25, power—275kw visual, 141kw aural, antenna height—460 feet above average terrain, 500 feet above ground
Address 1801 N Ellison St Phone Jackson 5-9403
Licensee Indoorder 5

Licensee Independent School District #89 (acquired station July 1958) (original owner) Executives. Dr Robert M Shultz, gen mgr, Clarence Deal, chief engr Radio affiliate *KOKH-FM.

KWTV (Dec. 20, 1953) ch 9; power—316 kw visual, 158 kw aural; antenna height—1,520 feet above average terrain, 1,572 feet above

feet above average terrain, 1,572 feet above ground
Adcless: 7401 N Kelley, zone 14 Phone'
Victor 3-6641 TWX OC 322
Licensee. Oklahoma Television Corp (original owner)
Ownership Video Investment Company
John T Griffin), 50%; Roy J Turner, Luther T Dulaney, F. E Harper, Video Independent Theatres, each 12.5% For Griffin interests see John T Griffin Stations in "Group Ownership" Video Independent Theatres owns motion picture theatres and community antenna systems in the Southwest.
Network CBS-TV (primary)
Rep Petry.
Color facilities: network.
Highest hour rate \$900.
Video tape. RCA (2).
Executives Roy J Turner, pres; Edgar T.
Bell, exec vp & gen mgr, Jacques DeLier, asst station mgr & coml mgr; John Arville, prog dir & film buyer, Montez Tjaden, prom mgr, Bruce B Palmer, news dir; Morris W. Thomas, chief engr
Washington atty. Spealman & Roberson.

WKY-TV (June 6, 1949) ch 4; power—100 kw visual, 60 kw aural, antenna height—930 feet above average teriain, 961 feet above

feet above average teriain, 961 feet above ground.
Address P. O Box 8668, Britton Station. Phone. Trinity 8-2161. TWX 409
Licensee. WKY Television System (original owner)
Ownership. See WKY Television System in "Group Ownership." Also see "Newspaper Ownership." Also see "Newspaper Ownership."
Network NBC-TV (primary).
Rep Katz
Color facilities: network, local film, local live, local slides.
Highest hour rate: \$950.
Video tape: Ampex (2).
Executives: E. K. Gaylord, pres, Norman P. Bagwell, vp & station mgr; James R. Terrell, asst mgr; Tom Parrington, natl sales mgr, Keith Mathers, tv operations dir & film buyer, Joe Jerkins, prog mgr; W. J. Willis, sales prom mgr; Jack Sherry, audience prom mgr, Dick John, news dir; Russell Pierson, farm dir, Gene Lyons, chief engr.
Washington atty. Pierson, Ball & Dowd. Radio affiliate: WKY.

OKMULGEE, Okmulgee County (ch. 26)

PAULS VALLEY, Garvin County (ch. 61)

PONCA CITY, Kay County (ch. 40-)

PRYOR, Mayes County (ch. 54)

SAPULPA, Creek County (ch. 42-)

SEMINOLE, Seminole County (ch. 59)

SHAWNEE, Pottawatomie County (ch. 53-)

STILLWATER, Payne County (ch. 29-, *69)

TULSA, Tulsa County (ch. 2+, 6, 8-, *11-, 17+, 23

KCEB (suspended operation but has not turned in construction permit) ch 23 Address 2877 E 35th St.

Permittee Elfred Beck

*KOED-TV (Jan. 12, 1959) ch 11, power—
148 kw visual, 7.5 kw aural, antenna height—
1,270 feet above average terrain, 1,133 feet above ground
Address P O Box 2005, Norman, Okla Phone Jefferson 6-0900, Ext. 2423.
Licensee Oklahoma Educational Television Authority (original owner)
Video tape Ampea Executives Dr C F Spencer, pres; John W. Dunn, gen mgr, Marcus W. Fuller, prog dir, Ted Neptune, news dir, Keith E Stagg, chief engr
Washington atty Cohn & Marks

Washington atty Cohn & Marks

ROTY (Nov 30, 1949) ch 6, power—100 kw visual, 60 kw aural, antenna height—1,310 feet above average terrain, 1,135 feet above ground
Address 302 S Frankfoit, zone 20 Phone Luther 2-9233 TWX TU 844

Licensee KOTV, Inc (acquired station Mav 13, 1954)
Ownership Sce Corinthian Stations in "Group Ownership" Also see "Newspaper Ownership"
Network CBS-TV (primary)
Rep H-R Television
Color facilities network.
Highest hour rate \$825
Video tape Ampex
Executives C. Wrede Petersmeyer, pres George A Stevens, gen mgr, Dale E Hart coml mgr, Sid Lasher, prog dir & film buyer, Robert V Freeland, prom mgr, Roger Sharp news dir, Lavoy Hooker, chief engr
Washington atty Covington & Burling

KTUL-TV (Sept 18, 1954) ch 8, power—316 kw visual, 158 kw aural; antenna height—1,020 feet above average terrain, 719 feet above

Address' P. O Box 9697. Phone Hickory 6-6184 TWX TU 91
Licensee Tulsa Broadcasting Co (original

Licensee Tulsa Broadcasting Co (original owner)
Ownership: See John T. Gliffin Stations in "Group Ownership."
Network. ABC-TV (primary).
Rep: Avery-Knodel
Highest hour rate: \$650.
Video tape: RCA
Executives: John T Griffin, chmn of board
James C. Leake, pres; Bryan Mathes, vp & treas, Bill Swanson, vp, gen mgr & film buyer
Jim Black, natl sales mgr; Robert D. Goldon, local-regional sales mgr; Robert D. Goldon, local-regional sales mgr; Robert D. Goldon, plocal-regional sales mgr; Robert Snider, engineering dir.
Washington atty: Spearman & Roberson
Radio affiliate: KTUL

KVOO-TV (Dec 5, 1954) ch. 2, power—100 kw visual, 60.3 kw aural, antenna height—1,330 feet above average terrain, 1,176 feet

100 kw visual, 60.3 kw aural, antenna height—
1,330 feet above average terrain, 1,176 feet above ground
Address P O. Box 1349. Phone Riverside
2-5561. TWX 1314
Licensee Central Plains Enterprises Inc (original owner).
Ownership Southwestern Sales Corp (estate of William G. Skelley), 38 88%; Sen. Robert S Kerr (D-Okia), 13 1%; Harold C. Stuart, 12%; Grayce B Kerr, 14 8%, Dean A. McGee, 7 4%, and others For Kerr-McGee stations see "Group Ownership"
Network NBC-TV (primary).
Rep Blair Tv.
Color facilities: network, local film, local live, local slides
Highest hour rate. \$750.
Video tape Ampex.
Executives Harold C. Stuart, pres; C. B Akers, exec vp, gen mgr & film buyer; John Merst Boken, prog dir; Gordon E. Gerhardt, prom mgr, Forrest Brokaw, news mgr; John M. Bushnell Jr., engrg dir; John Barth, chief engr.
Washington atty: Dow, Lohnes & Albertson. Radio affiliate KVOO.

VINITA, Craig County (ch. 28-)

WOODWARD, Woodward County (ch. 35+)

OREGON

*Non-commercial educational.

ALBANY, Linn County (ch. 55+)

ASHLAND, Jackson County (ch. 14---)

ASTORIA, Clatsop County (ch. 30-)

INTERESTED IN BUYING OR SELLING ONE OF THE 11 TV 12 FM 75 AM

STATIONS* OPERATING IN

OREGON

CONTACT THE NEAREST OFFICE OF-HAMILTON - LANDIS

& Associates, Inc.-Nationwide Brokers THE NEAREST OFFICE TO OREGON IS-

III Sutter St., San Francisco-EXbrook 2-5671 'As of August 1, 1960

BAKER, Baker County (ch. 37+)

BEND, Deschutes County (ch. 15-)

BROOKINGS, Curry County (ch. 8+)

BURNS, Harney County (ch. 16)

COOS BAY, Coos County (ch. 11)

KCBY-TV (not on air, target date not announced) ch 11, power—11 5 kw visual; antenna height—680 feet above average terrain, 200 feet

above ground.
Licensee Pacific Television Inc.
Ownership' See Eugene Tv Stations in
"Group Ownership"

CORVALLIS, Benton County (ch. *7-, 49-)

NOAC-TV (Oct. 7, 1957) ch. 7, power—29 kw visual, 145 kw aural, antenna height—1210 feet above average terrain, 237 feet above ground
Address Covell Hall, Oregon State College.
Phone Plaza 3-4351.

Liccnsee: Oregon State Board of Higher Education (original owner)
Ownership. State-owned and administered by board appointed by governor
Video tape: Ampex.
Executives: James M. Morris, dir, educational radio & television; William F. McGrath, educ services mgr, Rollie Smith, prom mgr, Robert Hinz, news dir, Grant Feikert, chiefengr.

engr Washington atty Fisher, Wayland, Duvall &

Southmayd. Radio affiliate *KOAC.

EUGENE, Lane County (ch. 9+, 13, 20+, 26)

KEZI-TV (not on air, granted July 27, 1960). ch. 9 Liberty Television Inc.

KVAL-TV (April 16, 1954) ch 13, power—55 kw visual, 33 kw aural, antenna height—1,050 fect above average terrain, 379 fcet above

Address P. O Box 548. Phone Diamond 3-2551 TWX EG 3019
Licensee Eugene Television Inc. (original

Licensee Eugene Television Inc. (original owner)
Ownership. See Eugene Tv Stations in "Group Ownership."
Network ABC-TV (sccondary), CBS-TV (secondary), NBC-TV (primary)
Rep Hollingberg
Color facilities nctwork.
Highest hour rate: \$464
Executives Robert P Booth, pres, S W.
McCready gen mgr, Glenn E. Nickell, comi mgr; Martin Jacobsen, prog dir, Arlene J.
Richardscn, prom mgr; Robert E Anderson, news dir, William R Riley, chief engr.
Washington atty Loucks, Zias & Jansky,

KVAL-TV Translators: K71AG Cottage Grove, Ore South Lane Tv Inc. c/o K S. Lighter, P O. Box 301. K73AO Florence, Ore., West Lake Translator Inc., c/o McDaniel Lum-ber Co.

GRANTS PASS, Josephine County (ch. 30)

KLAMATH FALLS, Klamath County (ch. 2-, 17)

KOTI (Aug 12, 1956) ch. 2; power—13.5 kw visual, 67kw aural; antenna height—1 050 feet

above average terrain, 109 feet above ground.
Address P. O Box 732. Phone: Tuxedo
4-8131. TWX KF 46
Licensee California-Oregon Television Inc.
(original owner).
Ownership See California-Oregon Stations in
"Group Ownership." See "Newspaper Ownership."

ship."
Network ABC-TV (primary), CBS-TV (sec-

KOTI Translators: K70BE Butee Falls, Ore., K73AK Cow Creek, Ore, K74AR Grants Pass, Ore., all owned by California-Oregon Tv Inc. P. O. Box 1189, Medford, Ore.

LA GRANDE, Union County (ch. 13+)

LEBANON, Linn County (ch. 43+)

McMINNVILLE, Yamhill County (ch. 46-)

MEDFORD, Jackson County (ch. 5, 10+)

KBES-TV (July 11, 1953) ch 5; power—30 2 kw visual, 15 8kw aural, antenna height—570 feet above average teriain, 169 feet above ground.

ground
Address P O Box 1189 Phone Spring
3-4581 TWX MF 6047
Licensee California-Oregon Television Inc.
(original owner)
Ownership Sec California-Oregon Stations in
"Group Ownership." See "Newspaper Ownership"

Ship"
Network ABC-TV (secondary), CBS-TV

Network ABC-TV (secondary), (primary).

Rep Hollingbery, Art Moore & Assoc. (Seattle, Portland).

Highest hour rate \$250.

Executives William B Smullin, pres, film buyer & secy-treas, Donald H. Telford, vp Edward P. Barnett, mgr, Robert Lindstrom, coml mgr & prog dir, Terold R Poulos, nati sales mgr, Newton Steward, news dir; Edward A. Malone, chief engr
Washington atty Dempsey & Koplovitz.

KBES-TV Translators: K70AU Cave Junction-Selma, Ore, K71AK Cow Creek, Ore; K72AR Grants Pass, Ore.; all owned by California-Oregon Tv Inc, Box 1189, Medford, Ore

NORTH BEND, Coos County (ch. 16+)

PENDLETON, Umatilia County (ch. 28)

PORTLAND, Multnomah County (ch. 2, 6+, 8-, *10, 12, 21—, 27+}

KGW-TV (Dec. 15, 1956) ch. 8; power—316 kw visual, 191 kw aural, antenna height—1,550 feet above average terrain, 6485 feet

above ground
Address 1139 S W. 13th Ave, zone 5 Phone
Capital 3-6364. TWX PD 217.
Licensee King Broadcasting Co. (original

Capital 3-6364. TWX PD 217.

Licensee King Broadcasting Co. (original owner)

Ownership See King Broadcasting Co. Stations in "Group Ownership"

Network NBC-TV (primary).

Rep' Blair-Tv

Highest hour rate \$900.

Video tape Ampex

Executives Mrs A. Scott Bullitt, pres & gen mgr; Henry B Owen, exec vp & vp, business div, Stimson Bullitt, vp & sec; Otto P.

Brandt, vp, broadcast div, James L. Middlebrooks, engineering planning dir, Gloria Chandler, public service dir, Walter E Wagstaff, station mgr; John H. Pindell, sales mgr, Robert E Franklin, prom & publicity dir, Walter Hawthorne, merchandising mgr; Thomas Dargan, prog dir & film buyer; Bernic Carey, prog prod mgr; Leroy Smith, prog operations mgr; Richard Ross, news dir; Clare Hanawalt, chief engr.

Washington atty Haley, Wollenberg & Bader

Radio affiliate KGW.

Bader Radio affiliate KGW.

KGW-TV Translators: K71AS Newport-Otter Rock, Ore, Paul Kafoury, 137 S. E. Coast Hwy, Newport. K71AP Seaside, Ore., Seaside Video Club, P. O. Box 74, Seaside; K76AM Tillamook, Ore., Tillamook Tv Translator Inc., c/o Woodrow W. Jones, Rt. 1, Box 270, Tillamook; K75AK Wasco, Ore. North Sherman Tv Co-op, c/o Paul Patrick, Wasco

KHTV (not on air; suspended operation) ch. 27; power—19.2kw visual, 9.5kw aural; antenna height—990 feet above average terrain, 551 feet above ground.

Address 1220 S W. Stark, zone 5. Phone:

1220 S W. Stark, zone 5. Phone: Address 1220 S W. Stark, zone 5. Phone: Capitol 6-4051 Licensee. KHTV Channel 27 Inc. (original

Country of the countr

The "Million Dollar Club"* votes <u>Broadcasting</u> most excellent 111 editorial

- ARB Survey

content

^{*}Membership in The Million Dollar Club is restricted to advertising agency executives responsible for allocation of over \$1,000,000 yearly in broadcast advertising. (See page D 61 for Top Advertising Agencies-1952-59)

OREGON CONTINUED

KOIN-TV (Oct 15, 1953) ch 6, power—100 kw visual, 50kw aural; antenna height—1,530 feet above average teriain, 708 feet above ground

Address: 140 S.W. Columbia St, zone 1. Phone

ground
Address: 140 S.W. Columbia St, zone 1. Phone
Capitol 8-3333
Licensee. Mount Hood Radio & Tv Broadcasting Corp (original owner).
Ownership Theodore R Gamble estate, C.
Howard Lane and associates, 50%, Newhouse
Corp, 50% For Newhouse interests see Newhouse Stations in "Group Ownership" Also see
"Newspaper Ownership."
Network. CBS-Tv (primary).
Rep CBS Tv Spot Sales
Highest hour rate: \$900
Color facilities. network.
Video tape: Ampex.
Executives C. Howard Lane, exec vp & managing dir, John L Palmer, natl sls mgr, Ted
W Cooke, program dir & film buyer, Robert
McGill, promotion mgr; Hal Lesser, news dir,
Louis S Bookwalter, director of engineering
Washington atty. Dow, Lohnes & Albertson
Radio affiliate KOIN-AM-FM

Radio affiliate KOIN-AM-FM

KOIN-TY Translators: K77AH Cottage
Glove, Ore, South Lane Tv Inc., c/o K. S.
Lighter, P. O. Box 301, Cottage Grove, K75AN
Empire-North Bend, Ore., Ocean View Tv
Translator Inc., c/o Harry G McNerney, P. O.
Box 546, Empire, K71AV Florence, Ore.; West
Lake Translator Inc., c/o McDaniel Lumber
Co, K79AI, Hood River, Ore, Columbia Gorge
Tv Inc., k74AB Madras, Ore, Jefferson County
Tv Inc., c/o Bert Abrams, P O Box 726,
Madras, K72AY Maupin, Ore, Maupin Tv
Corp, c/o Estel L Stovall, Maupin, K74AG
Newport-Otter Rock, Ore, Paul Kafoury, 137
S. E. Coast Hwy, Newport, K73AE Redmond,
Ore, Redmond Junior Chamber of Commerce,
P. O. Box 401, K83AH Roseburg, Ore, Teleservice Co (Eugene W. Roelle); K75AJ Seaside, Ore, Seaside Video Club, P. O. Box 74;
K79AE Tillamook, Ore, Tillamook Tv Translator Inc., c/o Woodrow W. Jones, Rt. 1, Box
270, Tillamook, K81AD Wasco, Ore, North
Sherman Tv Co-op, c/o Paul Patinck, Wasco.

KPTV (Sept. 18, 1952) ch. 12, power—316kw

Sherman Tv Co-op, c/o Paul Patiick, Wasco.

RPTV (Sept. 18, 1952) ch. 12, power—316kw visual, 158kw aural, antenna height—1,000 feet above average terrain, 283 feet above ground Address 735 S W. 20th Pl., zone 5. Phone Capitol 2-9921. TWX PD-40.

Licensee. Oregon Television Inc. (acquired control of licensee August 1959)
Ownership Naft Corp (broadcast division). See Nafi Stations in "Group Ownership Network. ABC-TV (primary)
Rep Petry.
Highest hour rate \$900
Color facilities network
Video tape Ampex.
Executives: Harry L (Bing) Crosby, bd chairman, and Kenyon Brown, president of licensee and Nafil Corp broadcast division; Paul V Shields, bd chairman of Nafi Corp and John G. Bannister, pres; John S. Hansen, gen mgr; Donald Tykeson, coml mgr; George Sanders, prog dir; Albert R. McLaughlin, prom mgr, Eugene Phelps, chief engr Washington atty. Dow, Lohnes & Albertson.

Washington atty. Dow, Lohnes & Albertson.

**XPTY Translators: K74AJ Cottage Grove, Ore, South Lane Tv Inc, c/o K S. Lighter, P. O Box 301, Cottage Grove; K78AY Florence, Ore, West Lake Translator Inc., c/o McDaniel Lumber Co; K70BM Hood River, Ore, Columbia Gorge Tv Inc.; K77AE Madras, Ore, Jefferson County Tv Inc., c/o Bert Abrams, P. O. Box 701, Madras, K83AA Redmond, Orc, Redmond Junior Chamber of Commerce, P. O Box 401, Redmond, K79AJ Prineville, Ore, Ochoco Telecasters Inc, c/o R P. McRae, P. O. Box 701, Prineville, K78AQ Seaside, Ore, Seaside Video Club, Box 74; K77AK The Dalles, Ore, Mid-Columbia Community Tv Corp, c/o H Delano, Rt. 2, The Dalles, K71AL Tillamook, Ore, Tillamook, Tv Translator Inc, c/o Woodrow Y Jones, Rt. 1, Box 27, Tillamook; K71AJ Wasco, Ore, North Sherman Tv Co-op, c/o Paul Patrick, Wasco

ROSEBURG, Douglas County (ch. 4+, 28+)

KPIC (April 1, 1956) ch. 4; power—5.37 kw visual, 2.69 kw aural, antenna height—1,000 feet above average terrain, 173 feet above ground

ground
Address: P. O Box 1345 Phone Orchard
2-1721. TWX RS 8061.
Licensee: South West Oregon Television
Broadcasting Corp. (original owner).
Ownership: KVAL-TV Eugene and KBES
Medford, Oregon. See California-Oregon Stations in "Group Ownership." Also see "Newspaper Ownership"
Network: ABC-TV (secondary), NBC-TV
(primary)

Network. ABC-1.
(primary)
Rep: Hollingbery.
Highest hour rate: \$150
Executives: S W. McCready, gen mgr;
Aaron Boe, station mgr.
Washington atty: Loucks, Zias & Jansky.

RPIC Translators: K78AJ Broadbent, Ore., Broadbent Tv Translator Inc., c/o Raymond Garrone, Broadbent Rt, Myrtle Point, Ore.; K76Al Powers, Ore, Powers Tv Translator Inc., c/o Verlin Hermann, Powers.

PAGE A-82 • 1960 BROADCASTING YEARBOOK

SALEM, Marion County (ch. 3+, *18-, 24+, 66) SPRINGFIELD, Lane County (ch. 37-) THE DALLES, Wasco County (ch. 37-)

PENNSYLVANIA

*Non-commercial educational

ALLENTOWN, Lehigh County (ch. 39, 67)

WFMZ-TV (suspended operation but has not turned in construction permit) ch. 67.
Permittee. Penn-Allen Broadcasting Co.
Radio affiliate WFMZ (FM).

WQCY (not on air, granted Aug. 12, 1953, target date unknown) ch. 39.
Permittee: WKAP Inc
Ownership' See Rahall stations in "Group
Ownership'
Radio affiliate: WKAP.

ALTOONA, Blair County (ch. 10-, 25-)

WFBG-TV (March 1, 1953) ch 10; power—224kw visual, 112kw aural; antenna height—1,110 feet above average terrain, 277 feet above

1,110 feet above average terrain, 277 feet above ground
Address Commerce Park. Phone Windsor
4-2031. TWX AO 189
Licensee Triangle Publications Inc., Radio and Tv Division (acquired station Feb 20, 1956).

Ownership See Triangle Stations in "Group Ownership" Also see "Newspaper Ownership" Network, ABC-TV (primary), CBS-TV (primary)

Network ABC-TV (pilmary), CBS-TV (primary)
Rep: Blair-Tv.
Highest hour rate \$900
Color facilities network
Video tape. Ampex
Executives Frank Palmer, gen mgr; Robert
Miller, coml mgr, Edward Andre, prog dir;
Joseph E Burns, prom mgr, Lester Crystal,
news dir, Richard Kline, chief engr.
Washington atty Lyon, Wilner & Bergson.
Radio affiliate WFBG-AM-FM.

BETHLEHEM, Northampton County (ch. 51-)

WLEV-TV (not on air, suspended operation but has not turned in license) ch 51.
Address P. O. Box 111.
Licensee. Associated Broadcasters Inc
Ownership See Steinman Stations in "Group
Ownership." See "Newspaper Ownership."

BRADFORD, McKean County (ch. 80-)

BUTLER, Butler County (ch. 43-)

CHAMBERSBURG, Franklin County (ch. 46-)

INTERESTED IN BUYING OR SELLING ONE OF THE 63 FM 159 AM

STATIONS OPERATING IN

PENNSYLVANIA

CONTACT THE NEAREST OFFICE OF-

HAMILTON-LANDIS & Associates, Inc.—Nationwide Brokers THE NEAREST OFFICE TO PENNSYLVANIA

1737 De Sales St., N.W., Washington, D. C.

EX 3-3456 *As of August 1, 1960

DU BOIS, Clearfield County (ch. 31+)

EASTON, Northampton County (ch. 57-)

WGLV-TV (not on air, suspended operation but has not turned in construction permit) ch 57.

Ch 57.

Permittee: Easton Publishing Co.
Ownership: Permittee publishes Easton
Daily Express. See "Newspaper Ownership."

EMPORIUM, Cameron County (ch. 42-)

ERIE, Erie County (ch. 12, 35+, *41-, 66+)

WICU-TY (March 15, 1949) ch 12; power—316 kw visual, 158 kw aural, antenna height—780 feet above average terrain, 568 feet above

Address: 3514 State St Phone Glendale 4-5201. TWX ER 8381.
Licensee: Air-Way Inc.
Ownership: Edward Lamb is principal owner.
Network. ABC-TV (secondary), NBC-TV (primary).
Rep: Blair Tv.
Color facilities: network.
Highest hour rate: \$700.
Executives: Edward O. Lamb, pres, Ben McLaughlin, gen mgr; Robert Lunquist, coml mgr; Paul Whittingham, marketing dir; John Cook, film dir; William Babcock, prom mgr; Michael Csop, chief engr.
Radio affiliate: WICU.

WICU-TV Translator: W74AA North Warren, Pa., Conewango Valley Tv Inc, c/o Wendell Lawson, 101 Ditmar St, N. Warren

WSEE (April 25, 1954) ch. 35; power—137.5 kw visual, 687 kw aural, antenna height—931 feet above average terrain, 732 feet above ground

Address 1220 Peach St Phone Glendale 5-7575. TWX ER 8380
Licensee Great Lakes Television Co (original owner).
Ownership George J. Mead, 166%, John J. Mead, 13%, A R Minadeo, 122%; Jacob A. Young, 11.1%, J T. Simmons, 7.5%, John W. English, 69%, John J. Boland, 6.9%; James A. McBrier, 6%; B. Walker Sennett, 4.9%; Charles E Denny, 49% and others Messrs. English, McBrier and Boland each own 125% of WNAO-AM-FM-TV Raleigh, N. C. The Meads publish the Erie News and Times. See "Newspaper Ownership"
Network ABC-TV (secondary), CBS-TV (primary).

Network ABC-TV (secondary), CBS-TV (primary).

Rep Devney-O'Connell.
Color facilities network.
Highest hour rate \$300
Executives George J Mead, pres, Donald
Meyce, gen mgr, Flank Heilick, film dir;
Edward G Zellefrow, chief engi
Washington atty Haley, Wollenberg &
Rader

HARRISBURG, Dauphin County (ch. 27-, 55+,

WDTV (suspended operation but has not turned in construction permit) ch 71.
Address 228 Court St
Permittee Rossmoyne Corp
Ownership James A. McKenna Jr, 80%;
Edgar K. Smith, 20%
Washington atty McKenna & Wilkinson
Radio affiliate WCMB

Radio affiliate WCMB

WHP-TV (April 15, 1953) ch 55 power—
447 kw visual, 224 kw aural; antenna height—
910 feet above average teriain, 207 feet above ground
Address 216 Locust St. Phone Cedar 4-3211.

TWX HB 194.
Licensee WHP Inc (original owner)
Ownership The Telegraph Press (E J. Stackpole and family), 95%.
Network CBS-TV (primary), NBC-TV (secondary)
Rep Bolling.
Color facilities' network
Highest hour rate \$325
Executives Edward J Stackpole, pies, Cecil
M. Sansbury, coml & gen mgr. Brod Sevmour, prom & piog dir; Charles Baddorf, film buyer, John Price, news dir, E Daniel Leibensperger, chief engr
Washington alty Dow, Lohnes & Albertson Radio affiliate. WHP-AM-FM.

WTPA (June 19, 1953) ch 27; power—631kw

Radio affiliate. WHP-AMI-FM.

WTPA (June 19, 1953) ch 27; power—631kw visual, 515kw aural; antenna height—1,020 feet above average terrain, 505 feet above ground. Address 3235 Hoffman St. Phone Cedar 8-7171. TWX HB 91.

Licensee Patriot-News Co (original owner). Ownership. See Newhouse Stations in "Group Ownership." Also see "Newspaper Ownership" Network: ABC-TV (primary). Rep Harrington, Righter & Parsons Highest hour rate \$450 Color facilities network Executives Donald D Wear, gen mgr, Allen P Solada, coml mgr, Roy McCaulev prog dir & film buyer, Joe Bolton, piom mgi, Mike Ross, news dir; Paul D. Gross, chief engr Washington atty Dow, Lohnes & Albertson.

HAZLETON, Luzerne County (ch. 63)

WAZL-TV (not on air, granted Dec 18, 1952, target date unknown) ch. 63.
Address: Hazleton National Bank Bldg.
Phone: Gladstone 4-3531, TWX 42.
Licensee Hazleton Television Corp (original

Licensee Hazleton Television Congression owner).

Ownership: See Vic Diehm Assoc Stations in "Group Ownership."
Executives: Victor C Diehm, pres & gen mgr; Robert J Sacco, coml mgr; Don Murray, program dir, Paul Cerula, news dir & public relations dir; Elwood Tito, chief engr Washington atty: Kirkland, Ellis, Hodson, Chaffetz & Masters
Radio affiliate WAZL-AM-FM.

JOHNSTOWN, Cambria County (ch. 6, 19+,


WARD-TV (Sept 15, 1953) ch 56, power—
91 kw visual; antenna height—610 feet above
average terrain, 542 feet above ground. (CP
for ch. 19).
Address: Porch Bidg. Phone: Johnstown
7-0761 TWX 502
Licensee Rivoli Realty Co (original owner)
Ownership: Margaret E. Gartland, 415%;
Dr. George D. Gartland, 20%; Walter M.
Thomas, 16%, and others Principals also control WVAM-AM-FM Altoona, Pa.
Network ABC-TV (secondary), CBS-TV
(primary).

Network ABC-TV (secondary), CBS-TV (primary).

Rep Weed Television
Highest hour rate \$200.
Executives Walter M. Thomas, pres; William D. Confer, gen mgr, Agnes Davis, prog dir; James Malloy Jr, news dir, Cornelius Donatti, chief engr.

Washington atty: Fisher, Wayland, Duvall & Southmayd

& Southmayd Radio affiliate WARD-AM-FM.



The acid test of advertising is its effect on the cash register. And the profit-minded authority who knows the answers from experience is the local retailer.

In the Partland, Oregon market you'll satisfy more retailers (plus brokers, distributors, wholesalers) when you buy KOIN-TV. As businessmen and as viewers, they know first-hand the tremendous regional* acceptance that has made KOIN-TV one of the nation's truly influential advertising media.

Be as skeptical as the retailer and check for yourself. Ask the local man before you buy. You'll learn why more major advertisers have invested greater ad budgets with KOIN-TV than any other Portland TV station.



... ask anyone who lives here!

One of the Nation's Great INFLUENCE Stations Represented Nationally by CBS-TV Spot Sales

*7 of every 10 homes in Portland and 32 sur rounding Oregan and Washington counties

PENNSYLVANIA CONTINUED

WJAC-TV (Sept. 15, 1949) ch. 6; power—708 kw visual, 354 kw aural, antenna height—1,120 feet above average teriain, 175 feet above

1,120 feet above average terrain, 1,10 feet aground Address: 329 Main St. Phone. 7-8711. TWX JNTN-79
Licensee: WJAC Inc (original owner).
Ownership. Johnstown Tribune Publishing Co., 100%. Also see "Newspaper Ownership."
Network. NBC-TV (primary).
Rep Harrington, Righter & Parsons Color facilities. network, local film, local

Color facilities. network, local film, local live, local slides
Highest high rate \$1,000
Executives Walter W Kiebs, pres, Alvin D Schrott, exec vp & gen mgr, John H Hepburn coml mgr, Frank P Cummins, plog dir, Ronald Stephenson, news dir, Theodore Campbell, chief engr
Washington atty: Dow, Lohnes & Albeitson. Radio affiliate: WJAC-AM-FM

LANCASTER, Lancaster County (ch. 8-, 21+)

WGAL-TV (March 18, 1949) ch. 8, power—316kw \isual, 158kw aural, antenna height—1,000 feet above average terrain, 480 feet above ground
Addrcss: Lincoln Highway West. Phone:
Express 3-5851 TWX LN 34
Licensee: WGAL Inc (original owner).
Ownership. See Steinman Stations in "Group Ownership." See "Newspaper Ownership."
Network CBS-TV (primary), NBC-TV (primary)

Network CBS-TV (primary), NBC-TV (primary)
Rep Meeker
Highest hour rate: \$1,200
Color facilities network, local film, local
live, local slides
Video tape Ampex
Executives: Clair R. McCollough, pres & gen
mgr, J Robert Gulick, asst gen mgr in charge
of sales, Harold E Miller, station mgr; Paul
C Rodenhauser, program mgr; Harry J.
Shaub Ir, business mgr; Paul I Woodland,
promotion mgr, Robert H Zima, sls serv mgr,
Robert Malick, farm dir, J E Mathiot, technical dir
Washington atty Hogan & Hartson

cal dir Washington atty Hogan & Hartson Radio affiliate WGAL-AM-FM

Radio affiliate WGAL-AM-FM

WLAN-TV (not on air, granted Nov. 8, 1956, target date unknown) ch. 21.

Address 252 N. Queen St Permittee Peoples Broadcasting Co. Ownership. F. H. Altdoerffer, 81%; Barbara H. Altdoerffer, 12%, Samuel M. Altdoerffer, 7% F. H. Altdoerffer owns 51% of WKOP-AM-FM Binghamton, N. Y. Radio affiliate: WLAN.

LEBANON, Lebanon County (ch. 15+)

WLYH (Oct 15, 1953) ch 15, power-130 kw visual, 69 kw aural; antenna height— 880 feet above average terrain, 572 feet above

Address R. D #5. Phone Crestview 3-4551.
TWX LEB 351
Licensee: Triangle Publications Inc. (acquired station May 2, 1957)
Ownership See Triangle Stations in "Group Ownership" Also see "Newspaper Ownership."
Network. ABC-TV (primary)
Rep Blair Television Assoc
Color facilities network.
Highest hour rate \$300
Executives: Roger W. Clipp, vp & gen mgr
(Triangle pub), Joe Zimmerman, gen mgr
Washington atty. Lyon, Wilner & Bergson.

LEWISTOWN, Miffin County (ch. 75-)

LOCK HAVEN, Clinton County (ch. 32-)

wBPZ-TV (suspended operation: originally went on air March 1958) ch 32, power—18 2kw visual, 11kw aural, antenna height—300 feet above average terrain 150 feet above ground

ground Address 132½ E Main St Licensee. Lock Haven Broadcasting Corp. (original owner) Radio affiliate WBPZ.

MEADVILLE, Crawford County (ch. 62+)

NEW CASTLE, (See YOUNGSTOWN, OHIO) WKST-TV (see Youngstown, Ohio).

OIL CITY, Venango County (ch. 64)

PHILADELPHIA, Philadelphia County (ch. 3, 6-.

10, 17—, 23+, 29, *35—)

WCAU-TV (March 1, 1948) ch 10, power—
316kw visual, 158kw aural, antenna height—
1,000 feet above average terrain, 979 feet

1,000 feet above average terrain, 979 feet above ground Address City & Monument Aves, zone 31. Phone. Greenwood 7-8300. Licensee Columbia Broadcasting System (acquired station July 1958) Ownership. See CBS owned stations in "Groun Ownership". Network CBS-TV Rep CBS TV Spot Sales Highest hour rate \$3,800. Color facilities' network, local live, local film, local slides Video tape Ampex

Executives John Schneider, gen mgr; James E. Conley, coml mgr; John O. Downey, prog dir, Allen Ludlum, film buyer, Robert Pryor, prom mgr, Charles Shaw, news dir; Jack Leitch, chief engr Washington atty: Pierson, Ball & Dowd. Radio affiliates: WCAU-AM-FM.

WFIL-TV (Sept. 13, 1947) ch. 6; power—74.1 kw visual, 37 kw aural, antenna height—1,090 feet above average terrain, 1,116 feet above ground.
Address 46th & Market Sts, zone 39. Phone: Evergreen 2-4700. TWX PH 670
Licensee: Triangle Publications Inc. (original owner).

Ownership See Triangle Stations in "Group Ownership." Also see "Newspaper Ownernal owner).

Network ABC-TV (primary).

Rep Blair Tv.
Color facilities network, local film, local live, local slides
Highest hour rate \$4,000
Video tape Ampex (2) & RCA
Executives Roger W. Clipp, vp & gen mgr, George A Koehler station mgr; Lew Klein, prog dir, Kenneth W Stowman, gen sales mgr; Kenneth M. Curto, television sales mgr, David J. Bennett, exec asst to gen mgr, Henry E Rhea, chief engr; John C. Harlan, business mgr

mgr Washington atty Lyon, Wilner & Bergson, Radio affiliate. WFIL-AM-FM

*WHYY-TV (Sept 16, 1957) ch. *35; power—155kw visual, 83 2kw aural; antenna height—500 feet above average terrain, 585 feet above

ground.
Address 1622 Chestnut St, zone 3. Phone.
Locust 8-2370
Licensee WHYY Inc.
Video tape Ampex.
Executives William Goldman, pres; Richard
S Burdick, gen mgr.
Washington atty Kreiger & Jorgensen
Radio affiliate *WHYY-FM.

WPCA-TV (not on the air; granted Jan. 28, 1954; target date unknown) ch. 17.
Permittee Young People's Church of the Air Inc (acquired station February 1959) (See Percy B Crawford Stations in "Group Ownership").

WPHD (not on air, granted Sept. 28, 1955, target date unknown) ch 23
Address P. O. Box 376, Greenwich, Conn.
Permittee Ajax Enterprises.
Ownership See Herbert Mayer stations in "Group Ownership."

WRCV-TV (September 1941) ch 3, power—95.5 kw visual, 50 kw aural; antenna height—1,000 feet above average terrain, 1,116 feet ground

Address 1619 Walnut St., zone 3 Phone:
Locust 4-3700.
Licensee National Broadcasting Co. (acquired station Dec 21, 1955). Transfer to RKO General pending FCC approval
Ownership. See NBC Owned Stations in "Group Ownership"
Network: NBC-TV (primary).
Rep NBC Spot Sales.
Color facilities: network, local film, local live, local slides
Highest hour rate \$4,000.
Video tape Ampex (2)
Executives: Raymond W. Welpott, NBC vp & gen mgr of WRCV-AM-TV: Theodore H. Walworth Jr, station mgr, Chester R. Messervey, local sales mgr, Frank Hall, film buyer; John P. Wiley, prom & publicity mgr; Ernest T. Leiss Jr, news dir, George Lenfest, dir of operations
Radio affiliate WRCV operations Radio affiliate WRCV

wses (not on air, granted March 28, 1956, target date unknown) ch 29, power—219kw visual, antenna height—550 feet above average terrain, 630 feet above ground Address Western Savings Fund Bldg. Permittee Philadelphia Broadcasting Co Ownership William L Jones 57 1/7% Isadore B. Sley, 28 4/7%, Murray Borken 14 2/7%.

PITTSBURGH, Allegheny County (ch. 2-, 4+, 11, *13-, *16, 22, 53+)

KDKA-TV (Jan 11, 1949) ch 2, power— 100kw visual, 50kw aural, antenna height— 990 feet above average terrain, 683 feet above

100kw visual, bokw aural, antenna neight—
990 feet above average terrain, 683 feet above
ground.

Address. No. 1 Gateway Center, zone 22
Phone. Express 1-3000. TWX PG 188
Licensee: Westinghouse Broadcasting Co.
(acquired station 1955).
Ownership See Westinghouse Broadcasting
Co Stations in "Group Ownership"
Network CBS-TV (primary)
Rep. Television Advertising Representatives
Highest hour rate \$2,400.
Color facilities network
Video tape Ampex.
Executives. Donald H. McGannon, pres;
Harold C. Lund, vp, Jerome R Reeves, gen
mgr; Henry Green Jr, sales mgr; Robert
Novak, prog mgr & film buyer, David N. Lewis,
prom mgr; William M Burns, news dir, Raymond W. Rodgers, chief engr
Washington atty. John Steen
Radio affiliate KDKA-AM-FM

WENS (suspended operation but has not

wens (suspended operation but has not turned in construction permit) ch 22; power—200kw visual, antenna height—870 feet above average terrain, 552 feet above ground. Address Carlton House Permittee. Telecasting Inc. Ownership Thomas P Johnson, 27 26%; Oliver Tyrone Corp, 10 9% and others.

wiic (Sept. 1, 1957) ch. 11; power—316 kw visual, 158 kw aural; antenna height—1,000 feet above average terrain, 847 feet above ground.

Address: 341 Rising Main Ave., zone 14.

feet above average terrain, 847 feet above ground.

Address: 341 Rising Main Ave., zone 14. Phone: Fairfax 1-8700. TWX PG 16 Licensee: WHC Inc. (original owner).

Ownership: P. G. Pub. Co. (Pittsburgh Post-Gazette & Sun-Telegraph), 50%; H. Kenneth Brennen, 16.68%; Margaret M. Brennen and Mary Thelma Bergenser, each 16.66%. P. G. publishes the Toledo (Ohio) Blade. The Brennen family owns WHJB Greensburg, Pa. (See "Newspaper Ownership.")

Network: NBC-TV (primary).

Rep. Blair Tv.

Color facilities: network.

Highest hour rate: \$2,000.

Video tape. Ampex (2)

Executives. H. K. Brennen, pres; Robert A. Mortensen, exec vp & gen mgr, Roger D Rice, sales mgr, Shelton Weaver, operations & prod mgr & film buyer; Caley E. Augustine, public relations & prom dir, J Robert Holland, news dir; Henry R. Kaiser, chief engr

Washington atty Segal & Marmet.

WKJF-TV (began operation September 1953, supported Livit 1954)

wasnington atty Segal & Marmet.

wkjf-Tv (began operation September 1953, suspended July 1954, but has not turned in construction permit) ch. 53
Address: 1715 Grandview Ave., zone 11.
Phone Hubbard 1-2626
Licensee Agnes J Reeves Greer
Ownership See Agnes Jane Reeves Greer Stations in "Group Ownership." Also see "Newspaper Ownership."
Washington atty: Dow, Lohnes & Albertson.
Radio affiliate: Wkjf-FM.

*WOED (April 1 1954) ch. 13, power—

Radio affiliate: WKJF-FM.

*WQED (April 1, 1954) ch 13, power—
203 kw visual, antenna height—660 feet above average terrain, 600 feet above ground. Address. 4337 Fifth Ave., zone 13. Phone: Museum 3-1300

Licensee Metropolitan Pittsburgh Educational Television Station (original owner). Video tape Ampex.

Executives Leland Hazard, chmn of board; William C. Dempsey, gen mgr, Robert C Currie Jr., asst gen mgr; Edward L. Herp, prog dir; Kathleen Dalzell, film buyer; John Howard, prom mgr; Col J. J Sustar, news dir, Larry Flavin, chief engr.

Washington atty: Fischer, Willis & Panzer.

*WQEX (Sept 14, 1959) ch 16; power—138

*WQEX (Sept 14, 1959) ch 16; power---138 kw visual 692 kw aural; antenna height---710 feet above average terrain, 600 feet above ground.

710 feet above average terrain, 600 feet above ground.
Address: 4337 Fifth Ave, zone 13. Phone: Museum 3-1300
Licensee: Metropolitan Pittsburgh Educational Television Station (original owner).
Video tape. Ampex.
Executives. Leland Hazard, chmn of board; William C Dempsey, gen mgr; Robert C. Currie Jr, asst gen mgr, Edward L. Herp, progdir, Kathleen Dalzell, film buyer; John Howard, prom mgr, Larry Flavin, chief engr.
Washington atty: Fischer, Willis & Panzer.
WTAE (Sept. 14, 1958) ch. 4, power—100 kw visual, 50 kw aural; antenna height—960 feet above average terrain, 1,066 feet above ground. Address 400 Ardmore Blvd., zone 30. Phone: Churchill 2-4300. TWX PGH 435
Licensee: Television City Inc. (original owner).

Licensee: Television City Inc. (original owner).

Ownership: WCAE Inc. (Hearst), 50%; Earl F. Reed and estate of I. D. Wolf Jr., as voting trustees, 50% For Hearst interests see Hearst Stations in "Group Ownership." Also see "Newspaper Ownership"
Network ABC-TV (primary).
Rep: Katz.
Color facilities: network.
Highest hour rate. \$1800.
Video tape Ampex Executives. Leonard Kapner, exec vp; Flanklin C. Snyder, vp & gen mgr; Alan Trench, sales mgr, Preston Stover, prog & operations mgr, Howard F. Reser, film mgr; C. Greg Van Camp, prom mgr; David Murray, news dir, Louis Wagner, engineering dir
Washington atty Dempsey & Koplovitz Radio affiliate WCAE-AM-FM

READING, Berks County (ch. 33+, 61-)

WHUM.TV (February 1953, suspended operations Sept 6, 1956, but still holds construction rermit) ch 61
Address Berkshire Hotel. Phone Franklin 6-3987

Licensee Eastern Radio Corp. (original

McGee, 4.6%, voting trust, 5816%.
Executives: Robert G. Magee, pres & gen

mgr Washington atty Arnold, Fortas & Porter. Radio affiliate. WHUM,

SCRANTON, Lackawanna County (ch. 16-, 22-,

WBRE-TV (see Wilkes-Barre, Pa).

wDAU-TV (June 7, 1953) ch. 22; power—
447 kw visual; antenna height—1,350 feet
above average terrain, 421 feet above ground.
Address 1000 Wyoming Ave. Phone. Diamond 2-7634 TWX SN 7210
Licensee: Scranton Broadcasters Inc, (original owner)
Ownership. Mrs. M. E. Megargee and family,


Network CBS-TV (primary).
Rep. H-R Television.
Color facilities: network.
Highest hour rate. \$600.

this is...Pittsburgh

HEART OF AMERICA'S INDUSTRIAL MIGHT,



which has been acclaimed throughout the world for its remarkable achievements and its continuing vitality...



Represented Nationally By BLAIR-TV

PENNSYLVANIA CONTINUED

WDAU-TV (Continued)

Executives M. E. Megargee, pres; Vance L. Eckersley, vp & gen mgr, Francis H. Conway, gen sales mgr, Moit Rosenthal, prog dir & film buver, R. E. McDowell, station mgr; Doug Holcomb prom & advertising dir; Tom Powell, news & public affairs dir, K. R. Cooke, chief engr, Dorothy Mugford, catv liaison Washington atty Dow, Lohnes & Albertson, Radio affiliate WGBI-AM-FM.

WNEP-TV (1953) ch 16, power—537 kw visual 275 kw aural, antenna height—1,240 feet above average teriain, 1257 feet above

feet above average teriain, 125 7 feet above glound
Address 333 Madison Ave, zone 3 Phone
Diamond 3-1245 TWX SN 7220
Licensee Northeastern Pennsylvania Broadcasting Inc (original owner)
Ownership. See Transcontinent Stations in
"Group Ownership."
Network ABC-TV (primarv)
Rep Petry
Color facilities network.
Highest hour rate \$600
Evecutives Thomas P Shelburne, exec vp & gen mg; John C Walters, business mgi, Malcolm W Dale, gen sales mgr, Hal Berg, prog mgn Bill Williams, asst prog mgr, Thomas P Shelburne, film buyer, George A Sperry, prom mgr, Claude Martin, news dir, Roswell J Parker, engineering mgr, Chester Sawicki, asst engineering mgr
Washington atty: Covington & Burling.
WNEP-TY Translators: W73AC Clarks Sum-

WNEP-TV Translators: W73AC Clarks Summit, Pa Northeastern Pennsylvania Broadcasting Inc. c/o Thomas P Shelburne, 333 Madison Ave, Scranton; W83AA Palmerton, Pa, Upper Lehigh Translator Service Corp. c/o J S Costenbader, 820 Lafayette Ave., Palmerton. C/O J S Palmerton

WTVU (suspended operation but has not turned in construction permit) ch. 44, power—13 2km antenna height—1,280 feet above average teriain, 371 feet above ground Address Hotel Jermyn.
Permittee Appalachian Co
Ownei hip. Frank Collins and wife, 100%

SHAMOKIN, Northumberland County (ch. 65)

SHARON, Mercer County (ch. 39+)

SHINGLEHOUSE, Potter County (ch. 26+)

STATE COLLEGE, Centre County (ch. *48+)

WILKES-BARRE, Luzerne County (ch. 28, 34)

WILKES-BARRE, Luzerne County (ch. 28, 34)

WBRE-TV (Jan 1, 1953) ch. 28; power—
589 kw visual, antenna height—1,200 feet above average terrain, 429 feet above ground. Addiess 62 S Franklin St Phone Valley 3-3101. TWX WKBR 7260.
Licensee WBRE-TV Inc. (original owner) Ownership: Louis G Baltimore, 64 4%; David M Baltimore and wife, 35.6% Licensee also owns WSCR Scranton, Pa
Network NBC-TV (primary)
Rep Headley-Reed Coloi facilities network, local film, local live, local slides
Highest hour rate \$625
Executives: Louis G. Baltimore, pres; David M. Baltimore, vp & gen mgr, Ernest Lewis coml mgi, Franklin D Coslett, prog dir, film buyer & news dir; Fred Foerster, prom mgr, Chas, Sakoski Sr., chief engr
Washington atty Hogan & Hartson Radio affiliate WBRE-AM-FM

WBRE-TV Translators: W79AC Clarks Sum-

WBRE-TV Translators: W79AC Clarks Summit, Balton and Waverly, Pa, WBRE-TV, c/o David M Baltimore, 62 S. Franklin St, Wilkes-Barre W73AA Palmerton, Slatedale and Slatington, Pa., Upper Lehigh Translator Service Corp. c/o J. S. Costenbader, 820 Lafayette Ave, Palmerton. Palmerton

WNEP-TV (see Scranton, Pa.).

WILLIAMSPORT, Lycoming County (ch. 36-)

WRAK-TV (not on air, granted Nov. 12, 1952, target date unknown) ch. 36
Address 1561 W. Fourth St.
Permittee WGAL Inc.
Ownership: See Steinman Stations in "Group
Ownership" See "Newspaper Ownership."
Washington atty: Hogan & Hartson.
Radio affiliates WRAK-AM-FM.

YORK, York County, (ch. 43, 49)

WNOW.TV (Suspended operation, originally on all Nov. 9, 1953) ch 49; power—10 2 kw visual, antenna height—660 feet above average terrain, 384 feet above ground.
Address. 25 S Duke St. Phone: 2-7821 Licensee: WNOW Inc. (acquired station August 1957).

PAGE A-86 • 1960 BROADCASTING YEARBOOK

Ownership See Good Neighbor Stations in "Group Ownership"
Radio affiliates. WNOW-AM-FM.

WSBA-TV (Dec. 22, 1952) ch. 43, power— 132 kw visual, 661 kw aural, antenna height— 530 feet above average terrain, 419 feet above

Address. P. O. Box 1868. Phone 2-5531 TWX 69

Susquehanna Broadcasting Co. Licensee

Licensee Susquehanna Broadcasting Co. (original owner)

Ownership' Estate of Louis J. Appell, 88% (voted by executors Louis J. Appell Jr., George N. Appell and Helen P. Appell, each of whom has minority interests of own) Louis J. Appell Jr has a 25% interest in WCTC-AMFM New Brunswick, N. J., 10% of WARM Scranton, Pa, and 10% of WHLO Akion, Ohio. Susquehanna Broadcasting Co. also owns 90% of WARM and 10% of WHLO See Susquehanna Stations in "Group Ownership."

Network' ABC-TV (primary).

Rep. Betty Luster Assoc.

Highest hour rate: \$200

Executives' Louis J. Appell Jr., pres, Robeit M. Stough, sta mgr. & natl sls mgr. Roy O. Bishop, piog mgr., film buyer, David A. Flanklin, prom dir, Glenn W. Winter, chief engr.

Washington atty. Loucks, Zias & Jansky. Radio affiliate. WSBA.

RHODE ISLAND

'Non-commercial educational.

PROVIDENCE, Providence County (ch. 10+, 12+, 16, *36+)

WJAR-TV (July 10, 1949) ch 10; power—316 kw visual, 158 kw aural; antenna height—920 feet above average terrain, 853 feet above

Address 176 Weybosset St, zone 2 Phone Gaspee 1-8255 TWX PR 92 Licensee The Outlet Co (oliginal owner) Ownership The Outlet Company is a depart-

ment store Network. ABC-TV (secondary), NBC-TV

Network. ABC-TV (secondary), NBC-TV (primary)
Rep Petrv
Color facilities network
Highest hour rate. \$1,400.
Video tape Ampex
Executives. J. S. Sinclair, pres & gen mgr,
David J. Shurtleff, sta mgr, Frederick Griffiths, prog dir, Chester Dowling, film buvei
John Burpee, prom mgr, Wairen Walden, news
dir, Thomas C. J. Prior, chief engr.
Washington atty Dow, Lohnes & Albertson
Radio affiliate WJAR.

WNET (not on air, suspended operation but has not turned in construction permit) ch. 16. Address: P O Box 1533
Permittee: Ch. 16 of Rhode Island Inc. Ownership Harold C. Arcaro, Samuel Hamin and John M Dunne each 30 66% Frank Lyman Jr has option to buy 16%. Mr. Arcaro owns 16%% of WRIB Providence. Mr. Lyman owns WTAO-AM-FM Cambridge and WXHR (FM) Woburn, both Massachusetts.

Washington atty Cottone & Scheiner.

WPRO-TV (March 27, 1955) ch 12; power—309 kw visual, 182 kw aural, antenna height—610 feet above average terrain, 557 feet above

on the state of th

SOUTH CAROLINA

*Non-commercial educational.

AIKEN, Aiken County (ch. 54)

ANDERSON, Anderson County (ch. 40, 58—)

WALM-TV (December 1953) ch. 40; power—
170kw visual, antenna height—380 feet above average terrain, 418 feet above ground.
Address 321 Kingsley Rd. Phone: Canal 6-1511. TWX 6030.

Permittee Wilton E, Hall (original owner).
Ownership: Mr. Hall is publisher of the Anderson Independent and the Daily Mail.
Also see "Newspaper Ownership"
Network: ABC-TV (primary). CBS-TV (secondary).

ondary).

Rep: Devney-O'Connell, Dora-Clayton (south-

east).
Highest hour rate \$150
Executives: Glenn P. Warnock, gen mgr;
John McCallum, sales mgr; M. Gilliard, prod
dir; Earl Cosens, engrg dir.
Washington atty Cottone & Scheiner.
Radio affiliates: WAIM, WCAC (FM).

CAMDEN, Kershaw County (ch. 14)

CHARLESTON, Charleston County (ch. 2+. 4. 5+, *7-, 17+)

WCSC-TV (June 19, 1953) ch. 5, power—100 v visual, 50 kw aural, antenna height—1,000 et above average terrain, 1,044 feet above

ground
Addiess. 485 East Bay. Phone: Raymond
3-8371 TWX CS 336
Licensee WCSC Inc (original owner).
Ownership John M Rivers, 63.7% and others.
Network CBS-TV (primary), ABC-TV (sec-

Network CBS-TV (primary), ABC-TV (secondary)
Rep Peters, Griffin, Woodward.
Color facilities. network
Highest hour rate \$400
Executives. John M Rivers, pres; Roland
Weeks, station mgr, Virgil V. Evans, national
coml mgr, Ralph E. Thornley, regional sales
mgr, Charles E Hall, prog dir & film buyer,
Lois Marshall, prom mgr, Kenneth M. Klyce,
news dir, A Rudy Hughes, chief engr
Washington atty Dow, Lohnes & Albertson.
Radio affiliate. WCSC-AM-FM.

WCIV (not on air, target date unknown)
ch 4, power— 100 kw visual; antenna height—
380 feet above average terrain, 420 feet above
ground.

380 feet above average terrain, 420 feet above ground.
Address: P. O Box 297. Phone: Raymond 2-2961. TWX CS 317
Licensee Atlantic Coast Broadcasting Corp. of Charleston (original owner).
Ownership Chailes E. Smith, George H. Clinton and Douglas L Manship, each 28.6%, David W. Jefferies and Dorothy A Marks, each 10%.

10%.
Network: ABC-TV (primary).
Executives. Charles E. Smith, pres; David
W Jefferies, chief engr.
Washington atty Cohn & Marks
Radio affiliate. WTMA-AM-FM.
WUSN-TV (Sept. 1, 1954) ch 2; power—
100kw visual, 53kw aural; antenna height—
790 feet above average terrain, 842 feet above

790 feet above average terrain, 842 feet above ground.
Address. Box 879. Phone: Tulip 4-4141.
TWX CS 295
Licensee Reeves Bcstg. & Development Corp Ownership Hazard E Reeves, 43 4%, Christiana Oil Corp., 13.3%, J Drayton Hastie and family, 11 8%, and others.
Network: NBC-TV, ABC-TV
Rep Select Stations (Last), James S. Ayers (South), Bolling (West).
Highest hour rate \$400
Color facilities. network
Video tape. Ampex
Executives: J Drayton Hastie, pres & gen mgr; Douglas Bradham, asst mgr; Ansley Cohen, natl sales mgr, Grange S. Cuthbeit Jr., local sales mgr, Ed Webb, prod mgr, Gray Carroll, film supervisor; Bob Tamblyn, news dir; Mis. Dene Callahan, prom mgr, Walter Nelson, chief engr
Washington atty Eliot Lovett. chief engr Washington atty Eliot Lovett.

CLEMSON, Oconee County (ch. *68)

COLUMBIA, Richland County (ch. 10-, *19+, 25--, 67+)

WIS-TV (Nov. 7, 1953) ch. 10; power—316 kw visual, 158 kw aural, antenna height—1,550 feet above average terrain, 1,526 feet above ground

ground
Address 1111 Bull St. Phone Alpine 3-6431.
TWX CO-7145
Licensee Broadcasting Co. of the South
(original owner)
Ownership See Broadcasting Co of the
South Stations in "Group Ownership."
Network: NBC-TV (primary), ABC-TV (secondary)

Network' NBC-TV (primary), ABC-1v (secondary)
Rep Peters, Griffin, Woodward
Color facilities' network
Highest hour rate \$575 (\$650, effective Sept.
1, 1960)
Executives G. Richard Shafto, exec vp,
Charles A Batson vp & managing dir; Law
Epps, coml mgr, Dixon Lovvorn, prog dir &
film buyer, Thomas C Cureton, prom mgr, Bob
Hickman, news dir, Paul E Welcome, chief
eng!

engt
Washington atty Dow, Lohnes & Albertson
Radio affiliate WIS.

WNOK-TV (Sept. 1, 1953) ch. 67; power--7! lkw visual, 47.5kw aural; antenna height624 feet above average terrain, 536 feet above
ground.
Address: P. O. Box 5307. Phone: Alpine
2-7737 TWX CO 7076
Licensee. Palmetto Radio Corp. (original
owner)

owner)
Ownership Irwin Kahn, 312%; Jules W.
Lindau III, 10.3%; Samuel Litman, 9.7%, and
others
Network CBS-TV (primary).
Rep Raymer
Highest hour rate \$200.
Color facilities: network
Executives H. Moody McElveen Jr., vp &
gen mgr; David C Phillips, coml mgr; Graham M. Thomas, prog dir & film buyer;
Pat Conder, prom dir, Thom H. Billington,
news dir; Charlton W Bowers, chief engr
Washington attv Covington & Burling.
Radio affiliate: WNOK-AM-FM.

CONWAY, Horry County (ch. 23--)

FLORENCE, Florence County (ch. 13+, 60)

WBTW (Oct. 18, 1954) ch. 8; power—316 kw visual, 191 kw aural; antenna height—790 feet above average terrain, 824 feet above ground.

Address: P. O. Box 630. Phone: Mohawk 2-1565. TWX FLRC 361. Jefferson Standard Broadcasting Co. (original owner).

Ownership: See Jefferson Standard Life Insurance Co. stations in "Group Ownership." See also "Newspaper Ownership." Network: CBS-TV (primary). ABC-TV (secondary). NBC-TV (secondary). NBC-TV (secondary). NBC-TV (secondary). Rep: CBS Television Spot Sales. Color facilities: nctwork. Highest hour rate: \$400. Executives: Joseph M. Bryan, pres; Charles H. Crutchfield, exec vp and gen mgr; J. William Quinn, managing dir; John H. Brock, sales mgr; George B. Burnette, prog, prod mgr & film buyer; Whitefoord Smith, prom & pub mgr; Arthur Strickland, news dir; Emil A. Sellars, engr mgr.

engr mgr.
Washington atty: Kirkland, Ellis, Hodson,
Chaffetz & Masters.

GEORGETOWN, Georgetown County (ch. 27-)

GREENVILLE, Greenville County (ch. 4-, 23-) *29) (See Spartanburg, S. C. and Asheville, N. C.)

WFBC-TV (Dec. 31, 1953) ch. 4; power—100kw visual, 50kw aural; antenna height—2,000 feet above average terrain, 892 feet above

2,000 feet above average terrain, 892 feet above ground.

Address: Box 1140. Phone: Cedar 9-1321.

TWX GV 6011.

Licensee: WMRC Inc. (original owner).

Ownership: Greenville News-Piedmont Co. (Greenville News and Piedmont), 48.3%; Robert A. Jolley and family, 9% and others. Greenville News-Piedmont Co. owns Asheville (N.C.) Citizen-Times (WWNC Asheville). Also see "Newspaper Ownership."

Network: NBC-TV (primary).

Rep: Avery-Knodel.

Highest hour rate: \$700.

Color facilities: network.

Video tape: Ampex.

Executives: R. A. Jolley, pres; Wilson C. Wearn, asst to pres; Kenneth Beachboard, mgr; R. Q. Glass Jr., coml mgr; Norvin C. Duncan Jr., asst mgr & prog dir; Richard A. Luben, prod dir; Charles Howard, film dir; Edna L. Seaman, prom mgr; Lee Kanipc, news dir; William E. Garrison, chief engr.

Washington atty: Dow, Lohnes & Albertson. Radio affillate: WFBC-AM-FM.

WGVL (not on alr; suspended operation but

WGVL (not on air; suspended operation but has not turned in construction permit) ch. 23; power—17kw visual; antenna height—1,130 feet above average terrain, 131 feet above ground.

Address: Calhoun Towers.
Licensee: Greenville Tv Co.
Ownership: R. M. Caine, 40.7%; Edgar M.
Norris, 6.7%; Calvin F. Teague, 3.4%; Ben K.
McKinnon, 2.2%; Lewis Village, 5%; Vivian M. Manning, 5%; Burnet R. Maybank, 3%, and others.

Washington atty: Fisher, Wayland, Duvall & Southmayd.

WLOS-TV (See Asheville, N. C. listing).

GREENWOOD, Greenwood County (ch. 21-)

LAKE CITY, Florence County (ch. 55+)

LANCASTER, Lancaster County (ch. 31-)

LAURENS, Laurens County (ch. 45-)

HAMILTON-LANDIS & ASSOCIATES, Inc. NATIONWIDE MEDIA BROKERS WASHINGTON, D. C., CHICAGO, DALLAS, SAN FRANCISCO SELL MORE RADIO & TELEVISION STATIONS IN THE EAST—NEAREST OFFICE IS— 1737 DeSALES ST., N.W., WASHINGTON EXECUTIVE 3-3456

MARION, Marion County (ch. 43-)

NEWBERRY, Newberry County (ch. 70)

ORANGEBURG, Orangeburg County (ch. 44-)

NORTH AUGUSTA, Aiken County WEDW-TV (See Augusta, Ga., listing).

ROCK HILL, York County (ch. 61-)

SPARTANBURG, Spartanburg County (ch. 7+, 17-, 74-) (See Greenville, S. C. and Asheville, N. C.)

WSPA-TV (April 29, 1956) ch. 7; power—257 kw visual, 144 kw aural; antenna height—1,182 feet above average terrain, 445 feet above ground. Address: 224 E. Main St. Phone: 33621. TWN

Licensee: Spartan Radiocasting Co. (original

Ownership: Walter J. Brown and family 53.2%; D. S. Burnside and wife, 4.16%, and

Network: CBS-TV (primary).

Network: CBS-TV (primary).
Rep: Hollingbery.
Color facilities: network, local film, local live, local slides.
Highest hour rate: \$500.
Executives: Walter J. Brown, pres & gen mgr; Roger Shaffer, natl sales mgr; Jim Hobbs, asst mgr for programs & operations, film buyer; William A. Adams, prom mgr; Charlie Newcomb, news dir; Robert E. Leach, chief engr; Jack Sholar, local & regional sales mgr.
Washington atty: Dempsey & Koplovitz.
Radio affiliate: WSPA-AM-FM.

SUMTER, Sumter County (ch. 47)

UNION, Union County (ch. 65-)

SOUTH DAKOTA

Non-commercial educational

ABERDEEN, Brown County (ch. 9-, 17+)

**EXAB-TV (Nov. 28, 1958) ch. 9; power—60.6 kw visual, 30 kw aural; antenna height—310 feet above average terrain, 340 feet above ground.

Address: Country Club Road. Phone: Baldwin 5-4350. TWX AD 8389.

Licensee: North Dakota Broadcasting (original owner).

Dickinse: North Dakota Broadcasting (original owner).

Ownership: See North Dakota Broadcasting Co. Stations in "Group Ownership."

Network: NBC-TV (primary), ABC-TV (secondary).

Rep: Weed; Bill Hurley, Minneapolis.
Color facilities: network.
Highest hour rate: \$150.
Executives: John W. Boler, pres & owner; Neal Edwards, gen mgr, coml mgr & film buyer; Dick Dunn, prog dir & news dir; Tom Cameron, prom mgr; Comet Haroldson, chief engr.

Washington atty: D. F. Prince.

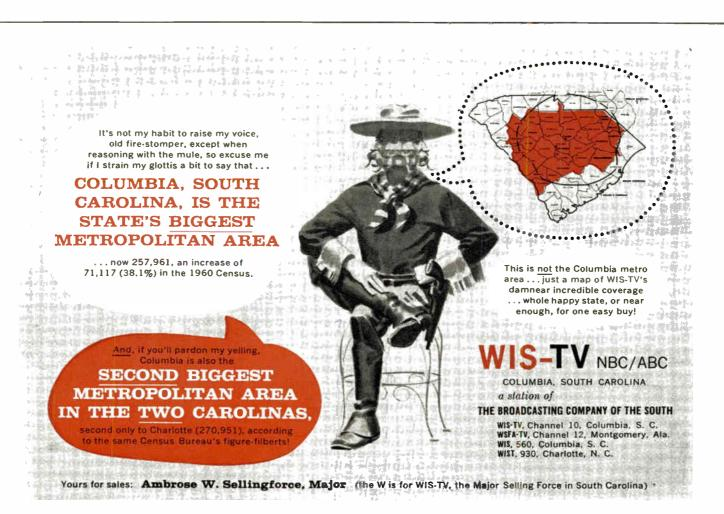
BELLE FOURCHE, Butte County ch. 23+)

BROOKINGS, Brookings County (ch. *8, 25)

DEADWOOD, Lawrence County KDSJ-TV (See Lead, S. D.)

FLORENCE, Codington County

KDLO-TV ch. 3 (see (Watertown, S. D.).



SOUTH DAKOTA CONTINUED

HOT SPRINGS, Fall River County (ch. 17+)

HURON, Beadle County (ch. 12+, 15+)

LEAD, Lawrence County (ch. 5-, 26)

KDSJ-TV (January 1960) ch 5, power-251 kw visual, antenna height—428 feet above average terrain, 222 feet above ground.
Address. 745 Main St., Deadwood.
Licensee The Heart of The Black Hills Stations (original owner).
Ownership: See Heart of the Black Hills stations in "Group Ownership"
Rates. KDSJ-TV is satellite of KRSD-TV Rapid City, S D
Washington att. A L Stein
Radio affiliate KDSJ Deadwood

MADISON, Lake County (ch. 46)

MITCHELL, Davison County (ch. 5+, 20-)

KORN-TV (1960) ch 5 power—23 i kw visual, antenna height—570 feet above average terrain, 569 feet above ground
Licensee Mitchell Broadcasting Assn (orig-

inal owner)
Ownership Raymond V. Eppel, 100%
Executives: R V. Eppel, pres & gen mgr,
M A Johnson, coml mgi

MOBRIDGE, Walworth County (ch. 27-)

PIERRE, Hughes County (ch. 10+, *22+)

RAPID CITY, Pennington County (ch. 3+, 7+,

KOTA-TV (July 1, 1955) ch. 3; power—72 4 kw visual, 36 3 kw aural, antenna height—340 feet above average terrain, 350 feet above ground

Address P O Box 1752. Phone Fillmore 2-2000, TWX RC 8481 Licensce Duhamel Enterprises Inc. (original

owner).
Ownership' See Duhamel Enterprises Stations in "Group Ownership"
Network ABC-TV (secondary), CBS-TV (sec-

ondary) Rep Headley-Reed; Wayne-Evans & Assoc.

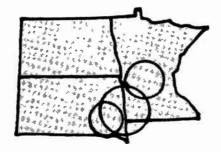
Rep Headley-Reed; Wayne-Evans & Assoc. (Minneapolis).
Highest hour rate \$200
Executives Helen S Duhamel, pres & gen mgr, William F Turner, business & comi mgr, William F Turner, business & comi mgr, William Goodhope, tv prog dir, Dan Lesmeister, operations dii, Polly Weedman, womens' dir, Harlcy Hanson, sports dir, Cliff Pike, farm & ranch editor, Elmer Nelson, chief engr Washington atty Fisher, Wayland, Duvall & Southmayd Radio affiliate KOTA.

KRSD-TV (Jan 22, 1958) ch 7; power—257 kw visual, 129 kw aural, 540 feet above average terrain 422 feet above ground Address 1438 Mountain View Rd Phone Filmore 2-6050. TWX RC 8491
Licensee The Heart of the Black Hills Stations (original owner)
Ownership See Heart of the Black Hills stations in "Group Ownership"

COVER the RICH

SIOUX EMPIRE with the SIOUX NETWORK

Command attention . . . command sales . . . in the rich Sioux Empire Farm Market . . . where you reach 1,109,000 buyers in more than 220,000 television households -without duplication of Sioux City (Iowa) stations. Buy the General Kommand stations—KSOO-TV, Sioux Falls, S. Dak . . . KORN-TV, Mitchell, S. Dak . . . KCMT Television, Alexandria, Minn.



ONE BUY Gets You This RICH Farm Market!

The Sioux Empire is the "big income" farm area—way over one billion dollars annually (\$1,164,655,600 to be exact) . . . where CSI per household figures out at \$4,862. And you can reach this market with one order . . . cover the heartland of the Sioux Empire with KSOO-TV... the rich southeast portion of the Empire's great corn country with KORN-TV... and the lush dairyland with KCMT!

> Command the market . . . Command the audience, with the



SIOUX EMPIRE NETWORK

KSOO-TV, Sioux Falls, S. Dak. NBC Channel 13 KCMT, Alexandria Minn. NBC Channel KORN-TV, Mitchell, S. Dak. NBC Channel 5

Represented nationally by Avery-Knodel Inc. Minneapolis, Minn., Harry Hyett, FEderal 9-7179

Network' NBC-TV (primary).
Rep' Meeker,
Color facilities' network.
Highest hour rate \$180
Executives Eli Daniels, pres, Truman H.
Walrod, station mgr, coml mgr & film buver;
Faith Walrod, prom mgr, Tru Ward, news dir;
Lyle Benson, chief engr
Washington atty' Samuel Miller.
Radio affiliate, KRSD

RELIANCE, Lyman County (ch. 6-)

RELIANCE, Lyman County (ch. 6—)

RPLO-TV (July 1957) ch 6 power—100kw visual, 100 kw aural, antenna height—1,110 feet above average terrain, 711 feet above ground. Address Reliance Phone (Sioux Falls) 4-5841. TWX SX 8314.

**Licensee Midcontinent Broadcasting Co. (original owner) Ownership. See BFR stations in "Group Ownership."

Network CBS-TV (primary), ABC-TV (secondary) NBC-TV (secondary)

Rep H-R Television

Highest hour rate See KELO-TV Sioux Falls, S D (parent station)

Executives Joe Floyd, gen mgr, Evans A Nord, coml & prog mgr.

Washington atty. Dow, Lohnes & Albertson

SIOUX FALLS, Minnehaha County (ch. 11, 13+. 38+, *44-)

MELO-TV (May 1953) ch. 11; power —221kw visual, 123kw aura, antenna height—982 feet above average terrain, 1,032 feet above ground Address. Phillips at 13th Phone Edison 8-9631. TWX SX 8314.

Licensee Midcontinent Broadcasting Co (original owner)
Ownership See BFR Stations in "Group Ownership"
Network ABC-TV (secondary), CBS-TV (primary) NBC-TV (secondary)
Rep H-R Television, Harry S. Hyelt (Minneapolis)
Color facilities Network
Highest hour rate \$700 (Sold in combination with KDLO-TV Watertown, S D and KPLO-TV Reliance, S. D)
Executives. Joe Floyd, gen mgr, Evans A Noid, coml & prog mgr, Bob Johnson, film buyer Jack Townsend, sales prom mgr, Doug Hill, news dir, Les Froke, chief engr.
Washington atty Dow, Lohnes & Albertson Radio affiliate: KELO.

KELO-TV Translators: K33AI Spencer, Iowa, owned by Spencer Area Television Inc, P O Box 528, Spencer.

Box 528, Spencer.

RSOO-TV (July 31, 1960) ch. 13, nower—316 kw visual, 158 kw aural; antenna height—1060 feet above average terrain, 2718 feet above ground

Address 205 N. Phillips Ave. Phone Edison
4-5601 TWX SX FS 8323

Licensee KSOO Tv Inc (original owner)
Ownership. Morton H. Henkin, 50 7%, Thomas Barnstuble, 19%; Harold W Bangert, 10%;
Earl C Reineke, 10%, and Julius Hetland, 10%
Network. NBC-TV (primary)
Rep Avery-Knodel; Harry S Hyett (Minneapolis)
Color facilities: network.
Highest hour rate \$450.
Executives Mort Henkin, pres & gen mgr;
Tom Barnes, exec vp & film buyer, Wade Patterson, gen sales mgr; Ed Starr, regional & local sales mgr, Julius Hetland, vp for engineering; Ken Moore, prod dir; Bob Wheeler, film dir; George Good, news dir; Max E Pierce, tech dir

Washington atty Segal & Marmet

Washington atty Segal & Marmet Radio affiliate. KSOO.

STURGIS, Meade County (ch. 20)

VERMILLION, Clay County (ch. *2+, 41)

*KUSD-TV (granted March 1960, target date not announced) ch. 2, power—167 w visual, 84 w aural; antenna height—160 feet above average terrain, 150 feet above ground.

Permittee U. of South Dakota.
Radio affiliate KUSD.

WATERTOWN, Codington County (ch. 3-, 35+)

**RDLO-TV (Florence) (September 1955) ch 3; power—100kw visual, 60kw aural, antenna height—841 feet above average terrain, 856 feet above ground.

Address Garden City, S. D. Phone (Sloux Falls) 4-5841. TWX SX 8314.

Licensee. Triple City Broadcasting Co (original owner)

Ownership: See BFR Stations in "Group Ownership."

Ownership: See BFR Blattons ...
ership."
Network CBS-TV (primary), ABC-TV (secondary), NBC-TV (secondary).
Rep: H-R Television.
Highest hour rate: See KELO-TV Sloux Falls, S D. (parent station).
Executives: Joe Floyd, gen mgr; Evans A.
Nord, coml & prog mgr; M. A. Stoneking, resident mgr; John Gort, chief engr.
Washington atty: Dow, Lohnes & Albertson.

WINNER, Tripp County (ch. 18-)

YANKTON, Yankton County (ch. 17-)

TENNESSEE

*Non-commercial educational

ATHENS, McMinn County (ch. 14+)

BRISTOL, Tenn., Sullivan County-BRISTOL, Va., Washington County (ch. 5+, 46-) WCYB-TV (see Bristol, Va).

WJHL-TV (see Johnson City, Tenn.).

CHATTANOOGA, Hamilton County (ch. 3+, 9, 12-, 43+, 49+, *55-)

WDEF-TV (April 25, 1954) ch 12; power—316 kw visual, 158 kw aural, antenna height—990 feet above average terrain, 378 feet above

Address 3300 Broad St. Zone 8. Phone: Amherst 7-3392. TWX CT 7056.
Licensee WDEF Broadcasting Co. (original

Licensee WDEF Broadcasting Co. (original owner)
Ownership: Carter M Parham, 21 44%; Edward Findlay Jr., 13 30%, Phvllis W. Findlay, 4.03%; Z. Cartter Patten, 5.57%; John P. Gaither, 4 37%, and others.
Network CBS-TV (primaly)
Rep. Branham.
Color facilities network
Highest hour rate. \$450.
Executives. Carter M. Parham, pres, Otis H. Segler gen mgr & sales mgr Morris W. Quave, prog dil & film buyer; Steve Conrad, news dir, Bob Briscoe, chief engr, Buiford Young, chief transmitter engr
Washington atty Pierson, Ball & Dowd.
Radio affiliate. WDEF.
WRGP-TV (May 6, 1956) ch. 3; power—100 kw visual. 50kw aural, antenna height—1,076 feet above average teirain. 301 feet above ground
Address 1214 McCallie Ave zone 4 Phone:

Address 1214 McCallie Ave zone 4 Phone:
Oxford & 1505 TWX CT 7004X
Licensee Mountain City Television Inc.
Ownership See Friendly Group in "Group
Ownership"
Network NBC-TV (primary)
Rep H-R Television
Highest hour rate: \$450
Color facilities: network
Executives. Jack Berkman pres, Harry D
Burke, vp & gen mgr, George P Moore, coml
mgr, H-len Patterson, prog dir; Art Bechtel,
film dir, Reg Stegmeier prom mgr; Mort
Loyd, news dir; B, B Barnes chief engr.
Washington atty. Fisher, Wayland, Duvall &
Southmayd
WTVC (Feb. 11, 1958) ch. 9: power—316 kw

WTVC (Feb. 11, 1958) ch. 9; power—316 kw visual, 158 kw aural, antenna height—1,040 feet above average terrain, 278 feet above ground. Address P O. Box 1150. Phone: Amherst 6-4151. TWX CT-7117.

BRISTOL — JOHNSON CITY— KINGSPORT

Sales Hub for a \$ Billion-Plus Market Dominated by

WCYB-TV

The Tri-Cities sales complex is Tennessee's most active market area. Retail sales per household range from \$6,025 to \$9,434-\$2,400-\$5,800 above state average-swelled by dollars pouring into this sales center for a \$1.2 billion* income market.

Antenna 2,219 ft. above average surrounding terrain on 4,360 ft. mountain, low band channel (5) and an integrated antenna create a 37-county to viewing area sold only by WCYB-TV. Within this market, WCYB-TV delivers twice as many average quarter-hour "homes reached" . . reaches 132,000 tv families, 59% more net weekly circulation than the only other competitive station (ARB, 3/60).

Get all the facts on this rich southern market served "on a platter" call HEADLEY-REED or . . .

WCYB-TV

Channel 5 Bristol, Va.-Tenn. NBC

'SRDS Consumer Market Data, July '60

Licensee Martin Theatres of Georgia, Inc.
(original owner)
Ownership See Martin Theatres of Georgia
Stations in "Group Ownership"
Network ABC-TV (primary)
Rep Young
Highest hour rate \$450
Executives E. D. Martin, pres; Reeve Owen,
gen mgr & film buyer, Joe Windsor, coml mgr;
Jack Sausman, prog dir, Leon Webb, engineering & prod dir
Washington atty Marcus Cohn

CLARKSVILLE, Montgomery County (ch. 53) CLEVELAND, Bradley County (ch. 38+) COLUMBIA, Maury County (ch. 39-) COOKEVILLE, Putnam County (ch. 24, *69) CROSSVILLE, Cumberland County (ch. *77) COVINGTON, Tipton County (ch. 19-)

INTERESTED IN BUYING OR SELLING ONE OF THE 14 FM 109 AM

STATIONS* OPERATING IN TENNESSEE CONTACT THE NEAREST OFFICE OF-HAMILTON - LANDIS

& Associates, Inc.-Nationwide Brokers THE NEAREST OFFICE TO TENNESSEE IS-

1737 De Sales St., N.W., Washington, D. C. EX 3-3456

As of August 1, 1960

DYERSBURG, Dyer County (ch. 46+)

ELIZABETHTON, Carter County (ch. 22+)

FAYETTEVILLE, Lincoln County (ch. 27+)

GALLATIN, Sumner County (ch. 48+)

HARRIMAN, Roane County (ch. 67)

HUMBOLDT, Gibson County (ch. 25)

JACKSON, Madison County (ch. 7+, 16+)

WDXI-TV (March 6, 1955) ch 7, power—83 2 kw visual, 41 7 kw aural, antenna height—630 feet above average terrain, 560 feet above ground

Address Williams Bldg. Phone 7-9611, TWX JA 16.
Licensee. Dixie Broadcasting Co. (original

Ownership See Aaron B Robinson Stations
"Group Ownership"
Network CBS-TV (primary), ABC-TV (sec-

Network CBS-TV (primary), and ondary).

Rep Venard, Rintoul & McConnell Highest hour rate \$250.

Executives. Aaron B. Robinson, pres, John E. North, vp & gen mgr, Jack Mayer, coml mgr, James W Hoppers, prog dir & film buyer, Bob Martin, prod mgr, Gene Williams, news dir; James S Thomas, chief engr.

Washington atty Prince, Taylor & Crampton. Radio affiliate. WDXI.

JOHNSON CITY, Washington County (ch. 11-,

WJHL-TV (Oct. 26, 1953) ch. 11, power—316 kw visual, 156 kw aural, antenna height—1,494 5 feet above average terrain, 336 feet above ground
Address. P. O Box 1080. Phone Walnut 6-2151. TWX 8672.
Licensee WJHL Inc (original owner).
Ownership W. H Lancaster and wife, 48 8%, W H Lancaster Jr, 34 5%, T. F. Dooley, 0.7%; Mr. Dooley and wife own minority interest in Capital Cities Tv Coip. (See that listing in "Group Ownership.")
Network: CBS-TV (primary), ABC-TV (secondary)
Rep John E. Pearson Television.
Highest hour rate \$375
Executives W. H. Lancaster Jr, pres & gen mgr, J Will Hall, coml mgr, Al Gregory, prog dir & filmbuyer, Madge Rudolph, prom mgr, Richard Ellis, news dir, William C. Hunter, chief engr
Washington atty. McKenna & Wilkinson.
KINGSPORT, Sullivan County (ch. 28)

KINGSPORT, Sullivan County (ch. 28) WJHL-TV (see Johnson City, Tenn.).

KNOXVILLE, Knox County (ch. 6, 10+, *20+,

WATE-TV (Oct. 1, 1953) ch. 6, power—100 kw visual, 50 kw aural; antenna height—990 feet above average terrain, 649 feet above

ground.
Address: 612 Gay St. S W., Zone 2. Phone:
4-4651. TWX KX-95.
Licensee: WATE inc. (original owner).
Ownership Paul Mounteastle, 37,43%; W. 44.
Henry Linebaugh, 5.04%; Cowan Rodgers Jr.,

4 91%, Frank A. Tucker, 4.28%; Clarence Beaman, Jr, 14.2%, and others. Messrs. Mountcastle, Linebaugh and John A. Ayres hold half of stock in voting trust; Messrs. Rodgers, Tucker and Herbert J. Madden vote other half. Mr Mountcastle is board chairman of Life & Casualty Insurance Co. owner of WLAC Nashville and 50% owner of WLAC-TV.

Network NBC-TV (primary).

Rep: Avery-Knodel.

Color facilities network.

Highest hour rate \$700.

Executives W H. Linebaugh, vp & gen mgr, J. McCloud, sales dir, John H. Reese, progdir, Harold L. Ernest Jr, prom mgr, Fred M. Andrews, engineering dir.

Washington atty. Fisher, Wayland, Duvall & Southmayd

Radio affiliate: WATE.

WBIR-TV (Aug 13, 1956) ch 10; power—316 kw visual, 158 kw aural, antenna height—990 feet above average terrain, 704 feet above ground.

feet above average terrain, 704 feet above ground.

Address 1513 Hutchison Ave, Zone 17. Phone 5-8101, TWX KX 88.

Licensee. Taft Broadcasting Co. (acquired station Dec 4, 1959)

Ownership See Taft Broadcasting Stations in "Group Ownership")

Network CBS-TV (pilmary).

Rep. Katz.

Color facilities network.

Highest hour rate \$600

Executives Hulbert Taft Jr, pres; John P. Hart, gen mgr & natl sales, Neal W. Branch, prog dir & film buyer, Robert Wilson, prom dir, Robert Wesley, news dir, J. Rex Horton, chief engr.

Washington atty: Koteen & Burt Radio affiliate WBIR-AM-FM.

WTVK (Oct 1, 1953) ch 26, power—316kw visual, antenna height—480 feet above average teriain, 332 feet above ground Address P. O. Box 1388. Phone Mutual 7-2312

Licensee South Central Broadcasting Corp. (acquired station July 1954)
Ownership John A Engelbrecht & wife, 401%, George F Stoltz & wife, 401%, Leighman D Groves, father of Mrs. Engelbrecht and uncle of Mrs Stoltz, 198% Licensee also owns WIKY-AM-FM Evansville, Ind.
Network: ABC-TV.
Color facilities: network.
Highest hour rate \$360
Executives John A Engelbrecht, pres, gen mgr & film buyer, William E Eckstein, coml mgr & prog dir, Florence E Woodford, prom mgr Hugh Branson, news dir, Carl E. Lawson, chief engr chief engr Washington atty Loucks & Jansky

Among Major Southern TV Markets . .

BRISTOL JOHNSON CITY **KINGSPORT**

is served "on a platter"

A Tri-City Sales Complex . . . Hub of a 37-county tv market encompassing:

- Population—1,257,100
- Income—\$1,209,699,000
- Sales—\$850,594,000

SRDS Consumer Market Data, July '60

WCYB-TV Offers

Twice as many average quarter-hour "homes reached" . . . 59% more net weekly circulation (ARB, 3/60) than the other competing station. See our Ad under Bristol, Va.-Tenn., and compare

NBC

WCYB-TV

Channel 5 Bristol, Va.-Tenn.

Represented by: Headley-Reed

TENNESSEE CONTINUED

LAWRENCEBURG, Lawrence County (ch. 50+)

LEBANON, Wilson County (ch. 58)

LEXINGTON, Henderson County (ch. *11)

McMINNVILLE, Warren County (ch. 46)

MARYVILLE, Blount County (ch. 51)

MEMPHIS, Shelby County (ch. 3, 5+, *10+, 13+,

wamt (not on all, glanted Feb 13, 1958, target date unknown). ch 18, power—562kw visual; antenna height—370 fcet above average terrain, 397 teet above ground.
Address Box 2853.
Permittee Malco Theatres Inc Ownership See Malco Theatres Stations in "Group Ownership."
Washington atty. Haley, Wollenberg & Bader

WASHINGTON Acty. Hately, Workinson Bader

WHBQ-TV (Scpt. 27, 1953) ch. 13; power—
316 kw visual, 158 kw aural; antenna height—
1,010 feet above average terrain, 1,073 feet
above ground
Address 1381 Madison Phone Broadway
2-3441 TWX ME 146
Licensee RKO General Inc. (acquired station
July 8, 1954)
Ownership See RKO General Stations in
"Group Ownership."
Network ABC-TV (primary)
Rep H-R Television
Highest hour rate. \$900
Evecutives Thomas F O'Neil, pres, D. A
Noel, gen mgr, Gordon Lawhead, natl sales
mgr & prom mgr; Gene Roper, prog dir & film
buyer; Alex Bonner, local sales mgr; Welton
M Roy, chief engr
Washington atty: Pierson, Ball & Dowd.
Radio affiliate. WHBQ

*WKNO-TV (June 25, 1956) ch *10, power—

*WKNO-TV (June 25, 1956) ch *10, power—27 6kw visual, 13 8kw aural, antenna height—650 feet above average terrain, 637 feet above

Address: 268 Jefferson St., zone 3. Phone: Jackson 6-6826.
Licensee. Memphis Community Television Foundation (original owner).
Video tape Ampex.
Executives. Ernest C. Ball, mgr; Howard D. Holst, program dir; Bob Nollner, chief engr.

wmct (Dec 11, 1948) ch 5, power—100 kw visual; antenna height—1,010 feet above average terrain, 1,088 feet above ground.
Address. Goodwyn Institute Bldg. Phone.
Jackson 6-7464
Licensee WMC Bestg Co.
Ownership. See "Newspaper Ownership" and Scripps-Howard Radio Group in "Group Ownership."

Scripps-Howard Radio Group in "Group Ownship."

Network NBC-TV.
Rep Blair-Tv
Color facilities: network
Washington atty: Dempsey & Koplovitz
Radio affiliate WMC, WMCF (FM).
Highest hour late \$900
Executives Henry W. Slavick, gen mgr.

Executives Henry W. Slavick, gen mgr.

WREC-TV (Jan 1, 1956) ch 3, power—100 kw visual, 60 3 kw aural, antenna height—1,000 feet above average terrain, 1,077 feet above ground.
Address: Hotel Peabody Bldg., Zone 3 Phone: Jackson 5-1313. TWX Memphis 269.
Licensee WREC Broadcasting Service, Inc. (original owner).
Ownership Hoyt B Wooten, 100%.
Network CBS-TV (primary)
Rep: Katz
Color facilities' network.
Highest hour rate \$1,000.
Executives Hoyt B. Wooten, pres & gen mgr; Charles Brakefield, coml mgr, Jack Michael, prog dir, film buyer & prom mgr; Russ Hodge, news dir; Wilson Raney, chief engr
Washington atty Spearman & Robeison.
Radio affiliate WREC.

MORRISTOWN, Hamblen County (ch. 54+)

MURFREESBORO, Rutherford County (ch. 18-)

NASHVILLE, Davidson County (ch. *2-, 4+, 5, 8+, 30+, 36+)

WLAC-TV (Aug. 6, 1954) ch. 5; power—100 kw visual, 50kw aural, antenna height—1,367 feet above average terrain, 1,179 feet above ground.

Address 159 Fourth Ave North, zone 3 Phone: Chapel 2-4331 TWX NV-68 Licensee: WLAC-TV Inc. (original owner) Ownership: Life & Casualty Insurance Co of

Tennessee, 50%; T. B. Baker Jr., 25%; A. G. Beaman, 25%, Paul Mountcastle, board chairman of Life & Casualty, owns 37 43% of WATE-AM-TV Knoxville, Tenn. Life & Casualty Insurance Co. is controlled by Clint Murchison, Texas oilman and financier, and John D. Murchison.

Network: CBS-TV (primary).
Rep. Katz Agency.
Highest hour rate. \$900.
Color facilities. network
Executives: T. B. Baker
mgr. Robert M. Reuschle, gen sales mgr, Roy A Smith, operations mgr & film buyer, Ruth C. Talley, asst to mgr; Thomas C Mayhew, news dir, Raiph Hucaby, chief engr.
Washington atty. Smith, Hennessey & McDonald.

Radio affiliate WLAC.

WSIX-TV (Nov. 29, 1953) ch. 8, power—316 kw visual, 158kw aural; antenna height—1,360 feet above average terrain, 940 feet above ground

kw visual, 158kw aural; antenna height—1,360 feet above average terrain, 940 feet above ground.

Addiess: Nashville Tiust Bldg., zone 3. Phone Alpine 5-5431. TWX NV 178
Licensee WSIX Inc. (original owner).
Ownership. Louis R. Draughon, 59.3%, Louis R. Draughon as trustee for niece Jacquelyn Draughon, 14.8%; George Hearn Jr, 18.5%; John D Sprouse, 7.4%
Network: ABC-TV (primary)
Rep' Peters, Griffin, Woodward
Highest hour rate \$760.
Video tape. Ampex.
Executives Louis R Diaughon, E S Tanner, gen mgr; James McMurry, tv sales mgr, R. L Chaudoin, tv operations dir, Bill Jones, prom mgr, Hudley Crockett, news dir, Charles R Duke, chief engr
Washington atty Miller & Schroeder Radio affiliate WSIX.

WSM-TV (Sept 30, 1950) ch 4; power—97.7

Radio affiliate WSIX.

WSM-TV (Sept 30, 1950) ch 4; power—977 kw visual, 50 kw aural; antenna height—1,410 feet above average terrain, 1,369 feet above ground.

Address: 301 7th Ave N, Zone 3 Phone: Cypress 2-6624. TWX NV 77.

Licensee WSM Inc (original owner)
Ownership WSM Inc is subsidiary of National Life & Accident Insurance Co.
Network NBC-TV (primary).

Rep Petry.
Color facilities. network, local film, local slides

Color facilities, network, local nim, local sides
Highest hour rate \$950
Video tape Ampex.
Executives Edwin W. Craig, chmn of board, John H DeWitt Jr, pres, George Reynolds, vp & tech dir; Irving Waugh, vp & gen mgr. Hi Bramham, coml mgr; Brad Clandall, operations mgr & film buyer, Charlie Cash, prom dir, Jim Drake, news dir, Aaron Shelton, chief engr
Washington atty Kiikland, Ellis, Hodson, Chaffetz & Masters
Radio affiliate. WSM.

OAK RIDGE, Anderson County (ch. 32+)

PARIS, Henry County (ch. 51+)

PULASKI, Giles County (ch. 44-)

SHELBYVILLE, Bedford County (ch. 56)

SNEEDVILLE, Hancock County (ch. *2+)

SPRINGFIELD, Robertson County (ch. 42)

TULLAHOMA, Coffee County (ch. 68-)

UNION CITY, Obion County (ch. 55)

TEXAS

Non-commercial educational.

ABILENE, Taylor County (ch. 9+, 33-)

KRBC-TV (Aug. 24, 1953) ch 9; powel—145 kw visual, 725 kw aural, antenna height—772 feet above average teriain, 437 feet above ground

feet above average teriain, 437 feet above ground
Address P. O Box 178. Phone: Owen 2-4242.
TWX AE 10
Licensee: Abilene Radio & Television Co. (acquired station Aug 1953).
Ownership: Dale Ackers, Lewis J. Ackers and wife. Jack Andrews, and Christine Ackers Cagle, each 25%. Mrs Cagle is wife of Gene Cagle, president of Texas State Network. For Texas State Network holdings see that listing in "Group Ownership."
Network: NBC-TV (primary).
Rep: Headley-Reed.
Color facilities. network.
Highest hour rate: \$247.50.
Executives: Dale Ackers, pres & gen mgr; George C. Breeding Jr, station mgr, film buyer & prom mgr; George Dixon, coml mgr; Normand Mann, prog dir; Chuck Fade, news dir; Troy Mallon, chief engr.
Washington atty: Miller & Schroeder Radio affiliate KRBC.

KRBC-Ty Translators: K74BB, Brownwood

KRBC-TV Translators: K74BB, Brownwood Tv Cable Service Inc., Box 26.

ALICE, Jim Wells County (ch. 34+) ALPINE, Brewster County (ch. 12-)



AMARILLO, Potter County (ch. *2-, 4, 7, 10)

KFDA-TV (April 4, 1953) ch 10, power—316 kw visual, 158 kw aural, antenna height—800 feet above average terrain, 725 feet above address Particles

Address Box 1400. Phone. Evergreen 3-2226. TWX AM 39
Licensee. Amarillo Broadcasting Co (original owner)

Litensee. Amarino Broadcasting Co (original owner)
Ownership: See Texas State Network Stations in "Group Ownership."
Video tape: Ampex,
Network CBS-TV (primary).
Rep Blair Television Assoc.
Highest hour rate: \$340.
Video tape Ampex
Executives Gene L. Cagle, pres, B W.
Spiller gen mgr & film buyer, John Tyler,
coml mgr, Charles Broomhead, prom mgr,
coml mgr, Charles Broomhead, prom mgr,
Ralph Wayne, news dir, Bill Smith chief engr.
Washington atty: Eugene L. Burke

KFDA-TV Translators: K72AX Tucumcari, N.M., Uhf Tv Assn, John Kelt, PO. Box 605, Tucumcari; K76AN Turkey-Quilaque, Tex., Valley Translator System, c/o Odell E. Sethiff, Turkey, K76AU Wheeler County, Tex, Wheeler County Translator System, c/o Glynn Bell, 1814 N Main, Shamrock, Tex. K80AU Memphis, Tex, Cap Rock Translator System, Box 63. K80AS, Texhoma Tv Translator Inc, c/o George A Derryberry, Box EE K82AK, Miami, Tex, Miami Translator System Inc, Box 1

KGNC-TV (March 18, 1953) ch 4; power—100 kw visual, 50 kw aural; antenna height—780 fect above average teirain, 833 fect above ground

Addless P O Box No 751 Phone Ever-green 3-3321 TVX AM 4 Licensee Globe-News Pub. Co (original

Owner)
Ownership Rov N Whittenburg and family, over 90% Licensee publishes Amarillo Globe News, owns Lubbock Avalanche and Journal and KFYO Lubbock Also see "Newspaper Owneiship"
Network NBC-TV (primar)
Rep Katz
Color facilities network
Highest hour rate \$370.
Video tape Amper
Executives B D Walker pres Bob Watson gen mgi prog dir & film buver, William Clarke, sta mgi John Bandzik, prom mgr Bob Izzard news dir, W H Toriey, chief engr Washington atty Dow, Lohnes & Albertson. Radio affiliate: KGNC-AM-FM.

Radio affiliate: KGNC-AM-F.M.

KGNC-TV Translators: K70AO Boise City, Okla, City of Boise City; K80AB Tucumcari, N M., Uhf Tv Assn, c/o John J Kelt, P O Box 605, Tucumcari, K70BH Turkey-Quitaque, Tex., Valley Translator System, c/o Golpin E. Setliff Turkey; K70BL Wheeler County, Tex, Wheeler County Translator System, c/o Glynn Bell, 1814 N Main, Shamrock, Tex. K71AW Memphis. Tex., Cap Rock Tianslator System Inc, Box 63 K72BB, Texhoma Tv Translator Inc, c/o George A Delivberry Box EE Texhoma, Tex K72BD, Miami, Tex, Miami Translator System Inc, Box 12 1957) ch 7: nower—316kw

lator System Inc, Box 1

KVII (Dec. 21, 1957) ch 7; power—316kw visual, 158kw aural, antenna height—810 feet above average terrain, 834 feet above ground. Addiess P O Box 925 Phone: Fleetwood 6-5241 TWX AM 114

Licensee Southwest States Inc (acquired station July 16 1958)

**Ownership See Trigg-Vaughn Stations in "Group Ownership"

Network** ABC-TV (primary).

Rep Bolling. Highest hour rate** \$225.

Executives Cecil Trigg, pres, Jack Vaughn, chimn of bd Charlie Keys, gen mgr** Bill Bailey, asst mgr, Gene Lewis, sls mgr;* Bill Harkins, prom mgr, Dick White, news dii, C L Sweet, chief engr

KVII Translator: K764S Tucumears N. M.

KVII Translator: K76AS Tucumcari, N M, Uhf Tv Assn, c/o John Kelt, P O Box 605 Tucumcari K77AQ Memphis, Tex. Cap Rock Translator Inc. Box 63, Memphis, Tex K78AP Miami Tex, Miami Translator System, Box 1 K76AW Texhoma Tv Tianslator Inc. c/o George A Derryberry, Box EE, Texhoma, Tex. K80AT Wheeler County Translator System, c/o Glvnn Bell, 1814 N. Main, Shamrock, Tex.

ATHENS, Henderson County (ch. 25+)

AUSTIN, Travis County (ch. 7+, 18-, 24, *70-

AUSTIN, Travis County (ch. 7+, 18-, 24, *70-)

RTBC (Nov. 27, 1952) ch 7; power—295 kw visual, antenna height—1,280 feet above average terrain, 1 137 feet above ground Address P O Box 1155 Phone: Greenwood 2-2424. TWX AZ 74.

**Licensee The L B J Co (original owner). Ownership See LBJ Stations in "Group Ownership." Network: CBS-TV (primarv), ABC-TV (secondary) NBC-TV (secondary) NBC-TV (secondary). Rep Raymer.

Color facilities network Highest hour rate \$525 Video tape: RCA Executives: Mrs Claudia T. Johnson, chmn of board; J C. Kellam, pres & gen mgr; Warren Woodward, vp; O P Bobbitt, gen sales mgr, Richard (Cactus) Pryor, prog dir, Charles Brown, administrative asst & film buyer, Paul Bolton, news dir, Ben Hearn chief eng! Washington atty Cohn & Marks Radio affiliate KTBC

KTBC-TV Translator: K77AF San Saba, Tex., Norman Phillips, P. O. Box 682, San Saba

BALLINGER, Runnels County (ch. 25)

BAY CITY, Matagorda County (ch. 33)

BEAUMONT, Jefferson County-PORT ARTHUR Jefferson County (ch. 4-, 6-, 12-, 31+, *37)

KBMT (Beaumont) (suspended operation but has not turned in construction permit) ch 12, power—224kw visual, antenna height—460 feet above average terrain, 484 feet above ground Addiess. P. O Box 1192
Permittee. Television Broadcasters Inc Ownership N D. Williams and R. C. Reed, each 50%

KFDM-TV (April 23, 1955) ch 6, power—100 kw visual, 50 kw aural, antenna height—600 feet above average terrain, 600 feet above

ground
Address P. O Box 2950. Phone Terminal
8-4731. TWX BO 8007
Litensee Beaumont Broadcasting Corp.
(original owner).
Ownership C B. Locke, 24 35%; D A Cannan, 20 64%, D A Cannan Jr, 5 23% and others Messrs Cannan are n vority owners of KFDX-TV Wichita Falls, Tex.
Network CBS-TV (primary), ABC-TV (secondary)

Network CBS-TV (primary), ABC-TV (secondary)
Rep Peters, Griffin, Woodward.
Color facilities network
Highest hour rate \$100
Video tape Ampex
Executives: D A Cannan Sr, pres; C. B
Locke, exec vp & gen mgr; Mott M Johnson, coml mgr; Bob McManus, prod dir; Jack Dahmer, film buyer & prom mgr, Dave Russell, news dir; H. W Barillett, chief engr.
Washington atty George S. Smith
Radio affiliate KFDM

Radio affiliate KFDM

RAG-TV (Port Arthur) (Oct 22 1957) ch
4, power—100kw visual, 50 kw aural; antenna
height—990 feet above average terrain, 1025
feet above ground
Address: P O. Box 1059 Phone Yukon
5-5557 TWX PTA 8029
Litensee Texas Goldcoast Television Inc.
(original owner)
Ownership Jointly owned by Port Arthur
College and the Jeffeison Amusement Co (theatres) Port Arthur College is licensee of
KPAC Port Arthur
Network: ABC-TV (secondary), NBC-TV
(pilmary)
Rep: Hoadley-Reed
Highest hour rate \$350
Color facilities: network
mgr, Mack Newberry, coml mgr, John Stegall,
operations mgi, Bob Smith, news dir, Don
Daniels, Chief engr
Washington atty Fisher, Wayland, Duvall &
Southmayd
Radio affiliate. KPAC.

Southmayd Radio affiliate. KPAC.

BEEVILLE, Bee Count. (ch. 38-)

INTERESTED IN BUYING OR SELLING ONE OF THE 44 FM 251 AM 48 TV

STATIONS OPERATING IN

TEXAS

CONTACT THE NEAREST OFFICE OF-HAMILTON - LANDIS

& Associates, Inc.—Nationwide Brokers

THE NEAREST OFFICE TO TEXAS IS-

1511 Bryan Street., Dallas — Riverside 8-1175 'As of August 1, 1960

BIG SPRING, Howard County (ch. 4-, 34+)

KEDY-TV (Jan 15, 1956) ch. 4; power—12.9 kw visual, 6.88 kw aural; antenna height—380 feet above average terrain, 497 feet above

ground.
Address P O. Box 1475, Lubbock, Tex Phone Sherwood 4-2345 (Lubbock). TWX LU-8111 (Lubbock)
Licensee Texas Telecasting Inc (acquired station Feb. 1, 1957)
Ownership See Texas Telecasting Stations in "Group Ownership"
Network. CBS-TV (primary).
Rep. Branham
Highest hour rate \$150.
Executive: Jack Wallace, station mgr
Washington atty. Eliott Lovett.

BONHAM, Fannin County (ch. 43)

BORGER, Hutchinson County (ch. 33)

BRADY, McCulloch County (ch. 15-)

BRECKENRIDGE, Stephens County (ch. 14+)

BRENHAM, Washington County (ch. 52-)

BROWNFIELD, Terry County (ch. 15)

BROWNSVILLE, Cameron County (ch. 26, 44)

BROWNSVILLE-HARLINGEN, Cameron County-WESLACO, Hildalgo County 1 (ch. 4+, 5-)

¹These assignments may be utilized in any community lying within the area of the triangle formed by BROWNS-VILLE, HARLINGEN, and WESLACO.

BROWNWOOD, Brown County (ch. 19)

BRYAN, Brazos County (ch. 54-)

BRYAN-COLLEGE STATION, Brazos County (also see COLLEGE STATION) (ch. 3+)

KBTX-TV (May 22, 1957) ch. 3; power—60 3 kw visual, 30 2kw aural; antenna height—410 feet above average terrain, 492 feet above ground Address P O Box 3237 Phone. Victor 6-7777 TWX WC 8160
Licensee: Brazos Broadcasting Co. (original owner)

owner)
Ownership KWTX Broadcasting Co.
(KWTX-AM-TV) Waco, Tex), 50%, Frank
Seale W C Mitchell, M N Bostick and Brazos
Varisco, each 10% John M Lawience III and
Hairy L. Gillam each 5%. For KWTX holdings see KWTX Stations in "Group Ownership"
Rep Raymer.
Highest hour rate Station is satellite of
KWTX-AM-TV Waco
Executives M N (Buddy) Bostick, pres,
gen mgr & Illm buver. Harvy L. Gillam, you &
gen mgr & Illm buver. Harvy L. Gillam, you &
gen mgr & Illm buver. Harvy L. Gillam, you &

KWTX-AM-TV Waro
Executives M N (Buddy) Bostick, pres,
gen mgr & film buver, Harry L Gillam, vp &
sta mgr, Pete McNee, coml mgi, Rod Whisenant, prog dir, Earl Greathouse, prom mgr,
Troy Demgan, news dir, W B Cox, chief engi

CHILDRESS, Childress County (ch. 40)

CLEBURNE, Johnson County (ch. 57)

COLEMAN, Coleman County (ch. 21-)

COLLEGE STATION, (aso see BRYAN-COLLEGE STATION) (ch. *48—)

CONROE, Montgomery County (ch. 20+)

CORPUS CHRISTI, Nueces County (ch. 3-, 6+, 10-, *16+, 22, 43)

KRIS-TV (May 22, 1956) ch. 6, power—100 kw visual, 50kw aural, antenna height—650 feet above average terrain, 683 feet above

Address P O Box 840 Phone. Tulip 3-6511.
TWX CC-045
Licensee Gulf Coast Broadcasting Co (original owner)

Ownership T Frank Smith and family,

Ownership 1 Flam 2000 100% Network ABC-TV (secondary), NBC-TV (primary), Rep Peters, Griffin Woodward Highest hour rate \$300 Color facilities network, local film, local slides

Executives T. Frank Smith, pres & gen mgr; William M. Eikner, coml mgr, Harry Abbott, film buyer & program dir, Lynn Pentony, news dir, Joseph W. Collier, chief engr.
Washington atty Segal & Marmet.

KVDO-TV (suspended operation but has not turned in construction permit) ch 22; power—16 6kw visual, antenna height—310 feet above average terrain, 323 feet above ground.
Address. 409 S Staples St.
Permittee South Texas Telecasting Co.
Washington atty Cohn & Marks

KZTV (Sept. 30, 1956) ch. 10; power—316 kw visual, 180 kw aural; antenna height—700 feet above average terrain, 724 feet above ground

Address Show Room Bldg. Phone: Tulip 4-1616 TWX CC 137 Licensee. K-SIX Television Inc. (original

owner).

Ownership Corpus Christi Broadcasting Co.
(KSIX), 54 266%, Guv I. Wairen, 13 333%;
Vann M Kennedy, 8.066%, and others KSIX
is owned by Mr Kennedy, 50%, Cecil E. Burnev 25%; and others.

Network CBS-TV (primary), ABC-TV (secondary)

Network: CBS-TV (primary), ABC-TV (secondary),
Rep Branham.
Color facilities network.
Highest hour rate \$400.
Executives Vann M. Kennedy, pres, gen mgr & film buyer, C. R. (Dick) Watts, natl sales mgr, Harry Mooradian, coml mgr; Eugene M. Looper, prog dir; Mary L Kennedy, prom mgr, Juliet K Wright, news dir; Dale Taylor, chief engr.
Washington atty: McKenna & Wilkinson

Washington atty: McKenna & Wilkinson. Radio affiliate: KSIX

CORSICANA, Navaro County (ch. 47+)

CROCKETT, Houston County (ch. 56)

CRYSTAL CITY, Zavala County (ch. 44+)

CUERO, De Witt County (ch. 25--)

DALHART, Dallam County (ch. 16)

1960 BROADCASTING YEARBOOK . PAGE A-91

TEXAS CONTINUED

DALLAS, Dallas County (ch. 4+, 8, *13+, 23, 29,

*KERA-TV (Sept 1, 1960) ch. 13, power— 107 kw visual, 53.7 kw aural, antenna height— 330 feet above average terrain, 380 feet above

ground
Addiess 3000 Hines Blvd, Zone 4. Phone
Riverside 8-8845
Licensce. Area Educational Television Foundation Inc (original owner)
Color facilities network, local film, local live, local slides
Video tane

Video tape. Ampex.
Executives E O Cartwright, pres, Martin
Campbell, exec dir, Jerry E Pate, tech super-

Washington atty Krieger and Jorgensen

KRLD-TV (Dec 3, 1949) ch. 4; power—100 kw visual, 50 kw aural, antenna height—1,680 feet above average terrain, 1,521 feet above ground

Address Herald Square, zone 2 l'hone Rvierside 2-6811, TWX DL 71-

Licensee Times Herald Printing Co. (original owner)
Ownership Owned by Times-Herald Printing Co. (Dallas Times Herald). Times-Herald Printing Co stockholders John W. Runyon, 14.091%, Mrs Lulu F. Gooch, 19.267%, Mis Ruth De-Varney, 10 895%, Clyde A. Taber, 8 194%, and others. Also see "Newspaper Ownership"
Network CBS-TV (primary)
Color facilities. network, local film, local slides

slides

Highest hour rate \$1,300
Video tape Ampex (2)
Executives. Clyde W. Rembert, pres, Roy
M Flynn, vp & gen mg1, Eugene S Cuny,
coml mgr, Fritz Kuler, prog dir, Nick Mueller,
film buyer, James Wm. Axtell, prom mgr,
Eddie Barker, news dir, B B Honeycutt, chief

Washington atty. Eliot C Lovett.
Radio afhliate KRLD-AM-FM.

WBAP-TV (see Fort Worth, Tex)

WFAA-TV (see Folt Worth, 1ex)
WFAA-TV (Sept 17, 1949) ch. 8; power—
300 kw visual, 150 kw aural, antenna height—
1,680 feet above average terrain, 1,521 feet above ground
Addiess 300 Harry Ilines Blvd, zone 4
Phone Riverside 1-3315 TWX DL 41
Licensec A. H Belo Corp. (acquired station Feb. 1950).

A Reside. IF YOU TEXT IN COUNTLY BRODDER MINE The estimated the transfer to WETVILLE TO STAY LONG CONTROL OF CELLINAL ENVIRONMENT Di nayayanatan - toki nokilloalla तिरास्त्रात्त्र स्थापित स्था



New Census Shows 12th Market on the March!

FORT WORTH - 3900 BARNETT · DALLAS - 1900 NORTH AKARD Services of the Fort Worth Star-Telegram - Amon Carter, founder

NATIONAL REPRESENTATIVES PETERS GRIFFIN WOODWARD INC

Ownership Same ownership as Dallas News Also see "Newspaper Ownership."
Network 4BC-TV (primary)
Rep: Petry.
Color facilities network, local film, local slides
Highest hour rate \$1,300.
Video tape: Ampex (2).
Executives James M Moroney, Sr vice chairman of board, Mike Shapiro, gen mgr; Dick Drummy, gen sales mgr; Bill Hobbs local sales mgr, Tommy Thomas, prog dir & film buyer, Jack Drabant, prod mgr, Casev Cohlmia, prom mgr, Austin Schneider, news dir; Jim W Cooper engi dir, George E Krutilek, tech supervisor
Washington atty. Loucks, Zias & Jansky.
Radio affiliate WFAA.

DEL RIO, Val Verde County (ch. 16-, 52+)

DENISON, Grayson County (ch. 2)

KXII (TV) (see Aidmore, Okla).

DENTON, Denton County (ch. *2, 17)

EAGLE PASS, Maverick County (ch. 22-, 64)

EDINBURG, Hidalgo County (ch. 60)

EL CAMPO, Wharton County (ch. 27)

EL PASO, El Paso County (ch. 4, *7, 9, 13, 26+, 38, 50, 62)

KELP-TV (Sept 1 1956) ch 13, power—26 6 kw visual, 16 9 kw auial (CP for 209 kw visual), antenna height—130 feet above average terrain, 352 feet above ground Address 4530 Delta St Phone Keystone 3-5911, TWX EP 43 Licensee KELP Television Corp. (May 4, 1957)

Ownership See Harris-Alexander Stations in "Group Ownership"
Network ABC-TV (secondary).
Rep Young Television Corp
Highest hour rate \$300
Executives: Joseph Harris & Norman Alexander co-owners Gene Roth, gen migi, comingr & film buyer, Jerry Baker, program dir, Mike Gaglio, chief engi.
Washington atty Wheeler & Wheeler Radio affiliate KELI

KROD-TV (Dec 14, 1952) ch 4, power 61 7kw visual 31kw aural, antenna height—1 150 feet above average teriain, 285 feet above ground Address 2201 Wroming Phone Keystone 2-6551 TWX EP 44
Licensee Southwest States Inc. (acquired station May 1960)
Ownership See Trigg-Vaughn Stations in "Group Ownership"

station May 1960)
Ownership See Trigg-Vaughn Stations in "Group Ownership"
Network CBS-TV.
Rep. Bolling
Highest hour late \$495.
Color facilities network.
Executives Jack C Vaughn, chmn of bd;
Cecil L Trigg, pies & gen mgr George L.
Collie, nati sales mgr; Larry Daniels, local sales mgr, Bernie Bracher, prog dir Frank
Jordan, film buyer Mary Davis, prom mgr,
John Liles, news dir, Ed Talbott, chief engr
Washington atty: Haley, Wollenberg &
Bader

Bader Radio affiliate. KROD.

Radio affiliate. KROD.

RTSM-TV (Jan 4, 1953) ch. 9; power—86.5 kw visual, 44 kw aural, antenna height—300 feet above average terrain, 367 feet above ground

Address 501 N Oregon Phone. Keystone 2-5423 TWX EP 193

Licensee Tri State Broadcasting Co (original owner).

Ownership Kail O Wyler, 65%; Kail O Wyler Jr., 20%; F. L Koons, 10%; and W. C. Bailey 5%

Network NBC-TV (primary).

Rep Hollingbery Color facilities network

Highest hour rate \$150

Executives Kail O Wyler, pres, Karl O Wyler, Jr., evec vp & gen mgr., Jack Rie studio operations mgr & film buyer, Jack Salem news dir K J Walton, chief engr

Washington atty Loucks, Zias & Jansky Radio affiliate KTSM

KTSM-TV Translator: K81AI Alpine and

KTSM-TV Translator: K81AI Alpine and arfa Tex, Honor System Ty Assn

Marfa Tev, Honor System Ty Assn

**XEJ-TV* (Jualez, Mexico) (May 17, 1951) ch.

5, power—63 kw visual, 3 kw aural, antenna
height— 1,015 feet above average teriain, 300
fect above ground
Address P O Box 112, El Paso, Tex PhoneJuarez 2-0218

Licensee Television de la Fronteia S A
(original owner)

Rep National Time Sales
Color facilities local film, local live local
slides

slides

Highest hour rate \$120

Executives P Meneses II, pres & gen ingr.

Ralph Fitzmaurice, coml mgr, A Lopez Diaz, prog di; John Gayton, film buyer.

Radio affiliate XEJ

FALFURRIAS, Brooks County (ch 52)

FLOYDADA, Floyd County (ch. 45)

FORT STOCKTON, Pecos County (ch. 22)

FORT WORTH, Tarrant County (ch. 5+, 11-, 20-, *26-)

KRLD-TV (see Dallas, Tex.)

KTVT (Sept. 11, 1955): ch. 11; power—209kw visual, 105kw aural; antenna height—1,020 feet above average terrain, 1,074 feet above ground
Address P. O. Box 1317, zone 1. Phone: Pershing 7-6631. TWX FT8076.
Licensee Nafi Telecasting Inc. (acquired station July 1960)
Ownership: See Nafi Stations in "Group Ownership"

Ownership: See Nan Stations in Group Ownership" Rep Blair-Tv Highest hour rate: \$1,000 Video tape Ampex Executive: Kenyon Brown, pres, broadcasting

division
Washington atty: Dow, Lohnes & Albertson.

Washington atty: Dow, Lohnes & Albertson.

Washington atty: Dow, Lohnes & Albertson.

WBAP-TV (Sept. 29, 1948) ch 5; power—100 kw visual, 60 3 kw aural, antenna height—1,070 feet above average terrain, 1,113 feet above ground.

Address: P. O. Box 1780. Phone: Jefferson 6-1981 TWX FT 8049
Licensee: Carter Publications Inc. (original owner).

Ownership: Licensee publishes the Fort Worth Star-Telegram. Owners are Amon Carter Foundation, 20%; A. G. Carter Jr, 16 %%; Ruth Carter Johnson, 17%%; B N Honea, 11 26%, Nenetta Burton Carter, 13 %; H V. Hough, 4 65%; estate of J. M. North, 906%; Phil R. North, 4,13%, and others. Also see "Newspaper Ownership"
Network NBC-TV (primary).
Rep: Peters, Griffin, Woodward Color facilities, network, local film, local live, local sildes.

Highest hour rate: \$1,200.
Video tape. RCA.
Executives: Amon Carter Jr., pres; Harold V. Hough, vp & dir; Roy Bacus, station mgr; Jack Rogers, coml mgr; Robert Gould, prog dir; Lynn Trammell, film buyer; Philip W. Wygant, prom dir; James A. Byron, news editor, Rupert Bogan, chief engr
Washington atty Segal & Marmet.
Radio affiliate: WBAP-AM-FM.

WFAA-TV (see Dallas listing)

WFAA-TV (see Dallas listing)

GAINESVILLE, Cooke County (ch. 49-1)

GALVESTON, Galveston County (ch. 35-, 41-,

KHOU-TV (see Houston)

GONZALES, Gonzales County (ch. 64+)

GREENVILLE, Hunt County (ch. 69-)

HARLINGEN, (also see BROWNSVILLE-HARLINGEN-WESLACO) (ch. 23)

KGBT-TV (Oct 1953) ch. 4; power—100kw visual, 50kw aural; antenna height—990 feet above average terrain, 994 4 feet above ground. Address: P. O Box 711. Phone: Garfield 3-4880 TWX HA 047
Licensee: Harbenito Broadcasting Co (original owner)
Ownership James C Looney, 39 3%. McHenry Tichenor, 25 7%: McHenry Taylor Tichenor, 6.5%; Troy McDaniel, 0.8%; Genevieve Tichenor, 05% Messrs Looney and Tichenor also own 19% and 32% respectively of KUNO Corpus Christi, Tex
Network: ABC-TV (secondary), CBS-TV (primary)
Rep Vernard, Rintoul & McConnell. Highest hour rate \$325.
Video tape Ampex Executives: McHenry Tichenor, pres; Troy McDaniel, gen mgr & film buyer; Joe Yowell, gen sales mgr; Mal Kassanof, prog dir; Frank Sullivan, news dir, Alfred Beck, chief engr. Washington atty: Chadbourne, Parke, Whiteside & Wolfe Radio affiliates: KGBT, KELT-FM.

side & Wolfe Radio affiliates KGBT, KELT-FM,

HEBBRONVILLE, Jim Hogg County (ch. 58)

HENDERSON, Rusk County (ch. 42+)

HEREFORD, Deaf Smith County (ch. 19--)

HILLSBORO, Hill County (ch. 63)

HOUSTON, Harris County (ch. 2-, *8-, 11+, 13-, 23+, 29-, 39-1

KHOU-TV (March 22, 1953) ch. 11; power—316kw visual, 158kw aural; antenna height—1,170 feet above average teriain, 1,196 feet

316kw visual, 158kw aural; antenna height—
1,170 feet above average teriain, 1,196 feet
above ground
Address: 1900 Prudential Bldg. zone 25.
Phone Jackson 9-4811. TWX HO 488
Licensee: Gulf Television Corp. (acquired
station Aug. 6, 1956)
Ownership. See Corinthian Stations in "Group
Ownership." Also see "Newspaper Ownership."
Network: CBS-TV (primary).
Rep H-R Television
Highest hour rate: \$1,200.
Color facilities network.
Video tape Ampex
Executives: C Wrede Petersmeyer, pres,
James C Richdale, Jr., vp & gen mgr; Robeit
S. Wilson, coml mgr; M B. Johnson, film buyger; Roland Brazier, prom mgr, Calvin Jones,
prog dir; Dan Rather, news dir; Art Biggs,
chief engr.
Washington atty: Covington & Burling.
KNUZ-TV (suspended operation but has not

Washington atty: Covington & Burling.

KNUZ-TY (suspended operation but has not turned in construction permit): ch 39; power—
89kw visual; antenna height—680 feet above average terrain, 700 feet above ground.

Address 4701 Caroline St
Permitee KNUZ Inc
Radio affiliate KNUZ.

WHERE

the

decisions

ARE

made

BROADCASTING is. And, the big decision-makers are the executives at the top 50 ad agencies responsible for \$1,000,000 yearly in broadcast advertising. We call this exclusive, influential group "The Million Dollar Cub."

Ty Stations CONTINUED

TEXAS CONTINUED

KPRC-TV (Jan. 1, 1949) ch. 2, power—100 kw visual, 50 kw aural; antenna height—640 feet above average terrain, 6875 feet above

ground
Address P O Box 1234 Phone Madison
3-9271, TWX HO 98
Licensee Houston Post Co (acquired station
May, 1950)
Ownership W P Hobby and family, chief
owners. Licensee publishes the Houston Post
Also see "Newspaper Ownership."
Network NBC-TV (piimary)
Ren' Petry

Rep. Petry Color facilities network, local film, local

Color facilities network, states slides
Highest hour rate \$1200.
Video tape Ampex (2)
Executives W P Hobby, board chmn, Jack Harris, vp & gen mgi, Jack McGrew, station mgr & comi mgr, Paul Huhndorff, operations mgr & chief engr, Mary Damiel, film buyer, Kirt Harris, prom mgr, Pat Flaherty, news di Washington atty: Miller & Schroder.
Radio affiliate KPRC

KTRK-TV (Nov. 20, 1954) ch. 13; power—316kw visual, 170kw aural, antenna height—960 feet above average terrain, 978 feet above

Address: P. O Box 12, zone 1. Phone Jack-on 6-1313. TWX HO 863 (program), HO 1072 (sales)

(sales).

Licensee: Houston Consolidated Television Co (original owner)
Ownership: KTRH Broadcasting Co. (KTRH Houston-Houston Chronicle). 32%; Roy Hofheinz, 16%, and others. Mr. Hofheinz also owns 25% of KTHT Houston and 9% of KRYS Corpus Christi. Interlocking ownership with KPEL Lafayette, La Also see "Newspaper Ownership."
Network ABC-TV (primary).
Rep: Hollingbery.
Highest hour rate: \$1,100.
Color facilities: network, local film, local slides.

slides

slides.
Video tape Ampex.
Executives: John T Jones, Jr., pres; Willard E. Walbridge, exec vp & gen mgr, William F. Bennett, coml mgr, John E. Hill, prog dir, Hugh Pickett, film buyer; Lila Gordon, public relations dir; William T. Wagner, prog operations dir, Tom L Hiner, chief engr.
Washington atty Dow, Lohnes & Albertson

Address U of Houston, zone 4. Phone Capitol 4-0111

Licensee U. of Houston (original owner). Video tape Ampex

Licensee U. of Houston (original owner).
Video tape Ampex
Executives Col. W B Bates, chmn, Board of
Regents Roy Barthold, gen mgr, Ray Yelkin,
operations mgr, O C Crossland, chief engr.
Radio affiliate KUHF-FM

HUNTSVILLE, Walker County (ch. 15)

JACKSONVILLE, Cherokee County (ch. 36-)

JASPER, Jasper County (ch. 49 +)

KERMIT, Winkler County (ch. 14)

KILGORE, Gregg County (ch. 59-)

KINGSVILLE, Kleberg County (ch. 40)

LAMESA, Dawson County (ch. 28)

LAMPASAS, Lampasas County (ch. 40-)

LAREDO, Webb County (ch. 8, 13, *15+, 27-, 39)

RGNS-TV (Jan 3, 1956) ch 8; power—6 kw visual, antenna height—170 feet above average terrain, 241 feet above ground Address P O Box 1375 Phone Randolph 3-3674 TWX 243.

Licensee Southwestern Operating Co (acquired station Sept. 1, 1958)
Ownership: See Don W Reynolds stations in "Group Ownership." Also see "Newspaper Ownership."
Network ABC-TV (secondary), CBS-TV (primary), NBC-TV (primary).
Rep Headley-Reed Highest hour rate. \$200
Executives Donald W Reynolds, pres, Roy J. Bowman, gen mgr, coml mgr & film buyer; David Leyendecker, prog dir, W. Irven Simpson, chief engr.
Washington atty Haley, Wollenberg & Bader

LEVELLAND, Hockley County (ch. 38-)

LITTLEFIELD, Lamb County (ch. 32)

LONGVIEW, Gregg County (ch. 32, 38+)

LUBBOCK, Lubbock County (ch. *5-, 11, 13-, 20, 26)

KCBD-TV (May 10, 1953) ch 11; power—100 kw visual, 50 kw aural, antenna height—760 feet above average terrain, 787 feet above ground

ground
Address P O Box 1507. Phone Sherwood
4-1414 TWX LU 8093
Licensee Bryant Radio & Television Inc.
(original owner).
Ownership: Caprock Broadcasting Co, 65%
(voted by Caprock majority owner Joe H. Bryant); J D Leftwich, 20%; Maple Wilson and
Lubbock National Bank, trustee, each 5%, Hub
K. Jones and Marvin Jones, each 25%
Network NBC-TV (primary), ABC TV (secondary)

Network NBC-TV (primary), ABC TV (secondary)
Rep Raymer
Color facilities' network
Highest hour rate \$100
Executives Joe H Bryant, pres; Robert L
Snyder, asst gen mgr, George L Tarter, coml
mgr & film buver, Ray Poindexter, natl sales
mgr, Bill Taylor prog dir, Joan Prigmore,
prom mgr, Joe Gilbert, news dir, Frank Lee,
chief engr
Washington atti Welch, Mott & Morgan
Radio affiliate KCBD

KDUB-TV (Nov. 13, 1952) ch 13, power—316 kw visual, 158 kw aural, antenna height—820 feet above average terrain, 841 feet above ground.

Address P O Box 1475 Phone: Sherwood 4-2345. TWX LU-8111
Licensee: Texas Telecasting Inc (original owner)

owner). wner).

Ownership See Texas Telecasting Stations

"Group Ownership"

Network CBS-TV (primary).

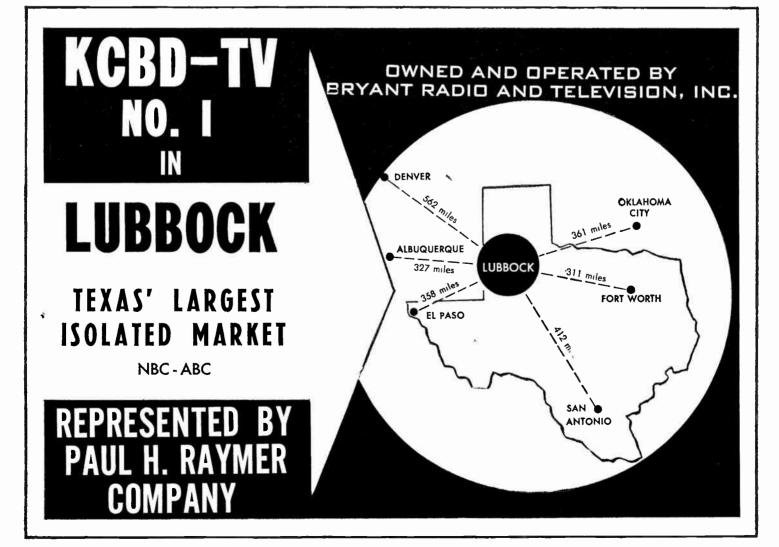
Rep. Branham

Color facilities network, local film, local

slides
Highest hour rate \$400
Video tape Ampex (2)
Executives W. D. (Dub) Rogers, pres & gen
mgr; W H Shipley, vp, R S. (Bud) Nielsen,
gen sales mgr, John Henry, natl sales mgr,
Ray Trent, prog dir & film buyer, Rudy
Starnes, chief engr, Ray Huffer, prom mgr;
Duncan Ellison, news dir.
Washington atty Eliot Lovett.
Radio affiliate: KDUB

*KTXT-TV (construction permit, target date Summer 1961) ch 5, power—111 kw \isual, antenna height—450 feet above average ter-rain, 492 feet above ground. Address Texas Technological College Phone

Address To Porter 5-8541



A PAID TESTIMONIAL FROM VICTOR ALESSANDRO FOR KPRC-TV, HOUSTON





You perhaps know how we gently persuade famous people to say nree, sincere-sounding things about KPRC-TV. WE PAY THEM MONEY! Take Victor Alessandro. We approached the conductor of The San Antonio Symphony recently while he was in Houston to guest-conduct the Houston Symphony. He was rehearsing, and at first he mistook us for a music critic and picked up his largest baton But, we handed him a violin-case full of money and asked him to say something nice about KPRC-TV

"Television?" he shouted "Surely you're joking! Television is for children and grown-ups who know no better Do you mistake me for a

politician?"

We begged, we pleaded, we implored. Then we filled a bass-fiddle case with money. Dr. Alessandro agreed to watch Channel 2. "Viola!" he cried aloud "Can this be television? It looks exactly like Mozart, or Beethoren. Why it would indeed be a shame to waste this splendid art on children or unannecictive groups. children or unappreciative grown-ups May I watch a little longer?" As Dr Alessandro discovered (and you can, too) — KPRC-TV is the one television produced on purpose to please KPRC-TV in Houston alone gives you the true, exact flavor of GRADE A television.

No other television looks or sounds or stays pleasant and persuasive like KPRC-TV, because

no other television is produced like KPRC-TV

EDWARD PETRY & CO.

COURTESY OF SKIPPY PEANUT BUTTER

if you like TV, you'll love KPRC-TV, Houston

TY Stations CONTINUED

TEXAS CONTINUED

LUFKIN, Angelina County (ch. 9, 46--)

KTRE-TV (Aug 31, 1955) ch 9, power—27 5 kw visual, 12 5 kw aural, antenna height—650 feet above average terrain, 540 feet above ground
Address P. O Box 701 Phone Neptune 4-7771 TWX 778.
Licensee Forest Capital Broadcasting Co (original owner)
Ownership R. W. Wortham Jr, 33%; E L Kurth Sr, 16 3%; Henry B Clay, 15 6%. and others Mr Clav is executive vice president and director of KTHS & KTHV (TV) Little Rock, Ark. and KWKH-AM-FM Shreveport, La Network ABC-TV (per prgoram), CBS-TV (extension market plan), NBC-TV (program extension plan).
Rep Venard, Rintoul & McConnell Color facilities network Highest hour rate \$250 Executives R W. Wortham Jr, pres; Richman Lewin, vp, gen mgr & film buyer; Rovce Christenson, comi mgr, Bill Carter, prog dir; Pat Mathews, prom mgr; Lee Butler, news dir. Fred Clinton Hill, chief engr Washington atty Cohn & Maiks Radio affiliate KTRE

McALLEN, Hidalgo County (ch. 20-)

McKINNEY, Collin County (ch. 65-)

MARFA, Presidio County (ch. 19+)

MARSHALL, Harrison County (ch. 16-)

MERCEDES, Hidalgo County (ch. 66)

MEXIA, Limestone County (ch. 50-)

MIDLAND, Midland County (ch. 2+, 18)

KMID-TV (Dec 18, 1953) ch 2, power—100 w isual, 50 kw aural; antenna height—500 eet above average terrain, 547 feet above feet

ground
Address Midland, Tex Phone Mutual
2-7321 TWX ML 8115
Licensee Midessa Television Co. (original

owner)

owner)
Ownership See R H Drewly stations in "Group Ownership"
Network NBC-TV (primary), ABC-TV (sec-

Network NBC-TV (primary), ABC-TV (secondar)
Rep Venard, Rintoul & McConnell, Clarke
Brown Co
Color facilities: network.
Highest hour rate: \$350
Executives J Conrad Dunagan pres; R F
Herndon Jr, gen mgr & film buyer, Howard C
Evans comi mgr & prom mgr, George Dolmas,
prog dir; William Buford, chief engr
Washington atty Lyon, Wilner & Bergson
KMID-TV Translator: K76AP Big Lake, Tex.,
Big Lake Translator System Inc, c/o James W
Matthews, 810 Texas St, Big Lake

MINERAL WELLS, Palo Pinto County (ch. 38) MISSION, Hidalgo County (ch. 70+)

MONAHANS, Ward County (ch. 9-)

KYKM-TV (Dec 1, 1958) ch 9; power—100 kw visual, 50 kw aural, antenna height—710 feet above average teriain, 780 feet above ground

Address Drawer K Phone Wilson 3-4347. TWX 8387 Tri-Cities Broadcasting Co. (orig-Licensee

Licensee Tri-Cities Broadcasting Co. (original owner)
Ownership J Ross Rucker, J B Walton and Helen Winborne Walton, each 33 1/8 %
Network ABC-TV (primary)
Rep Masla, Clyde Melville (Southwest).
Highest hour rate \$200
Executives J Ross Rucker, pres & gen mgr. Charles Roberson, prog dir, Glenn White, film buyer, Jay Derrick, prom mgi, Macel Coleman, news dir, Rubin Masters, chief engr
Washington atty Dow, Lohnes & Albertson Radio affiliate KVKM

MOUNT PLEASANT, Titus County (ch. 35)

NACOGDOCHES, Nacogdoches County (ch. 19-,

KTES (resumed program tests in 1960 after suspension) ch. 19, power—166 kw visual; antenna height—290 feet above average terrain, 295 feet above ground Address P. O. Box 248 Phone. Logan 4-4181

Permittee station 1960) G P (Pat) Scoggins (acquired

NEW BRAUNFELS, Comal County (ch. 62-)

ODESSA, Ector County (ch. 7-, 24-)

KOSA-TV (Jan 1, 1956) ch. 7; power—316 kw visual, 158 kw aural; antenna height—740 feet above average terrain, 726 feet above ground
Address P. O. Roy 4195 Phone Foderal

Address P O Box 4186 Phone Federal 7-8301 TWX 8756 Licensee Southwest States Inc (original

Owner)
Ownership See Trigg-Vaughn Stations in "Group Ownershin"
Network CBS-TV (primary).
Rep' Bolling
Highest hour rate \$400
Executives Cecil L Trigg pres & gen mgr
John Vacca, station mgr Ed Costello, sales
mgr; George C Collie, natl sales mgr, Al Helton, prod mgr, John Whitson, news dir, William R Shock, chief engr
Washington atty Haley, Wollenberg & Bader.
Radio affiliate KOSA

KOSA-TV Translators: K77AB Alpine-Marfa.

KOSA-TY Translators: K77AB Alnine-Marfa. Tex. Honor System Tv Assn., c/o Kenneth R Hughes P O Box 848, Alnine, K70BI Big Lake Tex. Big Lake Translator System Inc. c/o James W. Matthews, 810 Texas St, Big

ORANGE, Orange County (ch. 43-)

PAMPA, Gray County (ch. 17-)

PARIS, Lamar County (ch. 33+)

PEARSALL, Frio County (ch. 31)

PECOS, Reeves County (ch. 16+)

PERRYTON, Ochiltree County (ch. 22)

PLAINVIEW, Hale County (ch. 29+)

PORT ARTHUR, Jefferson County (see BEAU-MONT)

KPAC-TV (see Beaumont)

PRESIDIO, Presidio County (ch. 21)

QUANAH, Hardeman County (ch. 42) RAYMONDVILLE, Willacy County (ch. 64-)

ROSENBERG, Fort Bend County (ch. 17-)

SAN ANGELO, Tom Green County (ch. 3-, 8+, 17+, *23-)

KCTV (June 26, 1953) ch. 8; power—25.1 kw visual; antenna height—420 feet above average terrain, 443 feet above ground (CP for power —269 kw visual; antenna height—446 feet above ground)
Address. P. O Box 1941 phone 7183. TWX 8585

8585
Licensee Westex Television Co. (acquired station March 25, 1959)
Permittee Texas Technological College.
Ownership Houston H Harte Jr., 49%; Roy
H Simmons and B P. Bludworth, each 25%;

H Simmons and B P. Bludworth, each 25%;
Bruce Meador, 1%
Nctwork CBS-TV (primary), ABC-TV (secondary), NBC-TV (secondary)
Rep Venard, Rintoul & McConnell Clyde
Melville (Southwest)
Highest hour rate: \$225.
Executives. J. H Hubbard, gen mgr; film
buver & prom dir; Jerry Burns, coml mgr; Al
Cobb, prog dir; R. E. De Loach, bus mgr.

SAN ANTONIO, Bexar County (ch. 4, 5, *9-,

KCOR-TV (June 2, 1955) ch. 41; power—11 kw visual, 6 kw aural, antenna height—500 feet above average terrain, 598 feet above ground.

Address 111 Martinez St. Phone: Capitol 5-2751

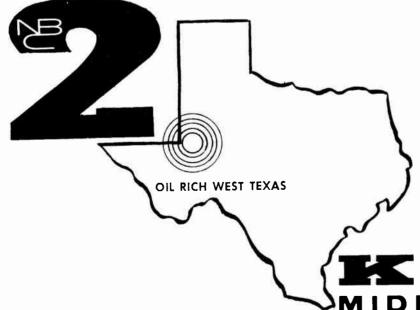
5-2751 Licensee: KCOR Inc. (original owner). Ownershin: R A Cortez, 59.7%; William P Smythe, 9 9% and others Reps: Richard O'Connell; Dora Clayton; Tracy Moore, Harry Wheeler; Jack Hethering-

ton
Highest hour rate \$200
Executives Raoul A. Cortez, pres, Nathan
Safir, vp & gen mgr; R A Cortez Jr. coml
mgr; Emilio Nicolas, prog dir; Sam Murray,
film buyer, Marvin L Fiedler, chief engr
Washington atty Haley, Wollenberg &
Rader

Bader. Radio affiliate: KCOR

Radio affiliate: KCOR

RENS.TV (Feb 15 1950) ch 5: power—100
kw visual; antenna height—1,390 feet above
average terrain, 1,531 feet above ground
Address Avenue E & 4th St. Phone: Capitol
5-7411 TWX SA 100
Licensee Express Pub. Co. (acquired station
Nov 1, 1954)
Ownership Licensee publishes San Antonio
Express and News George W. Brackenridge
estate 33 ½% Frank G Huntress Jr. 20.43%;
Mrs Carrie S Frost, 11 44%; Mrs Katherine
H Minter, 4 40%, and others. Also see "Newspaper Ownership"
Network: CBS-TV (primary)
Rep Peters, Griffin, Woodward
Highest hour rate \$700
Color facilities network.
Video tape Ampex



1960 census shows Midland County GREW 167% from 1950 to 1960. Ector County, (Odessa) GREW 114%. Midland Consumer spendable income is 26.8% ABOVE United States average. Ector County is 193% ABOVE.

ODESSA MIDLAND

Executives: Frank G Huntress Jr., pres; Wayne Kearl, gen mgr; Bill Lydle, natl sales mgr; Dick Dickerson, local sales mgr; Pete McCausland, operations mgr & film buyer; Leonard McKenzie, prom dir, Richard Roll, news dir; Bill Jackson, chief engr.
Washington atty Loucks, Zias & Jansky. Radio affiliate. KENS.

KONO-TV (Jan. 21, 1957) ch. 12; power—316 kw visual, 158 kw aural, antenna height—480 feet above average terrain, 573 feet above

Address: P. O Box 2777. Phone: Capitol 7611. TWX SA 122
Licensee: Mission Telecasting Corp. (original Address: 6-7611. TV

6-7611. TWX SA 122
Licensee: Mission Telecasting Corp. (original owner).
Ownership: Mission Broadcasting Co. (KONO), 50% (voted by majority owner Eugene J Roth); Joe R Straus, 13%; James Calvert, 10%, Lafayette Ward and Leslie Flowers, each 75%; L. A Douglas and Sylvan Lang, each 5%, Jesse H Oppenheimer, 2%.
Network: ABC-TV (primary).
Rep. Katz.
Color facilities: network
Highest hour rate \$700
Video tape: Ampex (2).
Executives: Bob A Roth, pres & coml mgr;
James M. Brown, vp & gen mgr, W. Perry
Dickey, film buyer & prog dir; Katie Ferguson, prom mgr; Key Herbert, news dir; George Ing, dir of engineering.
Washington atty: Welch, Moit & Morgan.
Radio affiliate: KONO-AM-FM.

KONO-TV Translators: K83AM Carrizo

Radio affiliate KONO-AM-FM.

KONO-TV Translators: K83AM Carrizo Springs and Crystal City, Winter Garden Translator System Inc, c/o D D. Ayers, Box 816, Crystal City, Tex.

WOAI-TV (Dec. 11, 1949) ch. 4; power—100 kw visual, 50 kw aural; antenna height—1,480 feet above average terrain, 1,531 feet above ground

Address P. O Box 2641. Phone: Capitol 7-4221. TWX SA 37.

Licensee: Southland Industries Inc. (original owner).

Licensee: Southland Industries Inc. (original owner).

Ownership: Hugh Halff Jr. & family.

Network. NBC-TV (primary).

Rep Petry
Color facilities network, local film, local live, local slides.

Highest hour rate: \$700.
Video tape: Ampex (2)
Executives: Hugh Halff Jr., board chmn, James M. Gaines, pres & gen mgr; George C. Beaury, vp & treas, Charles L Jeffers, vp & engineering dir, Edward V. Cheviot, station mgr; Robert Reed, prog mgr; Frank McCall, news dir, Charles E Larkins, prom mgr.

Washington atty: Hogan & Hartson.
Radio affiliate: WOAI

SAN BENITO, Cameron County (ch. 48)

SAN MARCOS, Hays County (ch. 53+)

SEGUIN, Guadalupe County (ch. 14-)

SEYMOUR, Baylor County (ch. 24+)

SHERMAN, Grayson County (ch. 46+) KKII (TV) (see Ardmore, Okla.).

SNYDER, Scurry County (ch. 30+)

STEPHENVILLE, Erath County (ch. 32+)

SULPHUR SPRINGS, Hopkins County (ch. 41)

SWEETWATER, Nolan County (ch. 12)

KPAR-TV (Jan. 30, 1956) ch. 12; power—145 kw visual, 72 kw aural; antenna height—580 feet above average terrain, 692 feet above

Address: P O Box 1475, Lubbock, Tex. Phone: Sherwood 4-2345 (Lubbock). TWX LU-8111 (Lubbock) Licensee: Texas Telecasting Inc. (original

Licensee Texas Telecasting Inc. (original owner)
Ownership See Texas Telecasting Stations in "Group Ownership"
Network CBS-TV (primary).
Rep Branham
Color facilities: network, local film, local slides

ndes Highest hour rate \$200. Executives. Jimmie Isaacs, vp & station mgr Washington atty Eliott Lovett.

TAYLOR, Williamson County (ch. 58+)

TEMPLE, Bell County (ch. 6, 16, 22+)

KCEN-TV (Waco) (Nov. 1, 1953) ch 6; power—100kw visual, 50 lkw aural, antenna height—830 feet above average terrain, 833 feet above ground Address' P. O Box 188, Temple Phone: Plaza 3-1846. Waco: Prospect 3-6868, Temple TWX Eddy, Tex. 8486

Licensee Bell Publishing Co (original owner)

Licensee Ben Tusting Licensee Ben Tusting Compariship: Frank W Mayborn 95%, and C A. Schulz, 5%. Licensee publishes Temple Daily Telegram. Mr. Mayborn is principal owner of KTEM, Temple, part owner of Sherman Democrat, Sherman, and Killeen Herald, Killeen, all Texas. Also see "Newspaper Ownership."

Killeen, all leas. All ership."

Network: NBC-TV (primary)
Rep. Blair Tv Assoc
Highest hour rate \$400
Color facilities network.
Executives. Frank W. Mayborn pres; Burton
Bishop, gen mgr & film buyer; Doug Thomp-

son, asst mgr; Jim Ham, prom mgr; Dean Oorton, news dir, Curtis M Casey, chief engr. Washington atty: Fisher, Wayland. Duvall & Southmayd

KCEN-TV Translator: K80AJ San Saba, Tex., Norman Phillips, P. O. Box 682, San Saba.

TEXARKANA, Bowie County (ch. 6+. *18, 24-)

TEXARKANA, Bowie County (ch. 6+, *18, 24-)

KCMC-TV (Aug 16, 1953) ch 6; power—
100 kw visual, 50 kw aural; antenna height—
380 feet above average terrain, 390 feet above
ground (CP for antenna height—1,590 feet
above average terrain, 1.589 feet above ground).
Address P. O. Box 1948 Phone 3-1133. TWX
TEXAR 260.

Licensee: KCMC Inc. (original owner).
Ownership Camden News Pub Co (Walter
E and Betty P Hussman), 50%: Bettie M.
Palmer, 17%; W. E & Betty P Hussman,
13%; Alden P. Mooney, 10%; J Q Mahaffey,
4%, and W D Palmer, 3% Ownership interlocks with KCMC-AM-FM Texarkana and
KAMD Camden, Ark Palmer-Hussman properties include Texarkana Gazette and News,
Hot Springs (Ark) New Era and SentinelRecord, El Dorado (Ark.) News-Times, Magnolia (Ark) Banner-News, Hope (Ark) Star
and Jacksonville (Tex) Progress C E Palmer estate and Bettie M Palmer own 10 75% of
KXAR Hope and 75% of KVMA Magnolia,
both Arkansas Also see "Newspaper Ownershin"

Network ABC-TV (primary), CBS-TV (secondary) NBC-TV (secondary)
Rep Venard Rintoul & McConnell; Clvde
Melville (Southwest); Jas S Ayers (South-

Melville (Soutnwest,, east)
Color facilities: network
Highest hour rate: \$350
Executives: Walter E Hussman, nres: Walter M Windsor gen mgr Mack S Walker, local mgr Les Eugene prog dir, Walter M Windsor film buyer Cynthia LeFan, prom dir Les Eugene news dir, Edward Covington, chief ener Jack Tompkins farm service dir Washington atty: James E Greeley Radio affiliate KCMC-AM-FM

TYLER, Smith County (ch. 7, 61+, 72)

RLTV (Oct 15 1954) ch 7 power-316 kw visual, 214 kw aural antenna heipht—520 feet above average terrain 495 feet above ground. Address: P O Box 957. Phone Lyric 2-3873. TWX TY 8672

Licensee Channel Seven Inc (acquired station Sept 17, 1959)
Ownership: Lucille Ross Buford Morrell, 50%; Marshall Pengra, 20% Lucille Ross Buford Morrell, guardian for Robert P Buford, 10%; Geoffrey R Buford, 10%; and Gerald B Buford, 10% Mr Pengra is vice president of WATO Oak Ridge Tenn.

Network: ABC-TV (primary) CBS-TV (secondary) NBC-TV (primary)
Rep: H-R Television
Color facilities: network.
Highest hour rate: \$300

Executives: Lucille Ross Buford Morrell, chief owner; Marshall H Pengra, gen mgr & film buyer; John Lenox, coml mgr; Bonnie Lenox, prog dir & prom mgr; Ralph Coleman, news dir; Hudson C Collins, chief engr
Washington attv: Halev Wollenberg & Bader; also McKenna & Wilkinson

UVALDE, Uvalde County (ch. 20)

UVALDE, Uvalde County (ch. 20)

VERNON, Wilbarger County (ch. 18+)

VICTORIA, Victoria County (ch. 19+)

WACO, McLennan County (ch. 10+, *28-, 34) KCEN-TV (see Temple).

KWTX-TV (See Temple).

KWTX-TV (April 1955) ch. 10; power—107kw visual. 53kw aural antenna height—520 feet above average terrain 461 feet above ground Address P O Box 7128 Triangle Station. Waco Phone Plaza 6-4451 TWX WC 8480 Licensee KWTX Broadcasting Co (original owner)

Licensee KWTX Broadcasting Co (original owner)
Ownership. W W Naman 13 76%. Hilton E Howell 10 12% Ross M Sams 9 78%. Milford N Bostick 9 1% W W. Callan 9 78%. Robert E Levy, 862%; Thomas D Stribling, 626%; Ellender S Chase 3 53% and LBJ Co, 29 05%. For LBI holdings see that listing in "Group Ownership." Licensee owns 50% of KBTX-TV Bryan and 78 9% of KNAL Victoria, both Texas Mr Bostick owns 21 1% of KNAL See KWTX Stations in "Group Ownership." Network ABC-TV (secondary), CBS-TV (primary)

Network ABC-TV (secondary), CBS-TV (primary)
Rep' Venard, Rintoul & McConnell
Highest hour rate \$375
Color facilities network
Executives' M N (Buddv) Bostick, pres & gen mgr; Pete McNee, nail sales mgr; J M Brinegar, local sales mgr Curt Matties, prog dir & film buyer, Ralph G Webb, prom mgr; Ken Smith news dir Jesse Dove, chief engr. Radio affiliate KWTX

WAXAHACHIE, Ellis County (ch. 45-)

WEATHERFORD, Parker County (ch. 51)

WESLACO (see BROWNSVILLE—HARLINGEN— WESLACO)

KRGV-TV (April 10 1954) ch 5, power—100kw visual, 50kw aural, antenna height—750 feet above average teriain, 791 feet above ground Address 309 S Missouri Phone Woodlawn 8-3131 TWX Weslaco 072

Licensee The LBJ Co. (acquired station Aug. 1, 1955)
Ownership. See LBJ in "Group Ownership."
Network ABC-TV (secondary), NBC-TV

Network ABC-TV (secondary), NBC-TV (primary).

Rep Raymer.

Highest hour rate \$300
Video tape RCA.
Executives: Claudia T. Johnson, climn of board; J. C. Kellam, pres & gen mgr Charles L. Brooks, station mgr & film buyer, T. Marshall Weaver, sales mgr; Fred Noble, operations dir; Hank Page, promotion mgr, James Metcalf, news dir, Lewis Hartwig, chief engr.

Washington atty Cohn & Marks
Radio affiliate: KRGV.

WICHITA FALLS, Wichita County (ch. 3, 6-,

KFDX-TV (Apıll 12, 1953) ch. 3, powel—100 kw visual, 70kw aural; antenna height—1,060 feet above average terrain, 1,049 feet above

Address P O. Box 2040. Phone 692-4530.
Licensee: Wichtex Radio & Television Corp.
(original owner).
Ownership Darrold A Cannan and family,
majority owners. Mr Cannan also owns 21%
of KFDM-AM-TV Beaumont.
Network. ABC-TV (secondary), NBC-TV
(primary).

Network. ABC-TV (secondary), NBC-TV (primary).

Rep. Raymer
Highest hour rate: \$400
Color facilities: network, local film, local slides.
Video tape: Ampex.
Executives. Darrold A. Cannan, pres. Howard H. Fry, vp & film buyer; Darrold A. Cannan Jr., vp & promotion mgr; Bob Walker, sales mgr; Tom Crane, program dir, Norman Duncan news dir; John Adams, chief engr.
Washington atty: Miller & Schroedei.

KSYD-TV (March 1, 1953) ch. 6; power—100 kw visual, 50 kw aural; antenna height—1,020 feet above average terrain; 1,028.4 feet above ground.

ground.

Address: P. O. Box 2130. Phone: 322-6957. TWX WF 8388.

Licensee KSYD Television Co (acquired station Feb. 1956).

Ownership Nat Levine and Theodore Shanbaum, each 25%, Irving L Gold and Murray Gold, each 12 5%, Rov Aaron, Ben Aaron and Leon Aaron, each 667%, and Sidney A Grayson, 5%

son, 5%

Network: CBS-TV (primary).
Rep. Blair Television Assoc.
Color facilities. network
Highest hourly rate: \$400.
Video tape: Ampex.
Executives: Sidney A. Grayson, pres, gen mgr & film buyer, Bob Cain, coml mgr Stuart
W. Klein, prog dir, Mrs. Mary Norwood, prom.
mgr: Bill Richie, news dir; Herbert T. Wiley, chief engr.
Washington atty. Koteen & Direct

Washington atty: Koteen & Burt. Radio affiliate KSYD.

ZAPATA, Zapata County (ch. 49)

UTAH

*Non-commercial educational.

BRIGHAM, Box Elder County (ch. 36-)

CEDAR CITY, Iron County (ch. 5)

LOGAN, Cache County (ch. 12-, 30, *46)

KVNU-TV (not on air; granted Feb. 27, 1958; target date unknown) ch. 12; power—2 95kw visual; antenna height—470 feet below average terrain, 267 feet above ground.
Address 1393 N Main St.
Permittee Cache Vallev Broadcasting Co.
Ownership Herschel Bullen, 40 3%, Reed Bullen 30 5%, and others
Washington atty: Wilkinson, Crogun & Barker.

OGDEN, Weber County (ch. 9+, *18-, 24)

RVOG-TV (not yet on air; target date fall 1960) ch 9, power— 24 5 kw visual, antenna height—750 feet above average terrain, 341 feet above ground.

Address P. O Box 325. Phone Export 2-7535

Licensee United Telecasting and Radio Co.

Licensee United Telecasting and Later (original owner)
Ownership United Broadcasting Co. licensee of KVOG Ogden, 80%, Richard K. and Robert G Hemingway, 10% each.
Rep Grant Webb & Co
Executives A. G. Webb, pres & gen mgr; Emerson F Ritchie, comi mgr David B Affleck, news dir, Dennis O Nielsen chiefengr

washington atty Dow, Lohnes & Albertson Radio affiliate. KVOG

*KWCS-TV (not on air; target date not announced) ch *18; power—045 kw visual; antenna heighi—850 feet below average terrain, 1127 feet above ground
Permittee Weber County School District (original owner) (original owner).

PRICE, Carbon County (ch. 6)

1960 BROADCASTING YEARBOOK . PAGE A-97

TY Stations CONTINUED

UTAH CONTINUED

PROVO, Utah County (ch. 11+, 22, *28)

KLOR-TV (Dec. 17, 1958) ch 11; power—903 kw visual, antenna height—2,840 feet above average terrain, 1395 feet above ground Address. P. O. Box 44. Phone: Franklin 3-2951 TWX Provo 468-U.
Licensee Beehive Telecasting Corp (original owner)

Licensee Beehive Telecasting Corp (original owner)
Ownership Samuel B. and Jeannette C. Nissley, 69% and others.
Rep Forjoe T\
Highest hour rate \$350.
Color facilities, local film, local slides.
Video tape. Ampex.
Executives: Samuel B. Nissley, pres. gen mgr & film buyer Paul S Karr, prod dir, Louis T Sayre, sales mgr, Gavlon Rowan, prog dir Vern Brimley Jr, prom mgr, Richard Hemstrom, news dir, Kenneth Hacking, chiefengr

engr Washington atty. Scharfeld & Baron.

RICHFIELD, Sevier County (ch. 13+)

ST. GEORGE, Washington County (ch. 18+)

SALT LAKE CITY, Salt Lake County (ch. 2-, 4-, 5+, *7-, 20+, 26)

KLOR-TV (see Piovo, Utah)

KCPX-TV (Apiil 15, 1948) ch 4 power—
26 9 kw visual, 115 kw aural, antenna height—
3,030 feet above average terrain, 182 feet above

26 9 kw visual, 115 kw aural, antenna height—3,038 feet above average terrain, 182 feet above ground
Address 130 Social Hall Ave, zone 11 Phone Davis 2-5681 TWX SU 71
Licensee Columbia Pictures Electronics Co. Inc (acquired station Dec 8, 1959)
Ownership Wholly owned by Columbia Pictures Cop
Network ABC-TV
Rep Katz Agency
Highest hour rate \$650
Color facilities network, local slides
Video tape Ampex
Executives Noiman Louvau, vp & gen mgr,
Harold Woolev sales dir, Don Rainger, prog
dir & film buver, kenneth J Hanni, bus mgr,
William E Anderson, adv & prom dir Roy
Gibson news dir, Allen Gunderson, engrg dir
Washington atty Dow Lohnes & Albertson
Radio iffiliate KCPX-AM-FAI Delta Hab

Radio iffiliate KCPX-AM-FM

**RCPX-TV Translators: K17.AJ Delta Utah Millard County C/o Dale Ashman Box 6 Filmole, Utah, K86AI Ely, Nev., White Pinc Ty District No 1, c/o James Gottfredson Jr., Box 1230, Ely, K73AN Eureka, Nev., Eureka Ty District C o Ronald V Hicks, K75AG Evanston, W. vo., Evanston Non-Profit Tv Inc., c/o Hairy O Connoi. 242 12th St. Evanston, K74AO Fillmore Utah Millaid County, c/o Dale Ashman, Box 6, Fillmore, K72AS La Barge, Wyo, La Barge Community Tv Inc., c/o George D Eubank, La Barge; K83AD McGill, Nev., White Pine Tv District No 1, c/o James Gottfredson Jr., Box 1230, Ely, Nev., K78AA Orangeville, Castle, Dale, Ferron & Huntington, all Utah Emery County c/o William Justeson, Orangeville, K74AF Rock Springs, Wyo, Translator Tv Broadcasting Corp., c/o John E Wendt, Box 912, Rock Springs

KSL-TV (June 1949) ch 5, power—331 kw visual 182 kw aural; antenna height—3,660 feet above average terrain, 90 feet above ground

ground
Addics 145 Social Hall Ave, zone 11
Phone. Elgin 5-4641. TWX SU 373
Licensee Radio Service Corp. of Utah (original owner).
Ownership: See Corp of President, Church of Jesus Christ of Latter Day Saints in "Group Ownership."
Network: CBS-TV (primary).
Rep: CBS Television Spot Sales
Color facilities: network.
Video tape: Ampex
Executives: Jay W Wright, pres; D. Lennox
Murdoch, vp & mgr Lloyd E Cooney, gen sales
mgr, Wayne F. Richards, operations dir; Richard V. Thirlot, film buyer, Emanuel A. Floor, sales development & prom services dir; J Bradley Wright, news dir, Vincent E Clayton, chief

engr. Washington atty: Wilkinson, Cragun, and

Barger Radio affiliate KSL-AM-FM

Radio affiliate KSL-AM-FM

KSL-TV Translators: K83AF Delta, Utah, Millard County, c/o Dale Ashman, Box 6, Fillmore, Utah, K70AT Ely, Nev, White Pine Tv District No. 1, c/o James Gottfredson Jr, Box 1230, Ely, K76AF Eureka, Nev, Eureka Tv District c/o Ronald Y, Hicks, K79AC Evanston, Wyo, Evanston Non-profit Tv Inc, c/o Hairy O'Connor, 242 12th St., Evanston, K80AN Fillmore, Utah, Millard County, c/o Dale Ashman, Box 6, Fillmore; K78AF La Barge & Big Piney, Wyo, La Barge Community Tv Inc, c/o George Eubank, La Barge, K73AH McGill, Nev, White Pine Tv District No. 1, c/o James Gottfredson Jr., Box 1230, Ely, Nev; K70AR Orangeville, Castle, Dale, Ferron & Huntington all Utah, Emery County, c/o William Justeson, Orangeville; K78AB Rock Springs, Wyo., Translator Tv Broadcasting Co-op Inc., c/o John E. Wendt, Box 912, Rock Springs.

*KUED (Jan 20, 1958) ch. 7, power—27.5 kw visual, 16.6 kw aural; antenna height—3,050 feet above average terrain, 202 feet above ground.

Address: 101 Music Hall, U. of Utah, zone 12 Phone Davis 8-9011, Ext 2434.

Licensee U. of Utah (original owner).
Video tape Ampex.
Executives. Dr. A. Ray Olpin, pres of U of Utah, Dr. Keith M. Engar, gen mgr, Byron J Openshaw, prog mgr, Rex L Campbell & Boyer Jaivis, assoc prog dirs, Betty N. Smedley, prom mgr, Paul C. Cracroft, news dir, H. W Holtshouser, chief engr
Radio affiliate *KUER (FM).

KUTV (Sept. 26, 1954) ch 2, power—45 7 kw isual, 25 1 kw aural, antenna height—3,060 eet above average teriain, 229 feet above

ound
Address 179 Social Hall Ave, zone 11.
hone Davis 2-2505 TWX SU 479
Licensee KUTV Inc (acquired station May Phone

Phone Davis 2-2305 TWA SO 473
Licensee KUTV Inc (acquired station May 31, 1956)
Ownership See A L. Glassmann Stations in "Group Ownership" Also see "Newspaper Ownership"
Network NBC-TV
Rep Avery Knodel
Coloi facilities network.
Highest hour rate \$700.
Video tape Ampex (2).
Executives A. L. Glasmann, pres George
C Hatch, vp Bient H. Kirk, gen mgi, Robert
B Smith, nall sales mgr, Duane Hill, prog dir, Sid Cohen, film buyer, Keith Nicholson, prom mgr, Doug Mitchell, news dir, B R Caipenter, chief engr
Washington atty. Haley, Wollenberg & Bader

RUTV Translators: K72AQ Delta, Utah, Millard County, c/o Dale Ashman, Box 6, Fillmore, Utah, K75AF Ely, Nev, White Pine Tv District No 1, c/o James Gottfredson Jr, Box 1230, Ely, Nev, K71AI Evanston, Wyo, Evanston Non-Piofit Tv Inc, c/o Harry O Connor, 242 12th St., Evanston; K70BD Fillmore, Utah Millard County, c/o Dale Ashman, Box 6 Fillmore; K81AB La Barge, Wyo, La Barge Community Tv Inc., c/o George D Eubank, La Baige, K78AE McGill Nev, White Pine Tv District No. 1, c/o James Gottfredson Jr, Box 1230, Ely, Nev, K74AQ Orangeville, Castle, Dale, Ferron & Huntington, all Utah, Emery County, c/o William Justeson, Orangeville; K82AE Rock Springs, Wyo, Translator Tv Broadcasting Co-op Inc, c/o John E Wendt, Box 912, Rock Springs

TOOELE, Tooele County (ch. 44)

VERNAL, Unitah County (ch. 3+)

VERMONT

BENNINGTON, Bennington County (ch. 69-)

BRATTLEBORO, Windham County (ch. 77+) WRLP (see Greenfield, Mass)

BURLINGTON, Chittenden County (ch. 3, *16+,

WCAX-TV (Sept 3, 1954) ch. 3, power—18 2 kw visual, 9 55kw aural, antenna height—2 730 feet above average terrain, 116 feet above ground

feet above average terrain, 116 feet above ground
Address 100 Market Sq. Phone. University 2-5761 TWX BURL 21
Licensee Mt. Mansfield Television Inc (original owner).
Ownership C. P. Hasbrook, 533%; S. T. Martin, 16.5% and others
Network CBS-TV (primarv)
Rep Weed, Radio Time Sales (Canada).
Highest hour late. \$450
Color facilities network
Executives C P. Hasbrook, chmn of bd
Stuart T Martin, pres, gen mgr & piogram mgr, John A. Dobson, sales mgr, A. S Rutter, film mgr. Charles S. Lewis, promotion mgr, John A Sullivan, news dir, James W. Tierney, chief engr
Washington atty Eliot C Lovett.
Radio affiliate WCAX

MONTPELIER, Washington County (ch. 57)

NEWPORT, Orleans County (ch. 46)

RUTLAND, Rutland County (ch. 49+)

ST. ALBANS, Franklin County (ch. 34-)

ST. JOHNSBURY, Caledonia County (ch. 30)

VIRGINIA

BLACKSBURG, Montgomery County (ch. *60+)

BRISTOL, Va. (Washington County)-BRISTOL, Tenn. (Sullivan County) (ch. 5+, 46-)

WCYB-TV (Bristol, Tenn.) (Aug 1956) ch 5, power—851 kw visual, 427 kw aural, antenna height—2,220 feet above average terrain, 1256 feet above ground Address P O Box 603, Bristol (Tenn), P O Box 1009, Bristol (Va) Phone North 9-4161. TWX Bristol, Va 91.

Licensee Appalachian Broadcasting Corp. (original owner).

Ownership. Robert H. Smith, 25%; J. Fey Rogers, 25%; Charles M. Gore, 16%%; Harry M. Daniel, 16%%, Frank DeFriece Jr., 16%%. Network. ABC-TV (secondary), NBC-TV

Network. ABC-TV (secondary), NBC-TV (primary).

Rep Headley-Reed
Color facilities network, local slides.
Highest hour rate \$350
Executives Robert H. Smith, pres & gen
mgr, film buyer, J Fey Rogers, vp & sales
mgr, Arthur A Countiss, prog dir; James G.
Evans, prod mgr, Walter Crockett, news dir,
R V Robinson, chief engr.
Washington atty. Fly, Shuebruk, Blume &
Gaguine

Gaguine Radio affiliate WCYB.

CHARLOTTESVILLE, Albemarle County (ch. *45+, 64+)

COVINGTON, Alleghany County (ch. 44+)

DANVILLE, Pittsylvania County (ch. 24-1)

DANVILLE, Pittsylvania County (ch. 24—)

WBTM-TV (not on air, suspended operation but has not turned in construction permit) ch. 24, power—22 4kw visual, antenna height—650 feet above average teriain, 273 feet above ground

Address 710 Grove St. Permittee Piedmont Broadcasting Corp. Ownership Louis N. Dibrell Jr., 13 17%, James Fuller Dibrell, 13 11%; Louise D. Ficklen, 655%, and under trusteeship, 656%; Mrs. Genevieve H. Ray and family, 12.1%; Landon R. Wyatt and family, 755%; Gardner Motor Co., and W. E. Gardner Ji., 11.51%, and others Washington atty John H. Midlen Radio affiliate WBTM.

EMPORIA, Greenville County (ch. 25+)

FARMVILLE, Prince Edward County (ch. 19)

FREDERICKSBURG, Spotsylvania County (ch. 47)

FRONT ROYAL, Warren County (ch. 39-)

HARRISONBURG, Rockingham County (ch. 3-,

WSVA-TV (Oct 19, 1953) ch 3; power—8 32 kw visual 4 17 kw auial; antenna height—2,130 feet above average terrain, 349 feet above ground

Address Rawley Pike Phone: 4-4431. TWX IRNBG-85.
Licensee Shenandoah Valley Broadcasting 51%, Hamilton Shea, 49% See Evening Stai Inc (acquired station June 29, 1956)
Ownership Washington Evening Star Co, Stations in "Group Ownership' See also Newspaper Ownership"

BRISTOL— JOHNSON CITY— KINGSPORT

Sales Hub for a \$ Billion-Plus Market Dominated by

WCYB-TV

The Tri-Cities sales complex is Tennessee's most active market area. Retail sales per household range from \$6,025 to \$9,434-\$2,400-\$5,800 above state average—swelled by dollars pouring into this sales center for a \$1.2 billion* income market.

Antenna 2,219 ft. above average surrounding terrain on 4,360 ft. mountain, low band channel (5) and an integrated antenna create a 37-county to viewing area sold only by WCYB-TV. Within this market, WCYB-TV delivers twice as many average quarter-hour "homes reached" . . . reaches 132,000 tv families, 59% more net weekly circulation than the only other competitive station (ARB, 3/60).

Get all the facts on this rich southern market served "on a platter" call HEADLEY-REED or . . .

WCYB-TV

Channel 5 Bristol, Va.-Tenn. NBC

*SRDS Consumer Market Data, July '60

Network. ABC-TV (secondary), CBS-TV (primary) NBC-TV (secondary)
Rep: H-R Television.
Color facilities network
Highest hour rate \$300
Executives Hamilton Shea, pres & gen mgr,
Warren L. Braun, asst gen mgr, Richard Johnson, coml mgr, Robert E Lee, prog dir & film buyer, N L Royster, merch & pub rel mgr,
Andy McCaskey, prom mgr; Wip Robinson III,
news dir, Honiel Quann, farm editor Bob McNeil, sports dir, Tom Jones, chief engr, Virginia Lindamood, women's dir
Washington atty Hogan & Hartson
Radio affiliate WSVA-AM-FM
WSVA-TV Translator: W70AC Paw Paw,

WSVA-TV Translator: W70AC Paw Paw, Levels, W Va, Panhandle Television Corp of West Virginia, c/o John H. Kesler. Paw Paw.

LEXINGTON, Rockbridge County (ch. 54)

LYNCHBURG, Campbell County (ch. 13, 16—)

1,110 feet above average terrain, 574 feet above ground
Address: 2320 Langhorne Rd Phone. Victor 5-1242 TWX 80.
Licensee Lynchburg Broadcasting Corp. (original owner)
Ownership: Philip P. Allen, 255%; C C. Allen, 267%; Louis H. Peterson, 215%; John P. Read Jr 42% and others. Mr. Peterson owns WNOR Norfolk and 50% of WTOV-TV Norfolk, Va.
Network ABC-TV (primary)
Rep Hollingbery.
Color facilities network.
Highest hour rate \$300.
Executives: Philip P. Allen, pres & gen mgr; John P. Read Jr., vp. sec & treas; Thomas L Turner, coml mgr; Warren H Uttal, prog dir, film buyer & prom mgr, Fran Russell, news dir, John T. Orth, chief engr
Washington atty: George O. Sutton.
Radio affiliate. WLVA.

MARION, Smyth County (ch. 50)

MARTINSVILLE, Henry County (ch. 35-)

NEWPORT NEWS (see NORFOLK-PORTSMOUTH-**NEWPORT NEWS)**

NORFOLK, Norfolk County-PORTSMOUTH, Norfolk County (ch. 27) NORFOLK-PORTSMOUTH-NEWPORT NEWS, Independent City (ch. 3+, 10+, 13-, 15, *21-, 33)

WACH-TV (Newport News) (not on air; suspended operation but has not turned in construction permit) ch 33, power—20 8 kw visual; antenna height—310 feet above average terrain 319 feet above ground.

Address: 114 24th St
Permittee: United Broadcasting Co of Eastern Viiginia Inc
Ownership See United Broadcasting Co stations in "Group Ownership."

Washington atty: Cohn & Marks
WAY-TV (Portsmouth) (Sept. 1, 1957) ch

WANY-TV (Portsmouth) (Sept 1, 1957) ch. 10, power—316 kw visual, 198 kw aural, antenna height—990 feet above average terrain, 1,026 feet above ground Address P. O. Box 889, Portsmouth. Phone Madison 7-2345 TWX 71

Licensee: Tidewater Teleradio (original owner)

Licensee: Tidewater Teleradio (original owner).

Ownership Henry Clav Hofheimer II, 6 8%; Hunter C. Phelan 11 4%, Carl J Burkland, 6 96% George T McLean, 10 7%, and others, (All shares of common Class B voting stock, including above are held in stock by 11 trustees, including above and 7 others).

Network NBC-TV (primary)
Color facilities: network, local film, local live, local slides
Highest hour rate: \$850
Video tape RCA (2).
Executives: J. Glen Taylor, pres & gen mgr, Edward J. Hennessy gen sales mgr Richard Fraser, prog dir & film buyer. Macey I Schaffer, prom, publ & merch dir, Andrew Jackson, chief engr
Washington atty Berge, Fox & Arent.
Radio affiliate WAVY
WTAR-TV (April 2, 1950) ch 3, power—

WTAR-TV (April 2, 1950) ch 3, power—
100 kw visual, 50 kw aural, antenna height—
980 feet above average terrain, 1,029 feet above

ground
Address 720 Boush St. zone 10, Norfolk
Phone Madison 5-6711 TWX NF-91
Licensee WTAR Radio-Tv Corp (original (original

Licensee WTAR Radio-IV Corp (original owner)
Ownership Norfolk-Portsmouth Newspapers Inc (Norfolk Virginia-Pilot and Ledger-Dispatch & Star) 100% Also see "Newspaper Ownership"
Network CBS-TV (pilmary).
Rep Petry.
Color facilities network, local film, local slides

Color facilities network, local nim, local slides
Highest hour rate \$875.
Video tape Ampex (2)
Executives Robert M Lambe, pres & gen mgr; Campbell Arnoux, chmn of board; John C. Pefier, operations vp; Harold Soldinger, prog dir & film buyer; Karl R Nelson, nati sales mgr; James W Evans, prom mgr; Gil McLeod, news dir, Richard L Lindell, chief engr.

Washington atty: Eliot C. Lovett.
Radio affiliate WTAR.

WVEC-TV (Sept 15, 1953) ch 13, power—
316 kw visual 158 kw aural, antenna height—

feet above average terrain, 4399 feet

410 feet above average terrain, 439 9 feet above ground.

Address 110 Third St., Norfolk Phone Madison 7-7605 TWX Hampton 165
Licensee Peninsula Broadcasting Corp (original owner)
Ownership Thomas P. Chisman, 22.5%; J. W. W. Chisman, 22.5%, Louis H. Peterson, 10%; Virginian Television Corp, 10% Mr. Peterson owns WNOR Norfolk, Va, and 21.5% of WLVA-AM-FM-TV Lynchburg, Va Virginian Television Corp, noe of three applicants for ch. 13 which merged to secure grant, is composed of local businessmen, including principals of WBOF Virginia Beach, Va, and WRNB New Bern, N. C.

Network ABC-TV (primary)
Color facilities network
Rep Katz
Highest hour rate \$750
Video tape Ampex
Executives Thomas P Chisman, pres, gen mgr & film buyer, James E Swafford, vp Harrol A Brauer Jr, vp-sales, Lawience W Kliewer, vp-operations; William C King Jr, vp-cngineering; Chailes L Coker Jr, comi mgr, Harry Doggette, prog mgr. Beverly W Avery, prom mgr, Russ Porterfield, news dir Washington atty Cohn & Marks. Radio affiliate. WVEC.

NORTON, Wise County (ch. 52+)

NORTON, Wise County (ch. 52+)

PETERSBURG, Dinwiddie County (ch. 8, 41)

PETERSBURG, Dinwiddie County (ch. 8, 41)

WXEX.TV (Richmond) (Aug 15, 1955) ch
8, power—316 kw visual, 158 kw aural; antenna height—940 feet above average terrain,
971 feet above ground
Address (business offices) 124 W Tabb St,
Petersburg; 6200 W Broad St, Richmond,
Phone: Atlantic 8-2835 (Richmond); Regent
3-7876 (Petersburg) TWX 321

Licensee: Petersburg Television Corp (original owner)
Ownership See Thomas G. Tinsley Jr. Stations in "Group Ownership"
Network NBC-TV (primary)
Reps Select Stations Reps (New York, New
England, Philadelphia, Baltimore, Washington), Daren F McGavren Co. (Los Angeles,
Chicago, San Francisco); Ayers (South)
Color facilities. network, local film, local
slides
Highest hour rate \$750

slides
Highest hour rate \$750.
Video tape Ampex
Executives. Thomas G Tinsley Ji, pres;
Irvin G. Abeloff, vp, managing dir & natl sales
mgr; John Q. Quigley, operations mgr; Lawrence Slon, local sales mgr; Robert I, Grossman, prog mgr; Louis Williams, sales prom
mgr, Vernon Winn, film dir; Don Ross, news
editor, George W McGuigan, chief engr
Washington atty. Berge, Fox & Arent.
Radio affiliate: WLEE Richmond.

PORTSMOUTH (see NORFOLK-PORTSMOUTH and also see NORFOLK-PORTSMOUTH-NEWPORT

PULASKI, Pulaski County (ch. 37)

RICHMOND, Henrico County (ch. 6+, 12-, *23,

ground
Address P. O Box 2370. Phone. Belmont
3-5461 TWX 338
Licensee Richmond Television Corp (original owner)

Licensee: Richmond Television Corp (original owner)
Ownership: Larus & Bros Co, 60%, Neighborhood Theatre Inc, 1657% and more than 60 others, Larus & Bros. Co. is licensee of WRVA-AM-FM
Network: ABC-TV (primary)
Rep Harrington, Righter & Parsons Color facilities network
Highest hour rate \$700.
Video tape Ampex (2)
Executives C T. Lucy, pres, Barron Howard, gen mgr, James D Clark Jr., coml mgr, Samuel S Carey, piog dir & film buyer; John L. Stone Jr, prom mgr, Charles Shull, news dir, Sanford Terry, chief engr
Washington atty: Fisher, Wayland, Duvall & Southmayd
WTVR (April 22, 1948) ch 6, power—100 kw

WTVR (April 22, 1948) ch 6, power—100 kw visual, 50 kw aural, antenna height—840 feet above average terrain, 844 feet above ground Address P. O Box 5229. Phone Elgin 5-8611 TWX RH 87 Licensee Havens & Martin Inc. (original

vner) Ownership Wilbur M Havens, 100%. Network CBS-TV (primary). Rep Blair-Tv Assoc Color facilities network, local film, local

WXEX-TV (see Petersburg).

ROANOKE, Roanoke County (ch. 7-, 10, 27+,

WDBJ-TV (Oct 3, 1955) ch. 7; power—316 w visual, 158 kw aural; antenna height—



in the NORFOLK PORTSMOUTH **NEWPORT NEWS** HAMPTON Market



THIS MEANS

WYECaTV

Look at these random % of audience

77 SUNSET STRIP **Q** 59,4% STATION "A" 28.0% STATION "B" 12.6%

SHOCK THEATRE (LOCAL) 50,5% STATION "A" 23.7% STATION "B" 25.8%

MAVERICK STATION "A" 30.9%

a 50.2% **STATION "B" 18.9%**

3 STOOGES **STATION "A" 21.9%**

(LOCAL) 49.6% STATION "B" 28.5%

HAWAIIAN EYE STATION "A" 26.0%

Q 41.2% STATION "B"- 32.8 %

BOURBON ST. BEAT @ 53.0% STATION "A" 17.7% STATION "B" 29.1 %

CHEYENNE **STATION "A" 32.2%**

A 37.9% STATION "B" 29.8%

WYATT EARP STATION "A" 34.7%

a 37.1% STATION "B" 28.4%

BLACK SADDLE STATION "A" 28.2% Source ARB March '60

EXECUTE 51.6% STATION "B" 20.0%

Adjacencies do open up occasionally

Represented by THE KATZ AGENCY

1960 BROADCASTING YEARBOOK . PAGE A-99

TV Stations CONTINUED

VIRGINIA CONTINUED

2,000 feet above average terrain, 146 feet above

Address: P. O. Box 150, Phone: Diamond 3-8031. TWX RV 18.
Licensee: Times-World Corp. (original own-

Licensee: Times-world Colp. (Argumer).

Ownership: Owned 100% by family of the late Junius Parker Fishburn. First National Exchange Bank of Roanoke holds most of stock in trust for beneficial owners. Licensee publishes Roanoke Times and World News. Also see "Newspaper Ownership"

Network: CBS-TV (primary).

Rep: Peters, Griffin, Woodward Color facilities: network, local film, local slides.

slides.

Highest hour rate: \$700.
Video tape: Ampex
Executives: M. W. Armistead III, pres; Ray
P. Jordan, vp for broadcasting; John W. Harkrader, vp for tv & gen mgr; Blake H. Brown,
coml mgr; Paul E. Reynolds, prog dir & film
buyer; Charles A. Ballou, prog mgr; Benton
B. Boggs Jr., prom mgr; Donald F. Murray,
news dir; J. E. Newman, chief engr; Frank C.
Martin Jr., merch & sales prom mgr.
Washington atty: Adams & Thompson.
Radio affiliate: WDBJ-AM-FM.

Radio amiliate: WDBJ-AM-FM.

WSLS-TV (Dec. 11, 1952) ch. 10; power—
316 kw visual, 158 kw aural; antenna height—
1,970 feet above average terrain, 174 feet above ground.
Address. P. O. Box 2161. Phone: Diamond 4-9226. TWX RV 25
Licensee. Shenandoah Life Stations Inc. (original owner).
Ownership Shenandoah Life Insurance Company. 100%.

Ownership Shenandoah Life Insurance Company, 100%.
Network: ABC-TV (secondary), NBC-TV (primary).
Rep: Blair Tv Assoc.
Color facilities: network, local film, local live, local slides.
Highest hour rate \$725.
Video tape: Ampex.
Executives: James H. Moore, pres; Horace Fitzpatrick, vp, mgr; A. S. Trevilian Jr., coml mgr; Melvin Linkous, prog dir; Charles R. Garrison, sales prom & merchandising; Joe Moffat, news dir; J. P. Briggs, asst mgr for engineering.
Washington atty: Eliot Lovett.
Radio affiliate: WSLS-AM-FM.

SOUTH BOSTON, Halifax County (ch. 14+)

Among Major Southern TV Markets . .

BRISTOL JOHNSON CITY **KINGSPORT**

is served "on a platter"

A Tri-City Sales Complex . . . Hub of a 37-county tv market encompassing:

- Population—1,257,100
- Income—\$1,209,699,000
- Sales—\$850,594,000

SRDS Consumer Market Data, July '60

WCYB-TV Offers

Twice as many average quarter-hour "homes reached" . . . 59% more net "homes reached" . . . 59% more net weekly circulation (ARB, 3/60) than the other competing station. See our Ad under Bristol, Va.-Tenn., and compare

NBC

WCYB-TV

Channel 5 Bristol, Va.-Tenn.

Represented by: Headley-Reed

INTERESTED IN BUYING OR SELLING ONE OF THE 24 FM - 98 AM

STATIONS* OPERATING IN

VIRGINIA

CONTACT THE NEAREST OFFICE OF-HAMILTON-LANDIS

& Associates, Inc.—Nationwide Brokers THE NEAREST OFFICE TO VIRGINIA IS-1737 De Sales St., N.W., Washington, D. C. EX 3-3456

*As of August 1, 1960

STAUNTON, Augusta County (ch. 36) WAYNESBORO, Augusta County (ch. 42) WILLIAMSBURG, James City County (ch. 17) WINCHESTER, Frederick County (ch. 28+)

WASHINGTON

*Non-commercial, educational.

ABERDEEN, Grays Harbor County (ch. 58) ANACORTES, Skagit County (ch. 34)

BELLINGHAM, Whatcom County (ch. 12+, 18+,

KVOS-TV (June 3, 1953) ch. 12; power—214 kw visual, 112 kw aural; antenna height—2,370 feet above average terrain, 141 feet above

2,370 feet above average terrain, 141 feet above ground.

Address: 1151 Ellis St. Phone: Regent 3-4566 TWX BX 71
Licensee: KVOS Inc. (original owner).
Ownership: Rogan Jones and wife, 85 1%; David Mintz, 10%; Ernest E. Harper, 4%. For Mr. Jones' other holdings see International Good Music Stations in "Group Ownership." Network: CBS-TV (secondary)
Rep: Stovin-Byles Ltd. (Canada); Forjoe (US)
Highest hour rate: \$725
Executives: Rogan Jones, pres, Dave Mintz, exec vp; Fred Elsethagen, comi mgr; R. H. Anderson, operations dir & film buyer; Marian Boylan, prom mgr; William Hoyt, news dir; John Price, chief engr.

Washington atty: Haley, Wallenberg & Bader

Bader Radio affiliate: KVOS & KGMI-FM.

BREMERTON, Kitsap County (ch. 44, 50)

CENTRALIA, Lewis County (ch. 17) CLARKSTON, Asotin County (ch. 34+, 40+)

ELLENSBURG, Kittitas County (ch. 49, *65)

EPHRATA, Grant County (ch. 16-, 43)

**RBAS-TV* (Feb 15, 1957) ch 16; power—14.2 kw visual, antenna height—630 feet above average terrain, 300 feet above ground. Address: P O Box 306, Moses Lake, Wash. Phone Rockwell 5-7843

Licensee Cascade Bestg Co (original owner)

Licensee Cascade Bestg Co (original ownership: See Cascade Broadcasting Co. Stations in "Group Ownership."
Network: CBS-TV (primary), NBC-TV (secondary).
Rep. Young
Color facilities: network, local film, local live, local slides.
Highest hour rate: \$125.
Executives: Thomas C Bostic, pres; Jack Reber, gen mgr; James Schroeder, station mgr; James Nolan, prog dir; James McMahan, news dir; Frances King, traffic mgr; Howard Hammond, chief engr.
Washington atty: Prince, Taylor & Crampton

EVERETT, Snohomish County (ch. 22-, 28-)

GRAND COULEE, Grant County (ch. 37)

HOQUIAM, Grays Harbor County (ch. 52)

KELSO, Cowlitz County (ch. 39)

KENNEWICK, Benton County (ch. 31)

KENNEWICK-RICHLAND, Benton County-PAS-CO, Franklin County (ch. *41)

LAKEWOOD CENTER (see TACOMA)

LONGVIEW, Cowlitz County (ch. 33)

MOSES LAKE, Grant County (ch. 61)

OKANOGAN (see OMAK)

OLYMPIA, Thurston County (ch. 60)

OMAK, Okanogan County-OKANOGAN, Okanogan County (ch. *35—)

PASCO, Franklin County (also see KENNEWICK-RICHLAND-PASCO) (ch. 19—)

KEPR-TV (Dec. 28, 1954) ch 19, power—97.7kw visual; antenna height—1,250 feet above average terrain, 351 feet above ground.
Address: P. O. Box 702, Yakima. Phone: Glencourt 2-9111 (Yakima).
Licensee: Cascade Broadcasting Co. Ownership. See Cascade Broadcasting Co. stations in "Group Ownership."
Network: CBS-TV (primary); NBC-TV (secdary).

Network. Color of the color of

PORT ANGELES, Clallam County (ch. 16+) PULLMAN, Whitman County (ch. *10-, 24)

RICHLAND, Benton County (also see KENNE-WICK-RICHLAND-PASCO) (ch. 25)

SEATTLE, King County (ch. 4, 5+, 7, *9, 20,

*KCTS-TV (Dec. 7, 1954) ch. 9; power—28.8 kw visual, 17.4 kw aural, antenna height—470 feet above average terrain, 293 feet above

ground.
Address U. of Washington, zone 5. Phone Lakeview 4-6000
Licensee U of Washington (original owner).
Video tape: Ampex
Executives' Loren B. Stone, gen mgr; Gordon Tuell, prod mgr; Kenneth Yeend, prog dir, Norman Jensen, school prog dir; George Mally, college prog dir; John L. Boor, chief engr, Nick Foster, trans engr
Radio affiliate. KUOW-FM.

*KCTS-TV Translator — K79AG Skagit County, Wash, Burlington-Edison School Dist.

KING-TV (Nov. 25, 1948) ch. 5; power—100 kw visual, 50 kw aural; antenna height—820 feet above average terrain, 570 feet above

ground.
Address: 320 Aurora, zone 9. Phone Mutual 2-3555. TWX SE 458
Licensee: King Broadcasting Co (acquired station August 1949)
Ownership: See King Broadcasting Co Stations in "Group Ownership."
Network: NBC-TV (primary).
Rep: Blair-Tv.
Color facilities: network, local film, local slides
Highest hour rate: *1.800

slides
Highest hour rate: \$1,200.
Video tape: Ampex.
Executives: Mrs. A Scott Bullitt, pres & gen
mgr; Henry B. Owen, exec vp & vp, business
div; Stimson Bullitt, vp & sec; Otto P Brandt,
vp, broadcast div & station mgr; James L
Middlebrooks, engineering planning dir, Gloria
Chandler, public service dir; James D. Neidigh
Jr., sales mgr; Lee Schulman, prog dir & film
buyer; Robert F. Prins, prog operations mgr,
Kit Spier, prog prod mgr; Charles Herring,
news dir; Robert Schulman, special features
dir; Eric Bremner, prom & publicity mgr; G
William Parker, merchandising mgr; Robert
Ferguson, chief engr.
Washington atty Haley, Wollenberg &
Baden effects, MINC AM EM

Bader Radio affiliate: KING-AM-FM

KIRO-TV (Feb. 8, 1958) ch. 7; power—316 kw visual, 158 kw aural; antenna height—620 feet above average terrain, 588 7 feet above

kw visual, 158 kw aural; antenna height—620 feet above average terrain, 588 7 feet above ground.

Address: 1530 Queen Anne Ave., zone 9. Phone Alder 3-9800.

Licensee: Queen City Broadcasting Co. (original owner).

Ownership: Saul Haas, 63.3%; Nancy Lear Thompson, 51%, Ruth Cooper Lear trust, 43%; Senator Warren G Magnuson (D-Wash.), 39% and more than 40 others
Network: CBS-TV (primary).

Rep: Peters, Griffin, Woodward.

Highest hour rate: \$1,200.

Video tape Ampex (2).

Executives: Saul Haas, pres & gen mgr; Lincoln W Miller, exec vp, Charles Hill, asst to pres; Robert Gordon, prog dir; William Exline, gen sales mgr, Charles Morris, engineering dir; Donald Brice, news dir; Jack Sullivan, prom mgr

Washington atty: Arnold, Fortas & Porter Radio affiliate KIRO-AM-FM.

ROMO-TV (Dec. 10, 1953) ch. 4; power—

KOMO-TV (Dec 10, 1953) ch 4; power— 00 kw visual, 50 kw aural; antenna height— 10 feet above average terrain, 550 feet above

810 feet above average terrain, 550 feet above ground.
Address: 100 4th Ave N, zone 9 Phone:
Main 4-6000. TWX SE-751
Licensee: Fisher's Television Co. (acquired station Feb 1, 1955).
Ownership: Fisher's Blend Station, Inc. 100%.
Network: ABC-TV (primary).
Rep' Katz
Color facilities: network, local film, local live, local slides.
Highest hour rate \$1,200
Video tape: Ampex.
Executives: O. D. Fisher, pres: W W. Warren, exec vp & gen mgr; Bill Hubbach, coml mgr, Dave Crockett, prog mgr & film buyer, Tom Rogstad, prog dir, Margaret Frey Hagerty, audience prom mgr, Edna Hanna, sales prom mgr; Herb Robinson, news dir, Cliff Miller, chief engr.
Washington atty. Fisher, Wayland, Duvall & Southmayd.
Radio affiliate: KOMO.
KOMO-TY Translator — K76AO Cowiche-

KOMO-TV Translator - K76AO Cowiche-

Natches Height area, Wash., Yakıma Wireless Tv Community Assn. Inc.

KTNT-TV (see Tacoma)

SPOKANE, Spokane County (ch. 2-, 4-, 6-, *7+)

**7+)

KHQ-TV (Dec 20, 1952) ch 6, power—100 kw visual, 50 kw aural, antenna height—940 feet above average terrain, 826 feet above ground (CP for power—871 kw visual, antenna height—2,150 feet above average terrain, 904 feet above ground.)

Address 700 Radio Central Bidg., zone 4. Phone Madison 4-5131. TWX SP 197.

Licensee. KHQ Inc (original owner) Ownership Siokane Chronicle Co. (Spokane Chronicle) 100% Spokane Chronicle Co. is owned by W H Cowles family. Also see "Newspaper Ownership."

Network NBC-TV (primary).

Reps. Katz, Art Moore & Assoc.

Color facilities: network, local film, local live, local slides

Highest hour rate \$625.

Video tape RCA

Executives Richard O Dunning, pres & gen mgr; J Birney Blair, coml mgr John Fahey, prog dir & film buyer, Irving Smith, prom mgr; Patrick J. Cullen, news dir, Dee Waymire, chief engr

Washington atty Kirkland, Ellis, Hodson, Chaffetz & Masters

Radio affiliate KHQ-AM-FM.

**KHQ-TV Translators—K81AA Benton & West Richland, Wash, Benton County Tv Assn.

KREM-TV (Oct. 31, 1954) ch 2, power—100kw visual, 50kw aural, antenna height—840 feet above average terrain, 747 feet above ground

ground
Address: 4103 S. Regal St., zone 34. Phone:
Keystone 4-0466 TWX SPO 8
Licensee KREM Broadcasting Co (acquired station Dec. 19 1957)
Ownership See King Broadcasting Co Stations in "Group Ownership"
Network: ABC-TV (primary)
Rep Petry.
Highest hour rate \$675
Video tape Ampex
Color facilities network, local film, local slides

Executives Mrs A Scott Bullitt, pres, Robert H Temple, gen mgr, Peter Lyman, local sales mgr, Ted Richeson, natl sales mgr, Richard Hoover, news dir; Edward P. Antosyn, chief engr.

Washington atty: Haley, Wollenberg &

Radio affiliate KREM-AM-FM

Radio affiliate KREM-AM-FM

KREM-TV Translators—K72AL Grangeville, Cottonwood, Craigmont and Nez Perce Idaho, Central Idaho Tv Inc., c/o Fred Jessup, Grangeville K80AK La Grande, Ore, Grande Ronde Tv Assn, c/o Harlow Speckhart, Rt. 1, Box 317 La Grande, K70BA Lewiston, Idaho, Orchards Community Tv Assn, 3204½ Fifth St., Lewiston; K72AI Libby, Mont, Libby Video Club, c/o Edward Peck, Libby, K70AM Manson & Chelan, Wash, Manson Community Tv Oo, c/o F. O Smith, Box 63, Manson, K73AP Quincy, Wash, Quincv Vallev Tv Inc., c/o R W Gibson, Box 1497; K81AF Enterprise, Ore, Wallowa Valley Tv Assn Inc., c/o Wayne McFetridge, Enterprise, Ore

KKLY-TV (Feb. 22, 1953) ch. 4; power—48 kw visual, antenna height—3,060 feet above average terrain, 153 feet above ground Address 315 W. Sprague, zone 4. Phone: Madison 4-4291. TWX SP 187.

Licensee KELP Television Corp. (acquired station Aug 18, 1959)

Ownership See Harris-Alexander Stations in "Group Ownership"

Network: CBS-TV (primary).

Rep H-R Television
Color facilities; network
Highest hour rate \$800.

Video tape, RCA
Executives: Norman Alexander, pres; James R. Agostino, gen mgr, Robert V. Weitze, coml mgr; Terry Mason, film buyer & prog dir; Jack Lantry, prom mgr; Rick Meyers, news dir; David Green, chief engr.

Washington atty: Wheeler & Wheeler.
Radio affiliate KXLY-AM-FM

KKLY-TV Translators — K77AN Columbia Falls, Mont., Tea Kettle Tv Assn. Inc., Box 210. K75AF La Clande Ore Carade Ronde

Radio affiliate KXLY-AM-FM

KXLY-TV Translators — K77AN Columbia Falls, Mont., Tea Kettle Tv Assn. Inc., Box 618; K76AE La Giande Ore, Grande Ronde Tv Assn. c/o Harlow Speckhart, Rt. 1, Box 317, La Grande; K78BA Libby, Ore, Libby Video Club, c/o Edward Peck, Libby, Ore; K75AA Manson & Chelan, Wash., Manson Community Tv Co, c/o F. O. Smith, Box 63, Manson; K77AP (rural area near Pendleton, Ore) Umatilla Rural Tv Inc., 107 SE First St, Pendleton; K77AO Quincy, Wash., Quincy Valley Tv Inc., c/o R. W. Gibson, Box 1497;

K79AK Milton-Freewater Ore, Citizens Tv Inc, c/o R. D. Kolberg, Rt. 1, Box 130-A

TACOMA, Pierce County (ch. 11+, 13-, *56, 62)

**TACOMA, Pierce County (ch. 11+, 13-, *56, 62)

**RPEC-TV (April 28, 1960) ch 56, power—
20 9 kw visual, antenna height—210 feet above
average terrain, 200 feet above ground
Address. 5214 Steilacoom Blvd., zone 99
Phone: Juniper 8-5261.

Licensee. Clover Park School District, No.
400 (original owner)
Executives. T. Olai Hageness, supt of
schools; J. Albert Brevik, prog dir & film
buyer; Fred V. Miner, tech dir; Cloise Turner,
chief engr.

Washington atty Krieger & Jorgensen.
Radio affiliate. KCPS (FM).

**RTNT-TV (March 1, 1953) ch. 11: power—

KTNT-TV (March 1, 1953) ch. 11; power—316kw visual, 158kw aural, antenna height—800 feet above average terrain, 580 feet above

ground
Address' S 11th & Grant Sts, zone 5, Tacoma Phone: Fulton 3-2561 (Tacoma), Mutual 2-0550 (Seattle) TWX TA 010 (Tacoma), 426 X (Seattle)
Licensee: Tribune Pub Co (original owner).
Ownership: Frank S Baker, 576%, with remaining stock owned by Baker family and others Family also publishes Tacoma News-Tribune and Eugene (Ore) Register Guard (KERG Eugene). Also see "Newspaper Ownership"

(KERG Eugene, ership"
Network CBS-TV
Rep. Weed, H S Jacobson (Portland).
Highest hour rate \$625
Video tape Ampex
Executives Frank S Baker, pres, Max H
Bice, gen mgr, Herchel Cary, coml mgr, Dell
Spencer, program dir, Ross Swift, promotion
mgr; William Fox, news dir, Dick F Engh,

Washington atty Dow Lohres & Albertson Radio affiliate KTNT-AM-FM

INTERESTED IN BUYING OR SELLING ONE OF THE 15 TV 22 FM 82 AM STATIONS* OPERATING IN

WASHINGTON

CONTACT THE NEAREST OFFICE OF-HAMILTON-LANDIS

& Associates, Inc.—Nationwide Brokers

THE NEAREST OFFICE TO WASHINGTON

III Sutter St., San Francisco-EXbrook 2-5671 *As of August 1, 1960

KTVW (Aug 2, 1953) ch 13, power—100kw visual, 50kw aural, antenna height—780 feet above average terrain, 533 feet above ground Address 5514 N 35th St. Phone Skyline 2-3544.

2-3544.
Licensee J Elroy McCaw (acquired station Sept 15 1954)
Ownership See J Elroy McCaw Stations in "Group Ownership"
Rep Devney-O'Connell
Highest hour rate \$425
Executives J Elroy McCaw, pres; James Ilawkins, gen mgr. John Jarstad, prog dir Ken Williams, chief engr

*KTPS (Target date Sept 1961) ch 62 power—21.4 kw visual; antenna height—420 feet above average terrain, 351 feet above ground Address: 1101 S. Yakima Ave, zone 5. Phone: Broadway 2-9367.

Licensee Tacoma Public Schools (original owner)

owner).
Radio affiliate KTOY-FM

VANCOUVER, Clark County (Portland, Ore., chari-

WALLA WALLA, Walla Walla County (ch. 22, 44-, *50)

KNBS (1960) ch 22, power—273 kw visual, antenna height—1,330 feet above average terrain, 153 feet above ground
Address P O Box 522. Phone Jackson 5-8500.

Permittee: Northwest Broadcasting System Inc (original owner).

Ownership Warien L Gray, 32%; William F. Barclay, Sara W. Holton and Edith L Wellington, each 20%; William R. Wallace, 8%

Executives Warren L Gray, pres, Chuck Connor, exec vp; Lyle Bond, vp, Don Harris, sales mgr; William Barclay, chief engr.

WENATCHEE, Chelan County (ch. *45, 55, 67)

YAKIMA, Yakima County (ch. 23+, 29+, *47)

KIMA-TV (July 19, 1953) ch 29; power— 105 kw visual, 525 kw aural, antenna height— 970 feet above average teriain, 166 feet above

ground.
Address. P O Box 702. Phone: Glencourt 2-9111 TWX YA-39
Licensee: Cascade Broadcasting Co (original owner).
Ownership. See Cascade Broadcasting Co. Stations in "Group Ownership"
Network CBS-TV (primary), NBC-TV (primary).

Rep Young Television
Color facilities network.
Highest hour rate. \$600
Executives Thomas C Bostic, pres, John H.
Reber, gen mgr, William F. Grogan, vp. tv
sales, James W. Nolan, vp. tv programs, Robert H Dolph, mgr, national and regional
sales, Robert H Horn, prom mgr, James L
Thomas, news dir, M E Burrill, chief engr.
Washington atty Prince, Taylor & Crampton.
Radio affiliate KIMA

Washington atty Prince, Taylor & Crampton. Radio affiliate KIMA

KIMA-TV Translator—K71AA Ellensburg, Wash, Kittitas Valley Tv Assn. Inc., c/o W. S. Vickerman, 208 S. Ruby St., Ellensburg.

KNDO-TV (Oct. 15, 1960) ch 23, power—19 9 kw visual; antenna height—9576 feet above average terrain, 147 8 feet above ground. Address: P. O. Box 466. Phone: Chestnut 8-2300. TWX YA-35.

Licensee: Yakima Valley Television Co. (original owner).
Ownership: Ralph Tronsrud, 100%.
Network: ABC-TV (primary).
Rep. Weed Television.
Color facilities: network.
Highest hour rate \$300.
Executives Ralph Tronsrud, owner; Hugh Davis, gen mgr, Gene Adams, coml mgr, Leo Lyon, prog dir & film buyer; Leonard Arkinstall, prom mgr; Ed Morrissey, news dir; Warren Brown, chief engr.
Washington atty Haley, Wollenberg & Bader.

WEST VIRGINIA

*Non-commercial educational

BECKLEY, Raleigh County (ch. 4, 21, 66) WOAY-TV (See Oak Hill, W. Va, listing).

BLUEFIELD, Mercer County (ch. 6-, 41+)

BLUEFIELD, Mercer County (ch. 6—, 41+)

WHIS-TV (July 31, 1955) ch. 6; power—50
kw visual, 28 8 kw aural, antenna height—
1,220 feet above average terrain, 185 feet above
ground
Address P O Box 980. Phone Davenport
7-7115 TWX Bluefield 30
Licensee: Daily Telegraph Printing Co.
(original owner)
Ownership High I. Shott Jr, 33 27%; Mrs.
Lillian S. Brandt, 32 93%, estate of Jim H.
Shott, 33 10% Licensee publishes Bluefield
Telegraph and Sunset News Also see "Newspaper Ownership."
Network ABC-TV (secondary), NBC-TV
(primary)
Rep Select (New York, Philadelphia, Baltimore, Washington); Weed (Midwest and West
Coast); Clarke Brown (South).
Color facilities: network.
Highest hour rate \$300
Executives Hugh I. Shott Jr, pres & gen
mgr; John Shott, station & coml mgr, O. C.
Young, prog dir; Janie Marie Lambert, prom
mgr, Tiny Thompson, news dir; Kenneth Dick,
chief engr
Washington atty: Dow, Lohnes & Albertson.
Radio affiliate WHIS

CHARLESTON, Kanawha County (ch. 8+, *43+,

CHARLESTON, Kanawha County (ch. 8+, *43+.

WCHS-TV (Aug 15, 1954) ch 8; power—
158 kw visual, 93 kw aural; antenna height—
1,240 feet above average terrain, 999 feet above
ground
Address 1111 Virginia St E, zone 24 Phone
Dickens 2-8131 TWX Ch 90
Licensee WCIIS-TV Inc (original owner)
Ownership Tiernev Co., 100% Tiernev also
owns WPLH Tuntington, W. Va Sale to
Rollins Broadcasting Co pending FCC appioval

owns WPLH Tuntington, W. Va Saie to Rollins Broadcasting Co pending FCC approval

Network ABC-TV (primary)
Rep Peters, Griffin, Woodward
Highest hour rate \$750
Color facilities network
Executives Hawthorne D Battle, pres John
T Gelder Jr. vp & gen mgi; Claude Wheeler, comi mgr, Douglas Martin, prog dir, Philip Smith, film buyer; George Washington, prom mgr, Niel Boggs, news dir; William Dixon, cliief engr
Washington atty: Dow, Lohnes & Albertson.
Radio affiliate: WCHS

WKNA-TV (originally wert on air Sept. 17, 1953, suspended operation but has not turned in construction permit) ch. 49, power—225 kw visual; antenna height—390 feet above average terrain, 337 feet above ground.

Address P. O Box 1452, Beckley, W Va. Phone Clifford 3-7311.

Licensee: Joe L. Smith Jr. Inc. (original owner)
Ownership Joe L Smith Jr., 67 11%; Hulett

owner)
Ownership Joe L Smith Jr., 6711%; Hulett
C. Smith, 188%; Joe L. Smith and Christine
C Smith, each 690% Licensee also owns
WJLS and WBKW (FM) Beckley, W Va.
Washington atty: Pierson, Ball & Dowd
Radio affiliate WKNA-FM.

CLARKSBURG, Harrison County (ch. 12+, 69-)

WBOY-TV (Nov. 17, 1957) ch. 12; power— 120 kw visual, 66.1 kw aural; antenna height— 860 feet above average terrain, 593 feet above ground.

ground.
Address: 912 W. Pike St. Phone: Main 4-7573. TWX CB 8221.
Licensee: WSTV Inc (original owner).
Ownership See Friendly Group Stations in "Group Ownership"
Network: ABC-TV (secondary), CBS-TV (secondary), NBC-TV (secondary).
Rep. Headley-Reed Color facilities: network, Highest hour rate: \$250.

1960 BROADCASTING YEARBOOK . PAGE A-101

TV Stations CONTINUED

WEST VIRGINIA CONTINUED

Executives Jack N. Berkman, pres; John J. Laux, exec vp; Roger Garrett, gen mgr & film buyer; Bob Connelly, coml mgr; Bob Toothman, prog dir; Pete Lyman, prom mgr & news dir; Harry Brown, chief engr Washington atty: Kirkland, Ellis, Hodson, Chaffetz & Masters.
Radio affiliate. WBOY.

ELKINS, Randolph County (ch. 40+)



FAIRMONT, Marion County (ch. 35)

FAIRMONT, Marion County (ch. 35)

WJPB-TV (Weston) (May 15, 1960) ch. 5;
power—100 kw visual, 50 kw aural; antenna
height—880 feet above average terrain, 513
feet above ground.
Address 400 Quincy St. Phone: Fairmont
8000 TWX 315
Licensee WJPB-TV Inc (original owner).
Ownership. J. Patrick Beacom, 50%; Thomas
P. Johnson, 47.5%; George W. Eby, 2.5% Mr.
Beacom also owns WVVW Grafton, W. Va.
Also see "Newspaper Ownership."
Network: ABC-TV (primary), CBS-TV (secondary).

Network: ABC-TV (primary), CBS-TV (secondary).

Rep' Gill-Perna.
Color facilities: network.
Highest hour rate: \$225.
Executives: J. Patrick Beacom, pres & gen mgr; Charles E Arnett, coml mgr, Jay Randolph, prog dir; Thomas Mitchell, film buyer; Numa Fabre, prom mgr; James Manos, news dir, Joseph Strelauski, chief engr.
Washington atty: McKenna & Wilkinson, Radio affiliate: WVVW.

HINTON, Summers County (ch. 31)

HUNTINGTON, Cabell County (ch. 3+, 13+,

WHTN-TV (Oct. 2, 1955) ch. 13; power—316 kw visual, 200 kw aural; antenna height—1,000 feet above average teriain, 844 feet above

1,000 feet above average teriain, 844 feet above ground
Address. 625 Fourth Ave., Huntington 8,
W. Va Phone: Jackson 5-7661, Huntington; Dickens 4-3501, Charleston. TWX Huntington 73.

Licensee: Cowles Broadcasting Co. (acquired station Aug 1, 1956).
Ownership: See Cowles Stations in "Group Ownership." Also see "Newspaper Ownership." Network CBS-TV (primary)
Rep Blair Tv Assoc
Color facilities network
Highest hour rate: \$1,000
Video tape Ampex
Executives Luther L. Hill, pres; Robert R.
Tincher, vp & gen mgr; George A. Miller Jr, local sales mgr, O W. Myers, natl sales mgr; Norman L Bacon, prog mgr & film buyer, Ned Ryan, audience prom mgr; David H. Marcum, merch mgr; Arthur J Smith, managing dir, news & public affairs; Charles A. Prohaska, technical dir
Washington atty: Segal & Marmet.

WSAZ-TV (Nov. 15, 1949) ch 3; power—
46 8 kw visual 234 kw visual 234 autenne hearts.

technical dir

Washington atty: Segal & Marmet.

WSAZ-TV (Nov. 15, 1949) ch 3; power—
46 8 kw visual, 23.4 kw aural; antenna height—
1,260 feet above average terrain, 1,069 feet
above ground

Address: 201 9th St., Huntington; 210 Dickinson St., Charleston. Phone: Jackson 9-4127
(Huntington); Dickens 4-3521 (Charleston).

TWX HT 40

Licensee: WSAZ Inc. (original owner).
Ownership: Huntington Pub. Co. (Huntington Herald-Dispatch and Advertiser), 89%;
Mrs. Eugene Katz (wife of president of The
Katz Agency, N Y., station representative).
11%. Also see "Newspaper Ownership."
Network: NBC-TV (primary).

Rep Katz
Color facilities. network, local film, local
live, local slides
Highest hour rate \$1,000.
Video tape: Ampex (2).
Executives William D. Birke, pres; C. Tom
Garten, vp & gen mgr, Leroy E Kilpatrick,
vp & operations mgr; John L. Sinclair, vp &
Charleston mgr; Richard Dreyfuss, prog dir,
Jack M Williams, prom-merch dir; Nick Basso,
news dir; John Clay, chief engr.

Washington atty Cohn & Marks.
Radio affiliate: WSAZ

LOGAN, Logan County (ch. 23—)

LOGAN, Logan County (ch. 23-)

MARTINSBURG, Berkeley County (ch. 58-)

MORGANTOWN, Monongalia County (ch. *24) OAK HILL, Fayette County (Beckley allocation)

WOAY-TV (Dec. 14, 1954) ch. 4; power— 100 kw visual, 69.2 kw aural; antenna height— 740 feet above average terrain, 688 feet above

PAGE A-102 • 1960 BROADCASTING YEARBOOK

ground

Address P. O. Box 251. Phone: Hobart 9-3361. TWX 78
Licensee: Robert R. Thomas Jr (original owner).
Ownership. Robert R Thomas Jr., 100%
Network. ABC-TV (secondary), CBS-TV

Network. ABC-TV (secondary), CBS-TV (primary).
Rep' Pearson.
Highest hour rate \$200
Executives: Robert R. Thomas Jr., owner & gen mgr, Robert R. Brown, station mgr & coml mgr, Andy Nechesnoff, prog mgr; Robert R Brown, film buyer; Neil Swann, news dir; Thomas Phillips, chief engr.
Washington atty: Maurice Barnes.
Radio affiliate: WOAY-AM-FM.

PARKERSBURG, Wood County (ch. 15-)

WTAP-TV (Oct 8, 1953) ch 15, power—195 kw visual, 10.5 kw aural; antenna height—570 feet above average terrain, 450 feet above ground.

Address: 123 W Seventh St. Phone: Hudson 5-4588. TWX PA 78
Licensee: Zanesville Pub. Co. (acquired station March 1, 1955)
Ownership. See Zanesville Pub. Co. Stations in "Group Ownership" Also see "Newspaper Ownership"
Network: CBS-TV (secondary), NBC-TV (primary).

Network: CBS-TV (secondary), (primary).
Rep: Pearson.
Color facilities: network.
Highest hour rate: \$150.
Executives: Clay Littick, pres; Allan Land, managing dir; Milton Komito, station mgr; Ronald Maines, prog dir; William Viands, sales mgr; Glenn Wilson, news dir; William Hunt, chief engr.
Washington atty: Robert Jones.
Radio affiliate: WTAP.
WTAP-TV Translator — W70AD Marietta,

WTAP-TV Translator — W70AD Marietta, Ohio, Zanesville Publishing Co, Lind Arcade Bldg., Zanesville, Ohio.

WELCH, McDowell County (ch. 25)

WESTON, Lewis County (ch. 5, 32) WJPB-TV (see Fairmont).

WHEELING, Ohio County (ch. *57+)

WHEELING-STEUBENVILLE, Ohio (ch. 7, 9+,

WSTV-TV (See Steubenville, Ohio).

WTR-TV (Oct. 23, 1953) ch 7; power—309 w visual; antenna height—590 feet above verage terrain, 358 feet above ground Address: Ogden Bldg. Phone Cedar 2-7777. WX WG 77 Licensee WTRF-TV Inc. (acquired station eb. 1. 1959).

TWX WG 77
Licensee: WTRF-TV Inc. (acquired station Feb. 1, 1959).
Ownership: Robert W. Ferguson, 10%, and the following, each owning 225% Albert V., Robert C, Raymond E and Gordon C. Dix. Wooster Republic Printing Co (Wooster [Ohio] Record) owns 30% of preferred stock of WTRF-TV Inc The Dix's also own 20% each of WWST-AM-FM Wooster, Ohio, which in turn owns 100% of WRAD Radford, Va. Also see "Newspaper Ownership"
Network: ABC-TV (secondary), NBC-TV (primary)

Network: ABC-TV (secondary), NBC-TV (primary)
Rep Hollingbery
Color facilities network
Highest hour rate: \$700.
Video tape: RCA
Executives: Robert W. Ferguson, exec vp & gen mgr; H. Needham Smith, sales mgr; Garry
Vorhees, prog mgr; Wm. Ney, film mgr & buyer, James Knight, prom mgr; George Diab, news dir, Howard Daubenmeyer, chief engr.
Washington atty: Dow, Lohnes & Albertson.

WILLIAMSON, Logan County (ch. 17)

WISCONSIN

*Non-commercial educational.

ADAMS, Adams County (ch. *58+)

APPLETON, Outagamie County (ch. 42+)

ASHLAND, Ashland County (ch. 15+)

BEAVER DAM, Dodge County (ch. 51-)

BELOIT, Rock County (ch. 57)

CHILTON, Calumet County (ch. *31+)

EAU CLAIRE, Eau Claire County (ch. 13, *19+, 25+)

WEAU-TV (Dec. 17, 1954) ch 13; power—310kw visual, antenna height—900 feet above average terrain, 958 feet above ground.
Address 2415 S Hastings Way. Phone: Temple 2-3474. TWX EU 8811
Licensee Cential Broadcasting Co.
Ownership. See Morgan Murphy Stations in "Group Ownership." Also see "Newspaper Ownership."
Network ABC, CBS, NBC.
Rep Hollingbery.
Executives W. C. Bridges, pres; Leo Howard, gen mgr.

Radio affiliates WEAU-AM-FM FOND du LAC, Fond du Lac County (ch. 54+) GREEN BAY, Brown County (ch. 2+, 5+, 11+,

WBAY-TV (March 17, 1953) ch. 2; power— 100 kw visual, 50 kw aural; antenna height— 810 feet above average terrain, 750 feet above

Address: 115 S. Jefferson. Phone: Hemlock 2-3331. TWX GB-8366.
Licensee: Norbertine Fathers (original own-

Ownership: Religious order which runs St. Norberts College. Network: CBS-TV (primary). Rep: Katz.

Rep: Katz.
Color facilities: network.
Highest hour rate: \$700
Executives. Haydn R. Evans, gen mgr; Earl
H. Huth, natl sales mgr; Greg McElrone, prog
dir; Don Bergner, film buyer; Bob Parker,
prom mgr; Don Love, news dir; W. E Stangel,
chief engr.
Washington atty: Hogan & Hartson
Radio affiliate: WBAY-AM-FM.

WBAY-TV Translator—K73AD Rhinelander,
Wis., J R. Karban, Box 176.

WFRV (May 21, 1955) ch. 5; power—93.3 kw
visual, 56.2 kw aural; antenna height—1,165
feet above average terrain, 999 feet above
ground.

feet above average terrain, 333 feet according ground.
Address. Mason & Roosevelt Sts. Phone:
Hemlock 7-5411. TWX GB 8343.
Licensee: Valley Telecasting Co. (original

Licensee: Valley Telecasting Co. (original owner)
Ownership: See Valley Telecasting Stations in "Group Ownership."
Network: NBC-TV (primary).
Rep: Headley-Reed
Color facilities: network.
Highest hour rate. \$650.
Executives: Clayton Ewing, pres; Jack
Gennaro, gen mgr; W. C. Porsow, natl sales
dir; Elden Anspach, prog dir; J. W. Vickery, prom mgr; Michael Griffin, news dir; Harry
Hill, chief engr.
Washington atty: McKenna & Wilkinson.

WFRY Translator—K71 Rhinelander. Wis.

WFRV Translator-K71 Rhinelander, Wis., J. R. Karban.

WFRV Translator—K71 Rhinelander, Wis., J. R. Karban.

WLUK-TV (Sept. 10, 1954) ch. 11; power—316 kw visual, 158 kw aural; antenna height—980 feet above average terrain, 962 feet above ground.

Address: P. O. Box 549, Green Bay, Wis. Phone: Hemlock 2-6468. TWX GB 8342 U. Licensee: M & M Broadcasting Co. (acquired station 1958).

Ownership: Evening Telegraph Co. (Morgan Murphy), 55%; Norman M Postles, 10%; Walter C Bridges, 10%; Joseph D. Mackin, 10%; Charles and Antoinette Goldberg, 75% and John Stang, 7.5%. For other Murphy interests see Morgan Murphy Stations in "Group Ownership." Also see "Newspaper Ownership." Network. ABC-TV (primary). Rep. Hollingbery.

Color facilities: network. Highest hour rate: \$500.

Executives: Joseph D. Mackin, gen mgr; Jim Tomlin, coml mgr; Tom Ferega, prog dir; Pat Kehoe, film buyer; Chuck Lanphier, prom mgr; Robert Brice, news dir; Al Alexander, chief engr.

Washington atty Scharfeld & Baron.

Radio affiliate WMAM Marinette.

WIJK-TV Translator—W80AC Rhinelander, Wis. J. R. Karban, Box 176

WLUK-TY Translator—W80AC Rhinelander, Wis, J. R. Karban, Box 176

JAMESVILLE, Rock County (ch. 63+)

KENOSHA, Kenosha County (ch. 61-)

A CROSSE, La Crosse County (ch. 8+, *32+,

WKBT (Aug 1, 1954) ch. 8; power—251 kw visual, 125 kw aural, antenna height—810 feet above average terrain, 578 feet above ground. Address: 141 S. 6th St. Phone: 2-4678. TWX LC 8718

Licensee: WKBH Television Inc (original

owner).
Ownership: LaCrosse Tribune Co (Lee Newspapers), 275%; Howard Dahl 21%; Kenneth Dahl 96%; Maril & Co., 92%; W. T. Burgess, 10% and others. Interlocking ownership with WKBH LaCrosse. For other Lee interests see Lee Stations in "Group Ownership." Also see "Newspaper Ownership" Network. ABC-TV (secondary), CBS-TV (primary), NBC-TV (secondary).

Rep: H-R Television.
Highest hour rate. \$400.
Executives: Howard Dahl, pres; Robert Z. Morrison, coml mgr; Raymond O. Skaran, prog dir & film buyer, Lenord Andersen, prom mgr; Jerry Norbury, news dir; Al Leeman, chief engr.

engr.
Washington atty: Dow, Lohnes & Albertson.
Radio affiliate. WKBH.

MADISON, Dane County (ch. 3, *21--, 27--, 33+)

*WHA-TV (May 3, 1954) ch *21; power— 10.7kw visual, 5.75kw aural; antenna height— 230 feet above average terrain, 273 feet above

230 feet above average comming round.

Address Radio Hall, U. of Wisconsin, zone 6.
Phone Alpine 5-2988.

Licensee. U. of Wisconsin (original owner).

Video tape: Ampex.

WISC-TV (June 24, 1956) ch. 3; power—56.2 kw visual, 28.8 kw aural, antenna height—1,190 feet above average terrain, 1,107 feet above ground.
Address: 4801 W. Beltline Highway, zone 5. Phone: Cedar 3-9791. TWX MN 8512.



WISC-TV in Madison has the tallest tower in
Wisconsin . . . to bring your sales messages into the
homes of viewers in thirty-two counties of

Wisconsin, Illinois and Iowa.

Check WISC-TV coverage facts . . .

MADISON WISCONSIN

White Barries with the property of the property of

ROCKFORD

WISC-TY

... offers more for your money

TV Homes in Area 408,540
Total Household 460,000
Total Population 1,565,100
Total Retail Sales 1,864,047,000
County Coverage 32 (Wisc., III., Iowa)
Maximum POWER at "Tower Height"
Maximum TOWER 1200 Ft. A.A.T.
Antenna Height 2,226 Ft. A.S.L.





TV Stations CONTINUED

WISCONSIN CONTINUED

Licensee Television Wisconsin Inc. (original

wner). Ownership: See Morgan Murphy Stations in Group Ownership." Also see "Newspaper wneiship" Ownership. See "Mouse of "Newspaper "Group Ownership." Also see "Newspaper Ownership."
Network. CBS-TV (primary).
Rep Peters, Griffin, Woodward.
Color facilities: network, local film, local

Highest hour rate: \$750.
Video tape: Ampex.
Executives: Ralph Immell, pres; Ralph O'Connor, gen mgr, Richard Nickeson, coml mgr; Daniel Imhoff, prog dir & film buyer; Jerry Deane, news dir; Walter Hariu, chief engr Washington atty Scharfeld & Baron.

WISC-TV Translator—K74 Dubuque, Iowa, Dubuque Area Translator.

WKOW-TV (July 1953) ch 27; power—162 kw visual, 87 kw aural; antenna height—690 feet above average terrain, 596 feet above ground.

Address. 215 W Washington Ave, zone 3.

ground.
Address. 215 W Washington Ave, zone 3.
Phone: Alpine 7-2261. TWX MN 8537.
Licensee Mid-Continent Broadcasting Co. of
Wisconsin Inc. (acquired station July 1960).
Ownership. See BFR Stations in "Group
Ownership"
Network ABC-TV (primary).
Rep. Headley-Reed.
Color facilities: network
Highest hour rate \$300
Washington atty. Dow, Lohnes & Albertson.
Radio affiliate: WKOW.

wmtv (July 1953) ch. 33; power—158 kw visual; antenna height—690 feet above average terrain, 594 feet above ground.
Address: P. O. Box 168. Phone: Cedar 3-5381. TWX MN 8539
Licensee: Forward Television Inc. (acquired station May 18, 1958).
Ownership: See Forward Group in "Group Ownership." Also see "Newspaper Ownership." Network: NBC-TV (primary).
Rep: Branham.
Color facilities: network.
Highest hour rate: \$325.
Executives Herbert R. Ohrt, pres; Walter J Rothschild, vp & natl sales mgr; Merritt Milligan, gen mgr; Donald Harrer, asst mgr; Jack Crowley, prod dir; Wanda Montz, prom mgr; Tom Kammer and Don Schmidt, news dirs; Stanley Sadler, chief engr.
Washington atty: Pierson, Ball & Dowd.

MANITOWOC, Manitowoc County (ch. 65)

MARINETTE, Marinette County (ch. 32-, *38+)

MILWAUKEE, Milwaukee County (ch. 4-, 6, *10+, 12, 18+, 24+, 30)

WCAN-TV (not on air, suspended operation but still holds construction permit) ch 24; power—251kw visual, 123kw aural, antenna height—520 feet above average terrain, 681 feet above ground Address c/o Philip M Baker, Pennsylvania Bldg., Washington 4, D. C Licensee. Lou Poller (original owner).

WFOX-TV (not on air, granted May 4, 1955, target date unknown) ch 31, power—21 4kw visual; antenna height—350 feet above average terrain, 434 feet above ground Permittee: Business Management Inc. Ownership: Joseph A. Clark, 100% Washington atty: McKenna & Wilkinson.

WISN-TV (Oct. 27, 1954) ch 12; power— 16 kw visual, 158 kw aural; antenna height— .000 feet above average terrain, 1,105 feet

316 kw visual, 158 kw aural; antenna neight—
1,000 feet above average terrain, 1,105 feet above ground.
Address: 759 N. 19th St. Phone: Division 2-3000. TWX 489.
Licensee Hearst Corp. (acquired station March 8, 1955)
Ownership: See Hearst Stations in "Group Ownership." Also see "Newspaper Ownership." Network: ABC-TV (primary).
Rep: Petry.
Color facilities: local film, local slides.
Highest hour rate: \$1,400.
Video tape: RCA (2).
Executives: William C. Goodnow, vp & gen mgr; Baylen H. Smith, prog dir & film buyer; Arthur H. Barnes, prom-publicity dir; Douglas D. Davenport, news dir; Richard D. Foerster, gen sales mgr; Lionel Wittenberg, chief engr.
Washington atty: Dempsey & Koplowitz.
Radio affiliate: WISN.

WITI (May 21, 1956) ch. 6; power—100 kw visual, 64 kw aural; antenna height—980 feet above average terrain, 1,046 feet above ground, Address: 5445 N. 27th St., zone 9. Phone: Uptown 3-1919, TWX MI 227.
Licensee Independent Television Inc. (acquired station Dec. 22, 1958).

PAGE A-104 • 1960 BROADCASTING YEARBOOK

Ownership: See Storer Broadcasting Co. Stations in "Group Ownership." Also see "Newspaper Ownership."

Network: CBS-TV (primary).
Rep: Blair Tv Assoc.
Color facilities network.
Highest hour rate: \$1,400.
Video tape' Ampex.
Executives: Joe Evans, gen mgr; 'Buzz' Hassett, gen sales mgr; Glenn Boundy Jr., operations mgr; Charles R Olson, prom mgr; Carl Zimmermann, news dir; Bob Truscott, chief engr.

engr. Washington atty. Roberts & McInnis.

**WMVS-TV (Oct. 28, 1957) ch. 10; power—
129 kw visual, 657 kw aural, antenna height—
740 feet above average terrain, 1,046 feet above ground. (CP for 316 kw visual, 159 kw aural, 750 feet above average terrain)
Address: 1015 N Sixth St., zone 3 Phone Broadway 1-1550, Ext 310
Licensee. Milwaukee Board of Vocational & Adult Education (original owner)
Video tape Ampex
Executives Paul K Taff, mgi & prog mgr, James C. Wulliman, operations mgr, chief engr; C. H Logan, prod mgr, John Lemke, film supervisor
Washington atty: Leonard Marks.

supervisor
Washington atty: Leonard Marks.

WTMJ-TV (Dec. 3, 1947) ch 4, power—100 kw visual, 50 kw aural; antenna height—900 feet above average terrain, 1,032 feet above

Address: 333 W. State St., zone 1. Phone Broadway 1-6000 TWX MI 297
Licensee Journal Co. (original owner).

Licensee Journal Co. (original owner).

Ownership The Journal Co. (Milwaukee Journal), 100% See "Newspaper Ownership" Network. NBC-TV (primary).

Rep Harrington, Righter & Parsons.
Color facilities. network, local film, local live, local slides

Highest hour rate. \$1,500.
Video tape: RCA.
Executives: George Comte, vp & gen mgr;
Robert J. Heiss, station mgr, Lewis W Herzog, administrative asst; William Tulloch, local sales mgr, William T. Klumb, natl sales mgr; Sprague B. Vonier, prog mgr, James Fitzgerald, film supervisor, R. Bruce Wallace, public service & prom mgr, Jack Krueger, news editor; Phillip B Laeser, mgr am & tvengineering, Edwin Cordes, chief engr, tv facilitics.

Washington atty Hogan & Hartson Radio affiliate. WTMJ-AM-FM.

WXIX (returned to air July 20, 1959, after going dark April 1, 1959) ch. 18; power—263 kw visual; antenna height—530 feet above average terrain, 663 feet above ground.

Address: 509 W. Wisconsin Ave., zone 3. Phone Broadway 2-1862.

Licensee WXIX Inc
Ownership Gene Posner, 100% (acquired station May 1959).

Rep: Young
Highest hour rate \$425.

Executives. Gene Posner, pres & gen mgr; Lawrence Turet, exec vp & sta mgr, Lew Breyer, vp in charge of sales; Alan Winstrom, prod mgr, Bruce Kanitz, news dir; Gino Monaco, chief engr.

OSHKOSH, Winnebago County (ch. 48-)



PARK FALLS, Price County (ch. *18)

PORTAGE, Columbia County (ch. 17-)

PRAIRIE du CHIEN, Crawford County (ch. 34)

RACINE, Racine County (ch. 49-, 55)

RHINELANDER, Oneida County (ch. 22)

RICE LAKE, Barron County (ch. 21+)

RICHLAND CENTER, Richland County (ch. 15,

SHEBOYGAN, Sheboygan County (ch. 59-)

SHELL LAKE, Washburn County (ch. *30—)

SPARTA, Monroe County (ch. 50-)

STEVENS JOINT, Portage County (ch. 20+, 26-)

STURGEON BAY, Door County (ch. 44---)

SUPERIOR, Douglas County (also see DULUTH, Minn.)

wdsm-TV (March 1954) ch. 6; power—100 kw visual, 50 kw aural, antenna height—1,010 feet above average terrain, 8045 feet above ground
Address: 230 E. Superior St. Duluth 2. Minn. Phone: Randolph 7-8484. TWX DU 7071.
Licensee Northwest Publications Inc (original owner)
Ownership. See "Newspaper Ownership" and

inal owner)
Ownership See "Newspaper Ownership" and
see Ridder Publications Stations in "Group
Ownership"
Network ABC-TV (secondary), NBC-TV

Network ABC-TV (secondary), NBC-TV (primary)
Rep Peters, Griffin, Woodward
Color facilities network
Highest hour rate. \$550.
Executives. Robert J. Rich, gen mgr; Tom
Gavin, station mgr; R. W "Rick" Pearson,
coml mgr; Edwin M. Conrad, prog dir & film
buyer, Martin Olson, prom mgr; Glenn Maxham, news dir; George Carlson, engr dir.
Washington atty: Fly, Shuebruk, Blume &
Gaguine.

Gaguine. Radio affiliate: WDSM.

WDSM-TV Translators: K75AM Bemidji, Minn., K82AF Cass Lake, Minn., and K74AR Deep River, Minn., all Headwaters Tv Translator Corp., P. O. Box 83, Bemidji; K82AJ International Falls, Minn., K75AQ Kabetogama, Minn, K82AI Orr, Minn, and K74AS Virginia, Minn., all Minneonto Tv Inc., c/e John Furuseth, Chamber of Commerce Bldg, International Falls. K76BC Walker, Minn, Leech Lake Tv Corp.

WAUSAU, Marathon County (ch. 7-, 9, 16+, *46-)

WSAU-TV (Oct. 24, 1954) ch. 7; power—316 kw visual, 177 kw aural, antenna height—1,210 feet above average terrain, 647 3 feet above ground.
Address: Box 29. Phone: Viking 2-1021.
TWX WS 8869.
Licensee: Wisconsin Valley Television Corp.

Licensee: Wisconsin Valley Television Corp. (original owner).

Ownership Wausau Record Herald, 25%; Charles Lemke, 2659%; Wisconsin Rapids Tribune (WFHR), 12.66%; Marshfield News-Herald, 12.66%; Antigo Journal (WATK), 832%; Rhinelander News, 8.42%; and Merill Herald, 8.42%, all Wisconsin. Also see "Newspaper Ownership"
Network. ABC-TV (secondary), CBS-TV (primary), NBC-TV (secondary)
Rep: Meeker; Harry Hyett (Minneapolis). Color facilities network.
Highest hour rate: \$385.
Executives: George T. Frechette, pres; Richard D. Dudley, gen mgr & coml mgr, Bart F. Kellnhauser, prog dir & film buyer; Thomas E. Bolger, prom mgr; George E. Edges, news dir. Roland R. Richardt, chief engr.
Washington atty McKenna & Wilkinson. Radio affiliate: WSAU & WLIN (FM).

WSAU-TV Translator: K76 Rhinelander, W1s., J. R. Karban.

WISCONSIN RAPIDS, Wood County (ch. 14-)

WYOMING

*Non-commercial educational.

BUFFALO, Johnson County (ch. 29)

CASPER, Natrona County (ch. 2+, 6+)

KTWO-TV (March 1, 1957) ch. 2; power—28.5 kw visual; antenna height—1,440 feet above average terrain, 88 feet above ground, (CP for power—70.8 kw visual).
Address: P. O. Box 799. Phone: 7-3711. TWX CP 486.

Address. P. O. Box 135. Phone. 1-311. Twick CP 486.
Licensee: Rocky Mountain Tele Stations (original owner).
Ownership. See Rocky Mountain Tele Stations in "Group Ownership."
Network: ABC-TV (secondary), CBS-TV (secondary), NBC-TV (primary).
Rep: Meeker.
Color facilities: network.
Highest hour rate: \$150.
Executives: Burt I. Harris, pres. Lawrence Berger, exec vp & gen mgr; Paul Wickre, prog dir; Jack Fairweather, news dir; Marion Cunningham, chief engr.
Washington atty: Sher, Oppenheimer & Harris.

Harris. Radio affiliate: KTWO.

CHEYENNE, Laramie County (ch. 5+)

KFBC-TV (March 22, 1954) ch. 5; power— 100 kw visual, 50 kw aural; antenna height— 620 feet above average terrain, 483 feet above

Address: 2923 E. Lincoln Way. Phone: 4-4461.

Licensee: Frontier Broadcasting Co. (origi-

Licensee: Frontier Broadcasting Co. (original owner).

Ownership: See Frontier Stations in "Group Ownership" Also see "Newspaper Ownership"). Network: ABC-TV (secondary). CBS-TV (primary), NBC-TV (secondary).

Rep: Hollingbery.

Color facilities. network.

Highest hour rate: \$225.

Executives: Robert S. McCraken, pres & film buyer; William C. Grove, exec vp, chief engr & gen mgr; J. D. Reeves Jr., coml mgr; William D. McCraken, prom mgr & prog dir; Bill Osborne, news dir.

Washington atty: Koteen & Burt.

Radio affiliate: KFBC.

KFBC-TV Translators: K73AF Rawlins, Wyo, Rawlins Broadcasting Co., c/o William Grove, KFBC-TV Cheyenne; K70AK Saratoga, Wyo, Saratoga Tv Co., c/o John Glode, Saratoga.

CODY, Park County (ch. 24-)

DOUGLAS, Converse County (ch. 14)

EVANSTON, Uinta County (ch. 14-)

GILLETTE, Campbell County (ch. 40)

GREEN RIVER, Sweetwater County (ch. 16)

GREYBULL, Big Horn County (ch. 40)

LANDER, Fremont County (ch. 7, 17-) KWRB-TV (See Riverton, Wyo)

LARAMIE, Albany County (ch. *8+, 18+)

LOVELL, Big Horn County (ch. 36+)

LUSK, Niobrara County (ch. 19-)

NEWCASTLE, Weston County (ch. 28+)

POWELL, Park County (ch. 30+)

RAWLINS, Carbon County (ch. 11-)

RIVERTON, Fremont County (ch. 10+)

EWRB-TV (Dec. 22, 1957) ch. 10; power—58 9 kw visual, 32 kw aural; antenna height—1630 feet above average terrain, 79 feet above ground.

Address: 500 Broadway, Thermopolis. Phone. Union 4-2351

Licensee: Chief Washakie Tv. (original owner).

Ownership: See Ernst Stations in "Group Ownership."

Ownership. See Elliston Ownership."
Network. CBS-TV (primary), ABC-TV (secondary), NBC-TV (secondary).
Highest hour rate: \$150.
Radio affiliate KRTR.

ROCK SPRINGS, Sweetwater County (ch. 13)

SHERIDAN, Sheridan County (Ch. 9-, 12+)

Network: ABC-TV (primary), NBC-TV (primary).
Rep: Meeker; John McGuire (Denver).
Highest hour rate \$150.
Executives: Burt I Harris, pres; Lawrence S. Berger.
Washington atty. Sher, Oppenheimer &

Harris.

THERMOPOLIS, Hot Springs County (ch. 15) KWRB-TV (See Riverton, Wyo.)

TORRINGTON, Goshen County (ch. 27)

WHEATLAND, Platte County (ch. 24+)

WORLAND, Washakie County (ch. 34) KWRB-TV (See Riverton).

GUAM

AGANA (ch. 8, 10)

KUAM-TV (Aug. 5, 1960) ch. 8; power—0.436 kw visual, 0.217 kw aural; antenna height—70 feet above average terrain, 302 feet above

feet above average terrain, 302 feet above ground.

Address: P. O. Box 368. Phone: 7961.
Licensee: Radio Guam (original owner).
Ownership: Harry M. Engel Jr., 455%, Phil
Berg. 455%; William B Duce, 4%; John P.
Hearne, 5%. Mr. Hearne also owns 33% of KAFY Bakersfield, 22.2% of KFXM San Bernardino, and 20.9% of KVEN Ventura, all California

ardino, and 20.9% of KVEN Ventura, all California.

Network: NBC-TV (primary), CBS-TV (secondary)

Rep. Intercontinental Services Ltd.

Highest hour rate. \$120.

Executives: Harry M. Engel, pres & gen mgr;

Lee K. Radner, resident mgr; R. Gil Bahr, prog dir; Bill Gibson, news dir; Emilio R. Sibayan, chief engr

Washington atty: Krieger & Jorgensen, Radio affiliate: KUAM.

PUERTO RICO

ARECIBO, Arecibo County-AGUADILLA, Aguadilla County (ch. 12+)

WOLE-TV (Aquadila) (1960) ch. 12; power—
17.88 kw visual; antenna height—992 feet above average terrain, 63 feet above ground.
Permittee Western Broadcasting Corp

CAGUAS, Guayama County (ch. 11-)

wkBM.TV (May 23, 1960) ch 11, power—27 kw visual; antenna height—1,180 feet above average terrain, 237 feet above ground.
Address: P. O. Box 4189, San Juan. Phone: 3-0580.

3-0580.

Permittee. American Colonial Broadcasting Corp. (original owner).

Ownership: See American Colonial Broadcasting Stations in "Group Ownership."

Video tape Ampex (2).

Executives: Ralph Perez Perry, owner & gen mgr; Felix Munoz, coml mgr, Eliut Gonzales, prog dir; Nilsa Gonzales, film buyer, Efrain Rivera, chief engr
Radio affiliate WKVM

FAJARDO, Humacao County (ch. 13+)

WSTE (not on air, granted July 16, 1958; target date not announced) ch 13.
Address 566 Ponce de Leon Ave.
Permittee Continental Broadcasting Corp.
(acquired CP March 26, 1959).
Ownership. Grantee operates WHOA San
Juan and is owned by Carmena Mendez, 100%.

MAYAGUEZ, Mayaguez County (ch. 3+, 5-)

*WIPM-TV (granted Feb. 3, 1959; target date unknown) ch. 3; power—29 5kw visual; antenna height—690 feet above ground.

Permittee: Dept. of Education of Puerto

HAMILTON-LANDIS & ASSOCIATES, Inc. NATIONWIDE MEDIA BROKERS WASHINGTON, D. C., CHICAGO, DALLAS, SAN FRANCISCO SELL MORE RADIO & TELEVISION STATIONS IN THE EAST—NEAREST OFFICE IS— 1737 DESALES ST., N.W., WASHINGTON EXECUTIVE 3-3456

WORA-TV (Oct. 1, 1955) ch. 5; power—100 kw visual, 50 kw aural; antenna height—1,994 feet above average terrain, 142.9 feet above

Address. P. O. Box 43. Phone: 1150. Licensce Supreme Broadcasting Co. (original

Licensce Supreme Broadcasting Co. (original owner).

Ownership Radio Americas Inc., 69.17%; Supreme Broadcasting Co. of Louisiana (WJMR-AM-TV New Orleans), 28.34% Radio Americas is owned by Alfredo R. deArellano Jr

Network ABC-TV (primary), NBC-TV (primary Rep: Inter American Publications, (New York)
Highest hour rate: \$200. Executives: Alfredo R. De Arellano Jr., pres; Reinaldo M. Dupont, asst mgr, comi mgr, film buyer & news dir; Mario Rivera Negron, prog dir; Rafael Lopez, prom mgr; John Prather, chief engr. chief engr.
Washington atty. Dempsey & Koplovitz.
Radio affiliate: WORA-AM-FM.

PONCE, Ponce County (ch. 7+, 9-)

WRIK-TV (Feb. 1, 1958) ch. 7; power—1.41 kw visual; antenna height—110 feet below average terrain, 71 feet above ground (CP for power—63.1 kw visual)

Address: Ponce Intercontinental Hotel. Phone: 2-0280.
Licensee: Ponce Television Corp. (original owner).

Ownership: George Mayoral, 25%, William Cortada, Luis A. Ferre, 20%; Alfredo Carlos deArellano, 25%; Oscar Girod 5%. Mr Mayoral is vp-gen mgr of WJMR-AM-TV New Orleans, La WJMR owns 28% of WORA-TV Mayaguez, PR

Network: ABC-TV (secondary), CBS-TV (sec-

Network: ABC-Tv (secondary),
ondary).
Rep: Inter-American Publications.
Highest hour rate \$173.
Executives: George A. Mayoral, pres; Wm.
Cortada, gen mgr & coml mgr; A. Sepulveda
Jr., prog dir; Angle Melendez, film buyer; John
Prather, chief engr.
Washington atty Loucks, Zias & Jansky.
Radio affiliate: WPRP.

WSUR-TV (February 1958) ch 9; power—
2.73 kw visual; antenna height—2,590 feet above average terrain, 237 feet above ground.
Address: P. O. Box 471, Ponce.
Licensee: American Colonial Broadcasting Corp. (original owner).
Ownership: See American Colonial Stations in "Group Ownership."
Rep: Pan American.
Executives: Ralph Perez Perry, pres; Mariano Angelet Esqudero, gen mgr; Jose Rivas, technical dir & coml mgr; Felipe Rodriguez, program dir; Gladys Boscio, asst mgr: Rafael Cortez, chief engr.
Washington atty: Frank Stollenwerck.
Radio affiliate: WKVM.

SAN JUAN, San Juan County (Ch. 2+, 4-, *6+)

WAPA-TV (May 1, 1954) ch. 4; power— 56.2kw visual, 33.9kw aural; antenna height— 220 feet above average terrain, 260 feet above ground.

Address: P. O. Box 2050.
Licensee: Ponce de Leon Broadcasting Co. of Puerto Rico (acquired station May 1957).
Ownership: Winston-Salem Broadcasting Co., 80%; Goar, Abel and Luis Augusto Mestre, 20%. See Winston-Salem Broadcasting Co. in "Group Ownership." The Mestres own Cuban broadcast properties.
Network: NBC-TV, ABC-TV.
Highest hour rate \$325
Rep: Caribbean Networks Inc.
Executives: John G. Johnson, pres; William M Carpenter, exec vp & gen mgr; Hector Modestti, operations mgr.
Washington atty: Norman E Jorgensen.

*WIPR-TV (Jan. 6, 1959) ch. *6; power—100 kw visual, 50kw aural; antenna height—920 feet above average terrain, 285 feet above ground.

Address: P. O. Box 306. Phone: 6-5701 Licensee: Dept. of Education of the Commonwealth of Puerto Rico (original owner).

Executives: R. Delgado Marquez, gen mgrfilm buyer, L. S. Lavandero, program dir; Julio Rivera, news dir; R. Rodriguez-Santiago, chief engr.

engr.
Washington atty Arnold, Fortas & Porter.

Washington atty: Arnold, Fortas & Porter.

WKAQ-TV (March 28, 1954) ch. 2, power—
100 kw visual, 50 kw aural; antenna height—
1,270 feet above average terrain, 284 feet above
ground. Address: P. O. Box 5096, Puerta de
Tierra Station. Phone: 3-3800,
Licensee. El Mundo Inc. (original owner).
Ownership. Estate of Angel Ramos (publisher of El Mundo), 99.9%. Also see "Newspaper
Ownership."
Network: CBS-TV (primary).
Rep: Inter-American Publications
Highest hour rate: \$375.
Video tape Ampex.
Executives: Angel Ramos, pres; V. Lamas
Jr., gen mgr; Roberto Lands, coml mgr; Jose
Luis Torregrosa, prog dir; Pete Mattina, prom
mgr, Evelio Otero, news dir; Robert Beurket,
chief engr.
Washington atty: Dempsey & Koplovitz

Washington atty: Dempsey & Koplovitz Radio affiliate: WKAQ-AM-FM.

WKBM-TV (See Caguas, P. R.)

VIRGIN ISLANDS

CHARLOTTE AMALIE, St. Thomas County (ch.

10—)

WBNB (not on air; target date unknown)
ch, 10. Island Teleradio Service Inc.

CHRISTIANSTED, St. Croix County (ch. 8+)

1960 BROADCASTING YEARBOOK • PAGE A-105